

AROGYA SWARAJ

People's Health in

Households with mobile phone: 76

People's Hand

Village Name: Khutgaon (1) Total Families: 119

• Census 2024

Village Population			Under F	ive Child	
Total	Male	Female	Sex-ratio	Total	Sex-ratio
462	235	227	966	21	1100

Age group	0 to 5	5 to 14	15 to 45	45 to 60	Above 60
No. of individuals	21	58	223	82	78

•	Population	above	14(%):	383(82.90)	Married	(%)	266(69	.45)
		Unmai	ried(%)	89(23.24)				

- Family Planning Operations 96 (32.65%) ٠
- Literacy rate (%): 78.91 Literacy in Male (%): 88.89 Literacy in Females (%): 68.52
- In Village 84(70.59%) family's main occupation is farming and 36(30.25%) families having no land or zero agricultural land.

Religion	Hindu	Muslim	Baudh	Other
Families	119	0	0	0
%	100.00	0.00	0.00	0.00

Total families own toilet: 79(66.39%)

Families who use toilet: 74(62.18%)

• 109(91.60%) households have electricity.

• Drinking		Well	Handpump	Тар	Reservoir/other
Water Source:	Households (multiple correct)	99	19	1	0
	%	83.19	15.97	0.84	0.00

Education	Male	Female
1 to 4	41	21
5 to 7	31	24
8 to 10	51	46
11 to 12	45	38
Above 12	32	19
Illiterate	25	68
Total	225	216

<u>Caste</u>						
ST-NT:	85 (71.43%)					
SC:	1 (0.84%)					
OBC:	33 (27.73%)					
Other:	0 (0.00%)					

45 to 60	Above 60
82	78

- Families who use mosquito net (%): 107(89.92).
- Total mosquito nets in the village: 240
- In village total 359 Khat/Baaj are available and per family average is 3.
- Households who own Gotha/Cattle shed

Total	Inside	Outside
63	32	31

Ration Card	holders
Yellow 65	
Orange 47	
White 0	

89(74.79%) families have Ayushyaman Bharat and

0(0.00%) families have Mahatma Phule scheme card.

• Cooking Fuel

	-	
(multiple	correct)	

Fuel type	Challah/Coal	LPG/Electric
Families	117	89
%	98.32	74.79

Livestock

There are total of 231 livestock in Village. (Cow, Buffalo, Chicken, dog, etc)

In Village 15 (12.61%) families don't have single livestock.

Number of families who	As per wealth index in village there are	
own following assets	7 (5.88%) (Low/Poorest)	
Two-wheeler 48	21 (17.65%) (Second/Poor)	
Television 60	21 (17.65%) (Middle/Medium)	
Mobile 93	30 (25.21%) (Fourth/Richer)	
Fridge 15	40 (33.61%) (Highest/Richest)	
	Families.	



AROGYA SWARAJ

People's Health in

Households with mobile phone: 155

People's Hand

Village Name: Mendhatola (2) Total Families: 174

• Census 2024

	Village	e Populatio	n	Under F	ive Child
Total	Male	Female	Sex-ratio	Total	Sex-ratio
697	345	352	1020	28	1000

Age group	0 to 5	5 to 14	15 to 45	45 to 60	Above 60
No. of individuals	28	96	337	131	105

	Unmarried(%) 137(23.91)					Educatio	on	
	$1 \ln m = m \ln d(0/1) + 107(00, 01)$							
•	Population	above	14(%):	573(82.21)	Married	(%)	368(64.2	22)

- Family Planning Operations 164 (37.61%)
- Literacy rate (%): 80.69
 Literacy in Male (%): 90.03
 Literacy in Females (%): 71.51
- In Village 118(67.82%) family's main occupation is farming and 55(31.61%) families having no land or zero agricultural land.

Religion	Hindu	Muslim	Baudh	Other
Families	174	0	0	0
%	100.00	0.00	0.00	0.00

Total families own toilet: 133(76.44%)

Families who use toilet: 123(70.69%)

<u>Caste</u>
ST-NT: 72 (41.38%)
SC: 2 (1.15%)
OBC: 98 (56.32%)
Other: 2 (1.15%)

• 174(100.00%) households have electricity.

Water Source:Households (multiple correct)1463100	•	Drinking		Well	Handpump	Тар	Reservoir/other
% 82.01 17.82 0.00 0.00		Water Source:		146	31	0	0
% 83.91 17.82 0.00 0.00			%	83.91	17.82	0.00	0.00

ucation	Male	Female	e
(64.22)			
191		00	

1 to 4	44	33
5 to 7	55	34
8 to 10	86	85
11 to 12	85	58
Above 12	25	30
Illiterate	33	96
Total	331	337
1		

- Families who use mosquito net (%): 145(83.33).
- Total mosquito nets in the village: 269
- In village total 569 Khat/Baaj are available and per family average is 3.
- Households who own Gotha/Cattle shed

Total	Inside	Outside
72	2	70

Ration Card	holders
Yellow 105	
Orange 55	
White 6	

91(52.30%) families have Ayushyaman Bharat and

0(0.00%) families have Mahatma Phule scheme card.

• Cooking Fuel

Fuel type	Challah/Coal	LPG/Electric
Families	97	146
%	55.75	83.91

(multiple correct)

Livestock

There are total of 261 livestock in Village. (Cow, Buffalo, Chicken, dog, etc)

In Village 41 (23.56%) families don't have single livestock.

Number of families who	As per wealth index in village there are
own following assets	2 (1.15%) (Low/Poorest)
Two-wheeler 90	11 (6.32%) (Second/Poor)
Television 119	21 (12.07%) (Middle/Medium)
Mobile 161	40 (22.99%) (Fourth/Richer)
Fridge 26	100 (57.47%) (Highest/Richest)
	Families.



AROGYA SWARAJ

People's Health in

People's Hand

Village Name: Gattepayli (3) Total Families: 80

• Census 2024

Village Population		Under Fi	ive Child		
Total	Male	Female	Sex-ratio	Total	Sex-ratio
444	219	225	1027	32	684

Age group	0 to 5	5 to 14	15 to 45	45 to 60	Above 60
No. of individuals	32	74	222	68	48

•	Population	above	14(%):	339(76.13)	Married	(%)	222(65.68	8)
		Unmar	ried(%)	93(27.51)				

- Family Planning Operations 75 (30.61%) ٠
- Literacy rate (%): 75.67 Literacy in Male (%): 83.50 Literacy in Females (%): 68.25
- In Village 72(90.00%) family's main occupation is farming and 7(8.75%) families having no land or zero agricultural land.

Religion	Hindu	Muslim	Baudh	Other
Families	80	0	0	0
%	100.00	0.00	0.00	0.00

Total families own toilet: 26(32.50%)

Families who use toilet: 17(21.25%)

<u>Caste</u>
ST-NT: 80 (100.00%)
SC: 0 (0.00%)
OBC: 0 (0.00%)
Other: 0 (0.00%)

• 70(87.50%) households have electricity.

Illiterate

Total

•	Drinking		Well	Handpump	Тар	Reservoir/other
Water Source:	Households (multiple correct)	78	3	2	0	
		%	97.50	3.75	2.50	0.00

Households with mobile phone: 73

Education Male Female 1 to 4 44 25 5 to 7 21 20 8 to 10 63 43 11 to 12 38 31 Above 12 14

4

33

200

67

211

- Families who use mosquito net (%): 71(88.75).
- Total mosquito nets in the village: 158
- In village total 290 Khat/Baaj are available and per family average is 4.
- Households who own Gotha/Cattle shed

Total	Inside	Outside
67	0	67

Ration Card	holders
Yellow 53	
Orange 24	
White 0	

55(68.75%) families have Ayushyaman Bharat and

0(0.00%) families have Mahatma Phule scheme card.

• Cooking Fuel

Fuel type	Challah/Coal	LPG/Electric
Families	76	31
%	95.00	38.75

(multiple correct)

Livestock

There are total of 271 livestock in Village. (Cow, Buffalo, Chicken, dog, etc)

In Village 1 (1.25%) families don't have single livestock.

Number of families who	As per wealth index in village there are			
own following assets	13 (16.25%) (Low/Poorest)			
Two-wheeler 27	22 (27.50%) (Second/Poor)			
Television 23	19 (23.75%) (Middle/Medium)			
Mobile 70	17 (21.25%) (Fourth/Richer)			
Fridge 2	9 (11.25%) (Highest/Richest)			
	Families.			



AROGYA SWARAJ

People's Health in

People's Hand

Households with mobile phone: 11

Village Name: Horeksa (4) Total Families: 12

• Census 2024

Village Population		Under F	ive Child		
Total	Male	Female	Sex-ratio	Total	Sex-ratio
53	30	23	767	1	0

Age group	0 to 5	5 to 14	15 to 45	45 to 60	Above 60
No. of individuals	1	18	26	5	3

- Population above 14(%): 34(64.15) Married (%) 22(64.71)
 Unmarried(%) 7(20.59)
- Family Planning Operations 11 (40.74%)
- <u>Literacy rate (%):</u> 80.77
 Literacy in Male (%): 86.21
 Literacy in Females (%): 73.91
- In Village 11(91.67%) family's main occupation is farming and 1(8.33%) families having no land or zero agricultural land.

Religion	Hindu	Muslim	Baudh	Other
Families	12	0	0	0
%	100.00	0.00	0.00	0.00

Total families own toilet: 1(8.33%)

Families who use toilet: 1(8.33%)

Education	Male	Female
1 to 4	4	3
5 to 7	4	8
8 to 10	9	5
11 to 12	6	1
Above 12	1	0
Illiterate	4	6
Total	29	23

Caste
ST-NT: 11 (91.67%)
SC: 0 (0.00%)
OBC: 1 (8.33%)
Other: 0 (0.00%)

• 12(100.00%) households have electricity.

Water Source:Households12000	
(multiple correct)	
% 100.00 0.00 0.00 0.00)

- Families who use mosquito net (%): 12(100.00).
- Total mosquito nets in the village: 38
- In village total 43 Khat/Baaj are available and per family average is 4.
- Households who own Gotha/Cattle shed

Total	Inside	Outside
10	2	8

Ration Card	holders
Yellow 5	
Orange 5	
White 0	

5(41.67%) families have Ayushyaman Bharat and

1(8.33%) families have Mahatma Phule scheme card.

• Cooking Fuel

Fuel type	Challah/Coal	LPG/Electric
Families	12	8
%	100.00	66.67

(multiple correct)

Livestock

There are total of 51 livestock in Village. (Cow, Buffalo, Chicken, dog, etc)

In Village 0 (0.00%) families don't have single livestock.

Number of families who	As per wealth index in village there are
own following assets	2 (16.67%) (Low/Poorest)
Two-wheeler 7	3 (25.00%) (Second/Poor)
Television 6	1 (8.33%) (Middle/Medium)
Mobile 11	1 (8.33%) (Fourth/Richer)
Fridge 2	5 (41.67%) (Highest/Richest)
	Families.



AROGYA SWARAJ

People's Health in

People's Hand

Village Name: Mahawada (5) Total Families: 89

• Census 2024

	Village Population			Under Fi	ive Child
Total	Male	ale Female Sex-ratio		Total	Sex-ratio
445	228	217	952	35	667

Age group	0 to 5	5 to 14	15 to 45	45 to 60	Above 60
No. of individuals	35	66	235	50	59

•	Population	above	14(%):	344(77.30)	Married	(%)	209(60.76)
		Unmar	ried(%)	103(29.94)			

- Family Planning Operations 66 (27.39%)
- <u>Literacy rate (%):</u> 76.10
 Literacy in Male (%): 85.02
 Literacy in Females (%): 67.00
- In Village 89(100.00%) family's main occupation is farming and 1(1.12%) families having no land or zero agricultural land.

Religion	Hindu	Muslim	Baudh	Other
Families	89	0	0	0
%	100.00	0.00	0.00	0.00

Total families own toilet: 63(70.79%)

Families who use toilet: 20(22.47%)

ST-NT:	87 (97.75%)
SC:	0 (0.00%) 0 (0.00%)
OBC:	0 (0.00%)
Other:	2 (2.25%)

• 73(82.02%) households have electricity.

•	Drinking		Well	Handpump	Тар	Reservoir/other
	Water Source:	Households (multiple correct)	77	0	89	0
		%	86.52	0.00	100.00	0.00

Households with mobile phone: 65

Education	Male	Female
1 to 4	41	21
5 to 7	33	29
8 to 10	66	49
11 to 12	29	27
Above 12	7	10
Illiterate	31	67
Total	207	203

Caste

- Families who use mosquito net (%): 89(100.00).
- Total mosquito nets in the village: 274
- In village total 328 Khat/Baaj are available and per family average is 4.
- Households who own Gotha/Cattle shed

Total	Inside	Outside
76	16	60

Ration Card	holders
Yellow 75	
Orange 13	
White 0	

49(55.06%) families have Ayushyaman Bharat and

0(0.00%) families have Mahatma Phule scheme card.

• Cooking Fuel

(multiple correct)

Fuel type Challah/Coal		LPG/Electric
Families	86	51
%	96.63	57.30

Livestock

There are total of 320 livestock in Village. (Cow, Buffalo, Chicken, dog, etc)

In Village 2 (2.25%) families don't have single livestock.

Number of families who	As per wealth index in village there are
own following assets	4 (4.49%) (Low/Poorest)
Two-wheeler 47	16 (17.98%) (Second/Poor)
Television 25	30 (33.71%) (Middle/Medium)
Mobile 81	26 (29.21%) (Fourth/Richer)
Fridge 5	13 (14.61%) (Highest/Richest)
	Families.



AROGYA SWARAJ

People's Health in

People's Hand

Households with mobile phone: 57

Village Name: Girola (6) Total Families: 77

• Census 2024

Village Population				Under F	ive Child
Total	Total Male Female Sex-ratio		Total	Sex-ratio	
301	151	150	993	19	727

Age group	0 to 5	5 to 14	15 to 45	45 to 60	Above 60
No. of individuals	19	43	137	61	41

•	Population	above	14(%):	239(79.40)	Married	(%)	161(67.36)
		Unmar	ried(%)	48(20.08)			

- Family Planning Operations 65 (34.03%)
- <u>Literacy rate (%):</u> 79.00
 Literacy in Male (%): 92.81
 Literacy in Females (%): 65.49
- In Village 62(80.52%) family's main occupation is farming and 12(15.58%) families having no land or zero agricultural land.

Religion	Hindu	Muslim	Baudh	Other
Families	76	0	1	0
%	98.70	0.00	1.30	0.00

Total families own toilet: 72(93.51%)

Families who use toilet: 65(84.42%)

Education	Male	Female
1 to 4	27	15
5 to 7	13	10
8 to 10	33	31
11 to 12	38	26
Above 12	18	11
Illiterate	10	49
Total	139	142

	Caste
ST-NT:	64 (83.12%)
SC:	1 (1.30%)
OBC:	12 (15.58%)
Other:	0 (0.00%)

• 72(93.51%) households have electricity.

 Drinking 		Well	Handpump	Тар	Reservoir/other
Water Source:	Households (multiple correct)	46	0	76	0
	%	59.74	0.00	98.70	0.00

- Families who use mosquito net (%): 68(88.31).
- Total mosquito nets in the village: 164
- In village total 236 Khat/Baaj are available and per family average is 3.
- Households who own Gotha/Cattle shed

Total	Inside	Outside
34	8	26

Ration Card	holders
Yellow 49	
Orange 24	
White 4	

59(76.62%) families have Ayushyaman Bharat and

0(0.00%) families have Mahatma Phule scheme card.

• Cooking Fuel

Fuel type	Challah/Coal	LPG/Electric
Families	67	58
%	87.01	75.32

(multiple correct)

Livestock

There are total of 153 livestock in Village. (Cow, Buffalo, Chicken, dog, etc)

In Village 21 (27.27%) families don't have single livestock.

%) (Low/Poorest) %) (Second/Poor)
%) (Second/Poor)
5.58%) (Middle/Medium)
.47%) (Fourth/Richer)
56%) (Highest/Richest)
2 5.



AROGYA SWARAJ

People's Health in

People's Hand

Village Name: Udegaon (7) Total Families: 61

• Census 2024

	Village	Under Fi	ive Child		
Total	Male	Female	Sex-ratio	Total	Sex-ratio
322	166	156	940	28	1000

Age group	0 to 5	5 to 14	15 to 45	45 to 60	Above 60
No. of individuals	28	49	167	51	27

•	Population	above	14(%):	245(76.09)	Married	(%)	147(60.00)
		Unmar	ried(%)	73(29.80)			

- Family Planning Operations 31 (18.02%)
- Literacy rate (%): 75.43
 Literacy in Male (%): 82.12
 Literacy in Females (%): 68.31
- In Village 59(96.72%) family's main occupation is farming and 5(8.20%) families having no land or zero agricultural land.

Religion	Hindu	Muslim	Baudh	Other
Families	60	0	1	0
%	98.36	0.00	1.64	0.00

Total families own toilet: 37(60.66%)

Families who use toilet: 31(50.82%)

ST-NT:	60 (98.36%)
SC:	1 (1.64%)
OBC:	0 (0.00%)
Other:	0 (0.00%)

• 58(95.08%) households have electricity.

Water Source:Households (multiple correct)451240%73 771.6439 340.00	•	Drinking		Well	Handpump	Тар	Reservoir/other
% 73 77 1 64 39 34 0 00		Water Source:		45	1	24	0
70 73.77 1.04 33.04 0.00			%	73.77	1.64	39.34	0.00

mobile phone: 39

Households with

Education	Male	Female
1 to 4	25	18
5 to 7	23	15
8 to 10	44	34
11 to 12	19	13
Above 12	13	17
Illiterate	27	45
Total	151	142

Caste

- Families who use mosquito net (%): 43(70.49).
- Total mosquito nets in the village: 145
- In village total 252 Khat/Baaj are available and per family average is 4.
- Households who own Gotha/Cattle shed

Total	Inside	Outside
51	27	24

Ration Card	holders
Yellow 50	
Orange 11	
White 0	

40(65.57%) families have Ayushyaman Bharat and

0(0.00%) families have Mahatma Phule scheme card.

• Cooking Fuel

(multiple	correct)	

Fuel type	Challah/Coal	LPG/Electric
Families	59	26
%	96.72	42.62

Livestock

There are total of 197 livestock in Village. (Cow, Buffalo, Chicken, dog, etc)

In Village 5 (8.20%) families don't have single livestock.

Number of families who	As per wealth index in village there are
own following assets	5 (8.20%) (Low/Poorest)
Two-wheeler 30	10 (16.39%) (Second/Poor)
Television 39	19 (31.15%) (Middle/Medium)
Mobile 44	19 (31.15%) (Fourth/Richer)
Fridge 4	8 (13.11%) (Highest/Richest)
	Families.



AROGYA SWARAJ

People's Health in

Households with mobile phone: 33

People's Hand

Village Name: Parsawadi (8) Total Families: 46

• Census 2024

	Village	Under F	ive Child		
Total	Male	Female	Sex-ratio	Total	Sex-ratio
222	105	117	1114	15	1500

Age group	0 to 5	5 to 14	15 to 45	45 to 60	Above 60
No. of individuals	15	15	122	39	31

•	Population	above	14(%):	192(86.49)	Married	(%)	122(63.	54)
		Unmar	ried(%)	61(31.77)			— • •	

- Family Planning Operations 30 (22.90%)
- Literacy rate (%): 73.43
 Literacy in Male (%): 80.81
 Literacy in Females (%): 66.67
- In Village 43(93.48%) family's main occupation is farming and 8(17.39%) families having no land or zero agricultural land.

Religion	Hindu	Muslim	Baudh	Other
Families	46	0	0	0
%	100.00	0.00	0.00	0.00

Total families own toilet: 27(58.70%)

Families who use toilet: 23(50.00%)

Education	Male	Female
1 to 4	9	10
5 to 7	9	11
8 to 10	23	22
11 to 12	23	15
Above 12	15	14
Illiterate	19	36
Total	99	108

Caste
ST-NT: 46 (100.00%)
SC: 0 (0.00%) OBC: 0 (0.00%)
OBC: 0 (0.00%)
Other: 0 (0.00%)

• 43(93.48%) households have electricity.

Water Source:Households (multiple correct)420140	• Drinking	g		Well	Handpump	Тар	Reservoir/other
	Water S	Source:		42	0	14	0
% 91.30 0.00 30.43 0.00			%	91.30	0.00	30.43	0.00

- Families who use mosquito net (%): 27(58.70).
- Total mosquito nets in the village: 79
- In village total 181 Khat/Baaj are available and per family average is 4.
- Households who own Gotha/Cattle shed

Total	Inside	Outside
30	12	18

Ration Card	holders
Yellow 20	
Orange 25	
White 0	

35(76.09%) families have Ayushyaman Bharat and

0(0.00%) families have Mahatma Phule scheme card.

• Cooking Fuel

(multiple correct)

Fuel type Challah/Coa		LPG/Electric	
Families	40	26	
%	86.96	56.52	

• Livestock

There are total of 119 livestock in Village. (Cow, Buffalo, Chicken, dog, etc)

In Village 6 (13.04%) families don't have single livestock.

Number of families who	As per wealth index in village there are
own following assets	4 (8.70%) (Low/Poorest)
Two-wheeler 27	3 (6.52%) (Second/Poor)
Television 17	10 (21.74%) (Middle/Medium)
Mobile 42	13 (28.26%) (Fourth/Richer)
Fridge 5	16 (34.78%) (Highest/Richest)
.	Families.



AROGYA SWARAJ

People's Health in

People's Hand

Households with mobile phone: 85

Village Name: Mendha (9) Total Families: 110

• Census 2024

	Village	Under F	ive Child		
Total	Male	Female	Sex-ratio	Total	Sex-ratio
489	241	248	1029	25	2125

Age group	0 to 5	5 to 14	15 to 45	45 to 60	Above 60
No. of individuals	25	69	264	82	49

•	Population	above	14(%):	395(80.78)	Married	(%)	239(60.51))
		Unmar	ried(%)	119(30.13)			— • ••	_

- Family Planning Operations 72 (26.09%)
- <u>Literacy rate (%):</u> 75.22
 Literacy in Male (%): 80.69
 Literacy in Females (%): 69.70
- In Village 92(83.64%) family's main occupation is farming and 21(19.09%) families having no land or zero agricultural land.

Religion	Hindu	Muslim	Baudh	Other
Families	110	0	0	0
%	100.00	0.00	0.00	0.00

Total far	nilies ow	n toilet:	60(54.55%)	

Families who use toilet: 47(42.73%)

Education	Male	Female
1 to 4	47	28
5 to 7	22	23
8 to 10	77	68
11 to 12	28	30
Above 12	14	12
Illiterate	45	70
Total	233	231

Caste
ST-NT: 109 (99.09%)
SC: 0 (0.00%)
OBC: 0 (0.00%)
Other: 1 (0.91%)

• 97(88.18%) households have electricity.

Water Source:Households (multiple correct)104600%94.555.450.000.00	•	Drinking		Well	Handpump	Тар	Reservoir/other
% 94.55 5.45 0.00 0.00		Water Source:		104	6	0	0
N 04.00 0.40 0.00 0.00			%	94.55	5.45	0.00	0.00

- Families who use mosquito net (%): 100(90.91).
- Total mosquito nets in the village: 279
- In village total 381 Khat/Baaj are available and per family average is 3.
- Households who own Gotha/Cattle shed

Total	Inside	Outside
66	8	58

Ration Card	holders
Yellow 53	
Orange 44	
White 0	

80(72.73%) families have Ayushyaman Bharat and

0(0.00%) families have Mahatma Phule scheme card.

• Cooking Fuel

Fuel type	Challah/Coal	LPG/Electric
Families	96	31
%	87.27	28.18

(multiple correct)

Livestock

There are total of 298 livestock in Village. (Cow, Buffalo, Chicken, dog, etc)

In Village 15 (13.64%) families don't have single livestock.

Number of families who	As per wealth index in village there are
own following assets	17 (15.45%) (Low/Poorest)
Two-wheeler 40	29 (26.36%) (Second/Poor)
Television 25	35 (31.82%) (Middle/Medium)
Mobile 94	25 (22.73%) (Fourth/Richer)
Fridge 4	4 (3.64%) (Highest/Richest)
	Families.



AROGYA SWARAJ

People's Health in

People's Hand

Village Name: Kharkadi (10) Total Families: 55

• Census 2024

	Village	Under F	ive Child		
Total	Male	Female	Sex-ratio	Total	Sex-ratio
316	161	155	963	23	1091

Age group	0 to 5	5 to 14	15 to 45	45 to 60	Above 60
No. of individuals	23	50	156	51	36

•	Population	above	14(%):	243(76.90)	Married	(%)	148(60.91)
		Unmar	ried(%)	71(29.22)			_ .

- Family Planning Operations 33 (19.19%)
- <u>Literacy rate (%):</u> 73.20
 Literacy in Male (%): 85.23
 Literacy in Females (%): 60.56
- In Village 47(85.45%) family's main occupation is farming and 7(12.73%) families having no land or zero agricultural land.

Religion Hindu		Muslim	Baudh	Other
Families	55	0	0	0
%	100.00	0.00	0.00	0.00

Total families own toilet: 25(45.45%)

Families who use toilet: 18(32.73%)

Caste
ST-NT: 55 (100.00%)
SC: 0 (0.00%)
OBC: 0 (0.00%)
Other: 0 (0.00%)

• 47(85.45%) households have electricity.

11 to 12

Above 12

Illiterate

Total

Water Source: Households	
Water Source: Households 3 1 51 (multiple correct) 3 1 51	0
% 5.45 1.82 92.73	0.00

Households with mobile phone: 43

148(60.91)EducationMaleFemale1 to 433175 to 715198 to 104425

29

5

22

149

16

9

56

142

- Families who use mosquito net (%): 30(54.55).
- Total mosquito nets in the village: 119
- In village total 195 Khat/Baaj are available and per family average is 4.
- Households who own Gotha/Cattle shed

Total	Inside	Outside
34	17	17

Ration Card	holders
Yellow 31	
Orange 14	
White 0	

39(70.91%) families have Ayushyaman Bharat and

0(0.00%) families have Mahatma Phule scheme card.

• Cooking Fuel

Fuel type		Challah/Coal	LPG/Electric	
	Families	54	7	
	%	98.18	12.73	

(multiple correct)

Livestock

There are total of 160 livestock in Village. (Cow, Buffalo, Chicken, dog, etc)

In Village 2 (3.64%) families don't have single livestock.

Number of families who	As per wealth index in village there are
own following assets	23 (41.82%) (Low/Poorest)
Two-wheeler 11	21 (38.18%) (Second/Poor)
Television 10	5 (9.09%) (Middle/Medium)
Mobile 51	5 (9.09%) (Fourth/Richer)
Fridge 1	1 (1.82%) (Highest/Richest)
	Families.



Village Name: Markegaon (Tukum) (11) Total Families: 45

AROGYA SWARAJ

People's Health in

People's Hand

Households with mobile phone: 37

• Census 2024

Village Population			Under F	ive Child	
Total	Male	Female	Sex-ratio	Total	Sex-ratio
223	114	109	956	16	600

Age group	0 to 5	5 to 14	15 to 45	45 to 60	Above 60
No. of individuals	16	51	105	24	27

•	Population	above	14(%):	156(69.96)	Married	(%)	105(67.31)
		Unmar	ried(%)	38(24.36)			

- Family Planning Operations 27 (22.88%)
- Literacy rate (%): 73.30
 Literacy in Male (%): 81.55
 Literacy in Females (%): 65.05
- In Village 41(91.11%) family's main occupation is farming and 5(11.11%) families having no land or zero agricultural land.

Religion	Hindu	Muslim	Baudh	Other
Families	45	0	0	0
%	100.00	0.00	0.00	0.00

Total families own toilet: 21(46.67%)

Families who use toilet: 6(13.33%)

Education	Male	Female
1 to 4	20	12
5 to 7	20	12
8 to 10	29	26
11 to 12	12	13
Above 12	3	4
Illiterate	19	36
Total	103	103

Caste	
ST-NT: 45 (100.0)%)
SC: 0 (0.00%)	
OBC: 0 (0.00%)	
Other: 0 (0.009	

• 36(80.00%) households have electricity.

Water Source: Households (multiple correct) 30 6	1 0
% 66.67 13.33 24	.44 0.00

- Families who use mosquito net (%): 28(62.22).
- Total mosquito nets in the village: 63
- In village total 154 Khat/Baaj are available and per family average is 3.
- Households who own Gotha/Cattle shed

Total	Inside	Outside
31	11	20

Ration Card	holders
Yellow 34	
Orange 11	
White 0	

30(66.67%) families have Ayushyaman Bharat and

0(0.00%) families have Mahatma Phule scheme card.

. |

• Cooking Fuel

(multiple correct)

Fuel type	Challah/Coal	LPG/Electric		
Families	43	4		
%	95.56	8.89		

.

• Livestock

There are total of 154 livestock in Village. (Cow, Buffalo, Chicken, dog, etc)

In Village 3 (6.67%) families don't have single livestock.

_

Number of families who	As per wealth index in village there are
own following assets	26 (57.78%) (Low/Poorest)
Two-wheeler 8	15 (33.33%) (Second/Poor)
Television 6	4 (8.89%) (Middle/Medium)
Mobile 39	0 (0.00%) (Fourth/Richer)
Fridge 0	0 (0.00%) (Highest/Richest)
	Families.



AROGYA SWARAJ

People's Health in

People's Hand

Village Name: Pavni (12) Total Families: 127

• Census 2024

	Village	Under F	ive Child		
Total	Male	Female	Sex-ratio	Total	Sex-ratio
574	276	298	1080	31	1385

Age group	0 to 5	5 to 14	15 to 45	45 to 60	Above 60
No. of individuals	31	65	279	119	80

•	Population	above	14(%):	478(83.28)	Married	(%)	286(59.83)
		Unmar	ried(%)	147(30.75)			

- Family Planning Operations 42 (12.69%)
- Literacy rate (%): 76.16
 Literacy in Male (%): 86.26
 Literacy in Females (%): 66.67
- In Village 123(96.85%) family's main occupation is farming and 4(3.15%) families having no land or zero agricultural land.

Religion	Hindu	Muslim	Baudh	Other
Families	127	0	0	0
%	100.00	0.00	0.00	0.00

Total	families	own	toilet:	45(35.43%)

Families who use toilet: 39(30.71%)

		I
Education	Male	Female
1 to 4	50	25
5 to 7	30	28
8 to 10	57	58
11 to 12	55	45
Above 12	34	30
Illiterate	36	93
Total	262	279

Caste	
ST-NT: 126 (99.21%)	
SC: 1 (0.79%) OBC: 0 (0.00%)	
OBC: 0 (0.00%)	
Other: 0 (0.00%)	

• 118(92.91%) households have electricity.

• Drinki	ng		Well	Handpump	Тар	Reservoir/other
Water	Source:	Households (multiple correct)	88	10	34	0
		%	69.29	7.87	26.77	0.00

Households with mobile phone: 97

- Families who use mosquito net (%): 75(59.06).
- Total mosquito nets in the village: 152
- In village total 448 Khat/Baaj are available and per family average is 4.
- Households who own Gotha/Cattle shed

Total	Inside	Outside
81	18	63

Ration Card	holders
Yellow 97	
Orange 24	
White 3	

97(76.38%) families have Ayushyaman Bharat and

0(0.00%) families have Mahatma Phule scheme card.

• Cooking Fuel

Fuel type	Challah/Coal	LPG/Electric
Families	121	61
%	95.28	48.03

(multiple correct)

Livestock

There are total of 294 livestock in Village. (Cow, Buffalo, Chicken, dog, etc)

In Village 4 (3.15%) families don't have single livestock.

Number of families who	As per wealth index in village there are
own following assets	21 (16.54%) (Low/Poorest)
Two-wheeler 44	30 (23.62%) (Second/Poor)
Television 23	45 (35.43%) (Middle/Medium)
Mobile 111	28 (22.05%) (Fourth/Richer)
Fridge 1	3 (2.36%) (Highest/Richest)
	Families.



AROGYA SWARAJ

People's Health in

People's Hand

Village Name: Kowantola (13) Total Families: 44

• Census 2024

Village Population			Under F	ive Child	
Total	Male	Female	Sex-ratio	Total	Sex-ratio
200	89	111	1247	10	2333

Age group	0 to 5	5 to 14	15 to 45	45 to 60	Above 60
No. of individuals	10	31	92	30	37

		Unmar	ried(%)	40(25.16)			Educatio	<u> </u>
•	Population	above	14(%):	159(79.50)	Married	(%)	96(60.38	3)

- Family Planning Operations 22 (18.49%)
- <u>Literacy rate (%):</u> 62.96
 Literacy in Male (%): 76.47
 Literacy in Females (%): 51.92
- In Village 41(93.18%) family's main occupation is farming and 2(4.55%) families having no land or zero agricultural land.

Religion	Hindu	Muslim	Baudh	Other
Families	43	0	1	0
%	97.73	0.00	2.27	0.00

ST-NT: 44 (100.00%)
SC: 0 (0.00%)	
OBC: 0 (0.00%)	
Other: 0 (0.00%)	

Total families own toilet: 26(59.09%)
• 42

Families who use toilet: 24(54.55%)

• 42(95.45%) households have electricity.

Well	Handpur	np Tap	Reservoir/other
eholds e correct) 42	1	32	0
% 95.45	5 2.27	72.73	0.00

Households with mobile phone: 24

).38)		
ation	Male	Female
4	16	11
7	10	8
10	21	14

14

4

20

85

Caste

15

6

50

104

1 to

5 to

8 to

11 to 12

Above 12

Illiterate

Total

- Families who use mosquito net (%): 36(81.82).
- Total mosquito nets in the village: 66
- In village total 153 Khat/Baaj are available and per family average is 3.
- Households who own Gotha/Cattle shed

Total	Inside	Outside
33	5	28

Ration Card	holders
Yellow 35	
Orange 9	
White 0	

38(86.36%) families have Ayushyaman Bharat and

0(0.00%) families have Mahatma Phule scheme card.

• Cooking Fuel

Fuel type	Challah/Coal	LPG/Electric
Families	43	8
%	97.73	18.18

(multiple correct)

Livestock

There are total of 126 livestock in Village. (Cow, Buffalo, Chicken, dog, etc)

In Village 0 (0.00%) families don't have single livestock.

Number of families who	As per wealth index in village there are
own following assets	12 (27.27%) (Low/Poorest)
Two-wheeler 17	12 (27.27%) (Second/Poor)
Television 7	12 (27.27%) (Middle/Medium)
Mobile 32	7 (15.91%) (Fourth/Richer)
Fridge 0	1 (2.27%) (Highest/Richest)
	Families.



AROGYA SWARAJ

People's Health in

People's Hand

Village Name: Malanda (14) Total Families: 94

• Census 2024

Village Population			Under F	ive Child	
Total	Male	Female	Sex-ratio	Total	Sex-ratio
424	215	209	972	27	800

Age group	0 to 5	5 to 14	15 to 45	45 to 60	Above 60
No. of individuals	27	50	228	71	48

•	Population	above	14(%):	347(81.84)	Married	(%)	207(59.6	65)
		Unmar	ried(%)	108(31.12)				

- Family Planning Operations 59 (24.69%)
- <u>Literacy rate (%):</u> 78.09
 Literacy in Male (%): 88.50
 Literacy in Females (%): 67.51
- In Village 89(94.68%) family's main occupation is farming and 5(5.32%) families having no land or zero agricultural land.

Religion	Hindu	Muslim	Baudh	Other
Families	94	0	0	0
%	100.00	0.00	0.00	0.00

Total families own toilet: 59(62.77%)

Families who use toilet: 57(60.64%)

Caste			
ST-NT: 93 (98.94%)			
SC: 0 (0.00%)			
OBC: 1 (1.06%)			
Other: 0 (0.00%)			

• 89(94.68%) households have electricity.

•	Drinking		Well	Handpump	Тар	Reservoir/other
	Water Source:	Households (multiple correct)	70	7	45	0
		%	74.47	7.45	47.87	0.00

Households with mobile phone: 81

Education Male Female 1 to 4 30 19 5 to 7 19 26 8 to 10 47 49 11 to 12 52 21 Above 12 22 25 Illiterate 23 64 Total 200 197

- Families who use mosquito net (%): 82(87.23).
- Total mosquito nets in the village: 160
- In village total 336 Khat/Baaj are available and per family average is 4.
- Households who own Gotha/Cattle shed

Total	Inside	Outside
28	8	20

Ration Card	holders
Yellow 60	
Orange 25	
White 0	

66(70.21%) families have Ayushyaman Bharat and

1(1.06%) families have Mahatma Phule scheme card.

• Cooking Fuel

Fuel type	Challah/Coal	LPG/Electric
Families	92	20
%	97.87	21.28

(multiple correct)

Livestock

There are total of 220 livestock in Village. (Cow, Buffalo, Chicken, dog, etc)

In Village 3 (3.19%) families don't have single livestock.

Number of families who	As per wealth index in village there are
own following assets	12 (12.77%) (Low/Poorest)
Two-wheeler 49	24 (25.53%) (Second/Poor)
Television 11	38 (40.43%) (Middle/Medium)
Mobile 88	16 (17.02%) (Fourth/Richer)
Fridge 1	4 (4.26%) (Highest/Richest)
	Families.



AROGYA SWARAJ

People's Health in

Households with mobile phone: 17

People's Hand

Village Name: Vadgaon (Chicholi) (15) Total Families: 21

• Census 2024

Village Population			Under Fi	ive Child	
Total	Male	Female	Sex-ratio	Total	Sex-ratio
105	57	48	842	13	857

Age group	0 to 5	5 to 14	15 to 45	45 to 60	Above 60
No. of individuals	13	10	58	15	9

- Population above 14(%): 82(78.10) Married (%) 44(53.66)
 Unmarried(%) 26(31.71)
- Family Planning Operations 10 (17.86%)
- Literacy rate (%): 74.44
 Literacy in Male (%): 81.25
 Literacy in Females (%): 66.67
- In Village 16(76.19%) family's main occupation is farming and 5(23.81%) families having no land or zero agricultural land.

Religion	Hindu	Muslim	Baudh	Other
Families	21	0	0	0
%	100.00	0.00	0.00	0.00

Total	families	own	toilet [.]	13(61.90%)	
IUlai	1011111169	UWII	ionei.	13(01.3070)	

Families who use toilet: 8(38.10%)

Education	Male	Female
1 to 4	4	4
5 to 7	9	4
8 to 10	21	14
11 to 12	3	4
Above 12	2	2
Illiterate	9	14
Total	48	42

Caste
ST-NT: 21 (100.00%)
SC: 0 (0.00%) OBC: 0 (0.00%)
OBC: 0 (0.00%)
Other: 0 (0.00%)

• 14(66.67%) households have electricity.

Drinking	Well	Handpump	Тар	Reservoir/other
Water Source: Households (multiple correct)	2	19	0	0
%	9.52	90.48	0.00	0.00

- Families who use mosquito net (%): 20(95.24).
- Total mosquito nets in the village: 58
- In village total 71 Khat/Baaj are available and per family average is 3.
- Households who own Gotha/Cattle shed

Total	Inside	Outside
13	1	12

Ration Card	holders
Yellow 8	
Orange 10	
White 0	

3(14.29%) families have Ayushyaman Bharat and

0(0.00%) families have Mahatma Phule scheme card.

• Cooking Fuel

(multiple correct)	Families	
,		

Fuel type	Challah/Coal	LPG/Electric
Families	21	2
%	100.00	9.52

Livestock

There are total of 72 livestock in Village. (Cow, Buffalo, Chicken, dog, etc)

In Village 0 (0.00%) families don't have single livestock.

Number of families who	As per wealth index in village there are
own following assets	6 (28.57%) (Low/Poorest)
Two-wheeler 11	8 (38.10%) (Second/Poor)
Television 4	2 (9.52%) (Middle/Medium)
Mobile 18	4 (19.05%) (Fourth/Richer)
Fridge 2	1 (4.76%) (Highest/Richest)
	Families.



Village Name: Darachi (Chavhela) (16) Total Families: 78

AROGYA SWARAJ

People's Health in

People's Hand

Households with mobile phone: 32

• Census 2024

Village Population				Under F	ive Child
Total	Male	Female	Sex-ratio	Total	Sex-ratio
383	206	177	859	25	1273

Age group	0 to 5	5 to 14	15 to 45	45 to 60	Above 60
No. of individuals	25	58	173	85	42

•	Population	above	14(%):	300(78.33)	Married	(%)	198(66.00)
		Unmar	ried(%)	85(28.33)			

- Family Planning Operations 74 (34.42%)
- Literacy rate (%): 77.53
 Literacy in Male (%): 87.11
 Literacy in Females (%): 66.05
- In Village 78(100.00%) family's main occupation is farming and 0(0.00%) families having no land or zero agricultural land.

Religion	Hindu	Muslim	Baudh	Other
Families	65	0	0	13
%	83.33	0.00	0.00	16.67

Total families own toil	et: 31(39.74%)
-------------------------	----------------

Families who use toilet: 27(34.62%)

Education	Male	Female
1 to 4	46	28
5 to 7	38	21
8 to 10	58	38
11 to 12	20	12
Above 12	7	8
Illiterate	25	55
Total	194	162

Caste			
ST-NT: 66 (84.62%)			
SC: 0 ((0.00%)		
OBC: 1	2 (15.38%)		
Other:	0 (0.00%)		

• 62(79.49%) households have electricity.

	ing		Well	Handpump	Тар	Reservoir/other
Water S	r Source:	Households (multiple correct)	3	9	78	5
		%	3.85	11.54	100.00	6.41

- Families who use mosquito net (%): 75(96.15). ٠
- Total mosquito nets in the village: 243
- In village total 287 Khat/Baaj are available and per family average is 4. ٠
- Households who own Gotha/Cattle shed ٠

Total	Inside	Outside
67	4	63

Ration Card	holders
Yellow 61	
Orange 10	
White 0	

61(78.21%) families have Ayushyaman Bharat and

0(0.00%) families have Mahatma Phule scheme card.

Cooking Fuel •

(multiple correct)

Fuel type	Challah/Coal	LPG/Electric
Families	77	30
%	98.72	38.46

Livestock

There are total of 331 livestock in Village. (Cow, Buffalo, Chicken, dog, etc)

In Village 0 (0.00%) families don't have single livestock.

Number of families who	As per wealth index in village there are
own following assets	31 (39.74%) (Low/Poorest)
Two-wheeler 40	18 (23.08%) (Second/Poor)
Television 19	17 (21.79%) (Middle/Medium)
Mobile 47	10 (12.82%) (Fourth/Richer)
Fridge 4	2 (2.56%) (Highest/Richest)
	Families.



AROGYA SWARAJ

People's Health in

People's Hand

Village Name: Waghbhumi (17) Total Families: 59

• Census 2024

Village Population			Under F	ive Child	
Total	Male	Female	Sex-ratio	Total	Sex-ratio
266	135	131	970	12	1000

Age group	0 to 5	5 to 14	15 to 45	45 to 60	Above 60
No. of individuals	12	39	137	42	36

•	Population	above	14(%):	215(80.83)	Married	(%)	149(69.3	60)
		Unmar	ried(%)	47(21.86)			_ .	

- Family Planning Operations 60 (35.71%)
- Literacy rate (%): 70.47
 Literacy in Male (%): 74.42
 Literacy in Females (%): 66.40
- In Village 54(91.53%) family's main occupation is farming and 7(11.86%) families having no land or zero agricultural land.

Religion	Hindu	Muslim	Baudh	Other
Families	58	0	1	0
%	98.31	0.00	1.69	0.00

ST-NT: 5	59 (100.00%) (0.00%) D (0.00%)
SC: 0	(0.00%)
OBC:	0.00%)
Other:	0 (0.00%)

Total families own toilet: 30(50.85%) Families who use toilet: 15(25.42%)

• 52(88.14%) households have electricity.

Water Source:Households (multiple correct)501	4 4	0
% 84.75 23	.73 6.78	0.00

Households with mobile phone: 37

Education	Male	Female
1 to 4	19	18
5 to 7	14	11
8 to 10	36	35
11 to 12	22	17
Above 12	5	2
Illiterate	33	42
Total	129	125

Caste

- Families who use mosquito net (%): 58(98.31). ٠
- Total mosquito nets in the village: 147
- In village total 198 Khat/Baaj are available and per family average is 3. ٠
- Households who own Gotha/Cattle shed •

Total	Inside	Outside
46	22	24

Government schemes beneficiaries: •

Ration Card	holders
Yellow 43	
Orange 10	
White 0	

33(55.93%) families have Ayushyaman Bharat and

0(0.00%) families have Mahatma Phule scheme card.

Cooking Fuel

(multiple correct)

Fuel type	Challah/Coal	LPG/Electric
Families	59	0
%	100.00	0.00

Livestock

There are total of 191 livestock in Village. (Cow, Buffalo, Chicken, dog, etc)

In Village 2 (3.39%) families don't have single livestock.

Number of families who	As per wealth index in village there are
own following assets	16 (27.12%) (Low/Poorest)
Two-wheeler 20	21 (35.59%) (Second/Poor)
Television 15	18 (30.51%) (Middle/Medium)
Mobile 52	3 (5.08%) (Fourth/Richer)
Fridge 0	1 (1.69%) (Highest/Richest)
	Families.



AROGYA SWARAJ

People's Health in

People's Hand

Households with mobile phone: 27

Village Name: Kusumtola (18) Total Families: 38

• Census 2024

Village Population			Under F	ive Child	
Total	Male	Female	Sex-ratio	Total	Sex-ratio
180	81	99	1222	8	1000

Age group	0 to 5	5 to 14	15 to 45	45 to 60	Above 60
No. of individuals	8	25	95	24	28

- Population above 14(%): 147(81.67) Married (%) 81(55.10)
 Unmarried(%) 50(34.01)
- Family Planning Operations 30 (30.93%)
- <u>Literacy rate (%):</u> 80.70
 Literacy in Male (%): 89.61
 Literacy in Females (%): 73.40
- In Village 33(86.84%) family's main occupation is farming and 9(23.68%) families having no land or zero agricultural land.

Religion	Hindu	Muslim	Baudh	Other
Families	38	0	0	0
%	100.00	0.00	0.00	0.00

Total families own toil	let: 26(68.42%)

Families who use toilet: 26(68.42%)

Education	Male	Female
1 to 4	7	6
5 to 7	9	9
8 to 10	20	23
11 to 12	23	17
Above 12	10	14
Illiterate	8	25
Total	77	94

Caste
ST-NT: 38 (100.00%)
SC: 0 (0.00%) OBC: 0 (0.00%)
OBC: 0 (0.00%)
Other: 0 (0.00%)

• 29(76.32%) households have electricity.

Water Source: Households 7 34 0 0	
(multiple correct)	
% 18.42 89.47 0.00 0.00	

- Families who use mosquito net (%): 5(13.16).
- Total mosquito nets in the village: 11
- In village total 145 Khat/Baaj are available and per family average is 4.
- Households who own Gotha/Cattle shed

Total	Inside	Outside
24	2	22

Ration Card	holders		
Yellow 14			
Orange 22			
White 1			

4(10.53%) families have Ayushyaman Bharat and

0(0.00%) families have Mahatma Phule scheme card.

• Cooking Fuel

(multiple correct)

Fuel type	Challah/Coal	LPG/Electric
Families	36	4
%	94.74	10.53

Livestock

There are total of 83 livestock in Village. (Cow, Buffalo, Chicken, dog, etc)

In Village 6 (15.79%) families don't have single livestock.

Number of families who	As per wealth index in village there are
own following assets	9 (23.68%) (Low/Poorest)
Two-wheeler 4	16 (42.11%) (Second/Poor)
Television 9	7 (18.42%) (Middle/Medium)
Mobile 29	5 (13.16%) (Fourth/Richer)
Fridge 0	1 (2.63%) (Highest/Richest)
Ŭ	Families.



AROGYA SWARAJ

People's Health in

People's Hand

Village Name: Rengatola (19) Total Families: 25

• Census 2024

Village Population			Under Fi	ive Child	
Total Male Female Sex-ratio		Total	Sex-ratio		
124	69	55	797	12	500

Age group	0 to 5	5 to 14	15 to 45	45 to 60	Above 60
No. of individuals	12	12	71	15	14

•	Population	above	14(%):	100(80.65)	Married	(%)	53(53.	00)
		Unmai	ried(%)	36(36.00)				

- Family Planning Operations 11 (17.19%)
- Literacy rate (%): 83.04
 Literacy in Male (%): 90.16
 Literacy in Females (%): 74.51
- In Village 20(80.00%) family's main occupation is farming and 7(28.00%) families having no land or zero agricultural land.

Religion	Hindu	Muslim	Baudh	Other
Families	25	0	0	0
%	100.00	0.00	0.00	0.00

Total families own toilet: 13(52.00%)

Families who use toilet: 12(48.00%)

ST-NT: 25 (100.00%) SC: 0 (0.00%)					
SC:	0 (0.00%)				
SC: OBC:	0 (0.00%)				
Other:	0 (0.00%)				

• 18(72.00%) households have electricity.

 Drinking 			Well	Handpump	Тар	Reservoir/other
Water So	urce:	Households (multiple correct)	11	14	0	0
		%	44.00	56.00	0.00	0.00

Households with mobile phone: 18

Education	Male	Female
1 to 4	8	6
5 to 7	9	6
8 to 10	22	14
11 to 12	11	9
Above 12	5	3
Illiterate	6	13
Total	61	51

Caste

- Families who use mosquito net (%): 14(56.00).
- Total mosquito nets in the village: 28
- In village total 88 Khat/Baaj are available and per family average is 4.
- Households who own Gotha/Cattle shed

Total	Inside	Outside	
15	3	12	

Ration Card	holders
Yellow 12	
Orange 10	
White 0	

21(84.00%) families have Ayushyaman Bharat and

0(0.00%) families have Mahatma Phule scheme card.

• Cooking Fuel

Fuel type	Challah/Coal	LPG/Electric	
Families	25	0	
%	100.00	0.00	

(multiple correct)

Livestock

There are total of 72 livestock in Village. (Cow, Buffalo, Chicken, dog, etc)

In Village 4 (16.00%) families don't have single livestock.

Number of families who	As per wealth index in village there are
own following assets	10 (40.00%) (Low/Poorest)
Two-wheeler 7	7 (28.00%) (Second/Poor)
Television 6	5 (20.00%) (Middle/Medium)
Mobile 17	3 (12.00%) (Fourth/Richer)
Fridge 0	0 (0.00%) (Highest/Richest)
	Families.



AROGYA SWARAJ

People's Health in

Households with mobile phone: 40

People's Hand

Village Name: Munjalgondi (20) Total Families: 52

• Census 2024

Village Population			Under F	ive Child	
Total Male Female Sex-ratio		Total	Sex-ratio		
236	120	116	967	13	857

Age group	0 to 5	5 to 14	15 to 45	45 to 60	Above 60
No. of individuals	13	35	117	32	39

•	Population	above	14(%):	188(79.66)	Married	(%)	120(63.8	33)
		Unmar	ried(%)	53(28.19)				

- Family Planning Operations 28 (20.74%)
- Literacy rate (%): 72.20
 Literacy in Male (%): 78.76
 Literacy in Females (%): 65.45
- In Village 50(96.15%) family's main occupation is farming and 3(5.77%) families having no land or zero agricultural land.

Religion	Hindu	Muslim	Baudh	Other
Families	52	0	0	0
%	100.00	0.00	0.00	0.00

Total families own toilet: 44(84.62%)

Families who use toilet: 34(65.38%)

<u>Caste</u>					
ST-NT	: 52 (100.00%)				
	0 (0.00%)				
OBC:	0 (0.00%)				
Other:	0 (0.00%)				

• 46(88.46%) households have electricity.

•	Drinking		Well	Handpump	Тар	Reservoir/other
	Water Source:	Households (multiple correct)	31	6	18	0
		%	59.62	11.54	34.62	0.00

Education	Male	Female
1 to 4	12	15
5 to 7	10	14
8 to 10	38	23
11 to 12	19	11
Above 12	10	9
Illiterate	24	38
Total	113	110

- Families who use mosquito net (%): 49(94.23).
- Total mosquito nets in the village: 138
- In village total 176 Khat/Baaj are available and per family average is 3.
- Households who own Gotha/Cattle shed

Total	Inside	Outside
45	16	29

Ration Card	holders
Yellow 20	
Orange 31	
White 0	

26(50.00%) families have Ayushyaman Bharat and

0(0.00%) families have Mahatma Phule scheme card.

• Cooking Fuel

Fuel type	Challah/Coal	LPG/Electric
Families	51	13
%	98.08	25.00

(multiple correct)

Livestock

There are total of 193 livestock in Village. (Cow, Buffalo, Chicken, dog, etc)

In Village 0 (0.00%) families don't have single livestock.

Number of families who	As per wealth index in village there are
own following assets	4 (7.69%) (Low/Poorest)
Two-wheeler 20	7 (13.46%) (Second/Poor)
Television 17	16 (30.77%) (Middle/Medium)
Mobile 43	15 (28.85%) (Fourth/Richer)
Fridge 3	10 (19.23%) (Highest/Richest)
	Families.



AROGYA SWARAJ

People's Health in

People's Hand

Households with mobile phone: 21

Village Name: Tavitola (21) Total Families: 24

• Census 2024

Village Population				Under F	ive Child
Total	Total Male Female Sex-ratio		Total	Sex-ratio	
133	62	71	1145	10	9000

Age group	0 to 5	5 to 14	15 to 45	45 to 60	Above 60
No. of individuals	10	21	75	12	15

- Population above 14(%): 102(76.69) Married (%) 62(60.78)
 Unmarried(%) 32(31.37)
- Family Planning Operations 10 (14.29%)
- Literacy rate (%): 80.49
 Literacy in Male (%): 88.52
 Literacy in Females (%): 72.58
- In Village 23(95.83%) family's main occupation is farming and 0(0.00%) families having no land or zero agricultural land.

Religion	Hindu	Muslim	Baudh	Other
Families	24	0	0	0
%	100.00	0.00	0.00	0.00

Total families own toilet: 17(70.83%)

Families who use toilet: 9(37.50%)

Education	Male	Female
1 to 4	12	6
5 to 7	8	12
8 to 10	19	13
11 to 12	12	9
Above 12	3	5
Illiterate	7	17
Total	61	62

Caste
ST-NT: 24 (100.00%)
SC: 0 (0.00%) OBC: 0 (0.00%)
OBC: 0 (0.00%)
Other: 0 (0.00%)

• 18(75.00%) households have electricity.

		Handpump	Тар	Reservoir/other
Water Source: Households (multiple correct)	24	0	0	0
%	100.00	0.00	0.00	0.00

- Families who use mosquito net (%): 24(100.00).
- Total mosquito nets in the village: 72
- In village total 94 Khat/Baaj are available and per family average is 4.
- Households who own Gotha/Cattle shed

Total	Inside	Outside
17	9	8

Ration Card holders
Yellow 7
Orange 17
White 0

11(45.83%) families have Ayushyaman Bharat and

0(0.00%) families have Mahatma Phule scheme card.

• Cooking Fuel

(multiple correct)

Fuel type Challah/Coal		LPG/Electric
Families	24	0
%	100.00	0.00

Livestock

There are total of 94 livestock in Village. (Cow, Buffalo, Chicken, dog, etc)

In Village 0 (0.00%) families don't have single livestock.

Number of families who	As per wealth index in village there are
own following assets	3 (12.50%) (Low/Poorest)
Two-wheeler 10	5 (20.83%) (Second/Poor)
Television 7	7 (29.17%) (Middle/Medium)
Mobile 22	8 (33.33%) (Fourth/Richer)
Fridge 3	1 (4.17%) (Highest/Richest)
	Families.



AROGYA SWARAJ

People's Health in

Households with mobile phone: 32

People's Hand

Village Name: Gattanelli (22) Total Families: 36

• Census 2024

Village Population			Under F	ive Child	
Total	Male	Female	Sex-ratio	Total	Sex-ratio
182	97	85	876	14	1000

Age group	0 to 5	5 to 14	15 to 45	45 to 60	Above 60
No. of individuals	14	34	92	23	19

- Population above 14(%): 134(73.63) Married (%) 79(58.96)
 Unmarried(%) 38(28.36)
- Family Planning Operations 13 (13.54%)
- Literacy rate (%): 77.38
 Literacy in Male (%): 84.44
 Literacy in Females (%): 69.23
- In Village 31(86.11%) family's main occupation is farming and 5(13.89%) families having no land or zero agricultural land.

Religion	Hindu	Muslim	Baudh	Other
Families	36	0	0	0
%	100.00	0.00	0.00	0.00

Total families own toilet: 34(94.44%)

Families who use toilet: 32(88.89%)

Education	Male	Female
1 to 4	14	13
5 to 7	14	11
8 to 10	32	17
11 to 12	10	10
Above 12	6	3
Illiterate	14	24
Total	90	78

Caste
ST-NT: 36 (100.00%)
SC: 0 (0.00%) OBC: 0 (0.00%)
OBC: 0 (0.00%)
Other: 0 (0.00%)

• 29(80.56%) households have electricity.

•	Drinking		Well	Handpump	Тар	Reservoir/other
Water Source:	Households (multiple correct)	0	35	34	0	
		%	0.00	97.22	94.44	0.00

- Families who use mosquito net (%): 22(61.11).
- Total mosquito nets in the village: 64
- In village total 111 Khat/Baaj are available and per family average is 3.
- Households who own Gotha/Cattle shed

Total	Inside	Outside
22	0	22

Ration Card	holders
Yellow 5	
Orange 24	
White 0	

20(55.56%) families have Ayushyaman Bharat and

0(0.00%) families have Mahatma Phule scheme card.

• Cooking Fuel

Fuel type Challah/Coal		LPG/Electric
Families	35	7
%	97.22	19.44

(multiple correct)

Livestock

There are total of 111 livestock in Village. (Cow, Buffalo, Chicken, dog, etc)

In Village 0 (0.00%) families don't have single livestock.

Number of families who	As per wealth index in village there are
own following assets	5 (13.89%) (Low/Poorest)
Two-wheeler 19	8 (22.22%) (Second/Poor)
Television 10	11 (30.56%) (Middle/Medium)
Mobile 32	8 (22.22%) (Fourth/Richer)
Fridge 5	4 (11.11%) (Highest/Richest)
	Families.



AROGYA SWARAJ

People's Health in

People's Hand

Village Name: Yerandi (23) Total Families: 76

• Census 2024

Village Population				Under F	ive Child
Total Male Female Sex-ration		Sex-ratio	Total	Sex-ratio	
285	158	127	804	17	545

Age group	0 to 5	5 to 14	15 to 45	45 to 60	Above 60
No. of individuals	17	33	154	50	31

•	Population	above	14(%):	235(82.46)	Married	(%)	140(59.	57)
		Unmar	ried(%)	73(31.06)			–	

- Family Planning Operations 35 (21.60%)
- Literacy rate (%): 79.48
 Literacy in Male (%): 87.76
 Literacy in Females (%): 69.42
- In Village 76(100.00%) family's main occupation is farming and 13(17.11%) families having no land or zero agricultural land.

Religion	Hindu	Muslim	Baudh	Other	
Families	76	0	0	0	
%	% 100.00		0.00	0.00	

Total families own toilet: 52(68.42%)

Families who use toilet: 49(64.47%)

<u>Caste</u>							
ST-NT: 76 (100.00%)							
SC: 0 (0.00%)							
OBC: 0 (0.00%)							
Other: 0 (0.00%)							
, , , , , , , , , , , , , , , , , , ,	_						

• 75(98.68%) households have electricity.

•	Drinking		Well	Handpump	Тар	Reservoir/other
Wa	Water Source:	Households (multiple correct)	51	0	34	0
		%	67.11	0.00	44.74	0.00
				1		

mobile phone: 48

Households with

Education	Male	Female
1 to 4	26	18
5 to 7	19	7
8 to 10	40	29
11 to 12	25	22
Above 12	19	8
Illiterate	18	37
Total	147	121

- Families who use mosquito net (%): 76(100.00).
- Total mosquito nets in the village: 197
- In village total 227 Khat/Baaj are available and per family average is 3.
- Households who own Gotha/Cattle shed

Total	Inside	Outside
64	0	64

Ration Card	holders
Yellow 50	
Orange 26	
White 0	

70(92.11%) families have Ayushyaman Bharat and

0(0.00%) families have Mahatma Phule scheme card.

• Cooking Fuel

Fuel type	Challah/Coal	LPG/Electric
Families	76	41
%	100.00	53.95

(multiple correct)

Livestock

There are total of 221 livestock in Village. (Cow, Buffalo, Chicken, dog, etc)

In Village 4 (5.26%) families don't have single livestock.

Number of families who	As per wealth index in village there are
own following assets	1 (1.32%) (Low/Poorest)
Two-wheeler 43	17 (22.37%) (Second/Poor)
Television 34	12 (15.79%) (Middle/Medium)
Mobile 63	24 (31.58%) (Fourth/Richer)
Fridge 5	22 (28.95%) (Highest/Richest)
	Families.



AROGYA SWARAJ

People's Health in

People's Hand

Village Name: Kanhalatola (Sa) (24) Total Families: 35

• Census 2024

	Village	e Populatio	n	Under F	ive Child
Total	Male	Female	Sex-ratio	Total	Sex-ratio
136	70	66	943	10	2333

Age group	0 to 5	5 to 14	15 to 45	45 to 60	Above 60
No. of individuals	10	23	69	22	12

- Population above 14(%): 103(75.74) Married (%) 62(60.19) ٠ Unmarried(%) 29(28.16)
- Family Planning Operations 26 (35.14%) ٠
- Literacy rate (%): 77.78 Literacy in Male (%): 85.07 Literacy in Females (%): 69.49
- In Village 33(94.29%) family's main occupation is farming and 2(5.71%) families having no land or zero agricultural land.

Religion	Hindu	Muslim	Baudh	Other
Families	35	0	0	0
%	100.00	0.00	0.00	0.00

Total families own toilet: 26(74.29%)

Families who use toilet: 25(71.43%)

ST-NT: 33 (94.29%) SC: 0 (0.00%) OBC: 2 (5.71%)	
SC: 0 (0.00%)	
OBC: 2 (5.71%)	
Other: 0 (0.00%)	

• 34(97.14%) households have electricity.

Water Source:Households (multiple correct)40330%11.430.0094.290.00	•	Drinking		Well	Handpump	Тар	Reservoir/other
% 11.43 0.00 94.29 0.00		Water Source:		4	0	33	0
			%	11.43	0.00	94.29	0.00

Households with mobile phone: 27

Education	Male	Female
1 to 4	9	9
5 to 7	5	3
8 to 10	25	15
11 to 12	9	9
Above 12	9	5
Illiterate	10	18
Total	67	59

Caste

- Families who use mosquito net (%): 7(20.00).
- Total mosquito nets in the village: 16
- In village total 109 Khat/Baaj are available and per family average is 3.
- Households who own Gotha/Cattle shed

Total	Inside	Outside
15	4	11

Ration Card	holders
Yellow 24	
Orange 11	
White 0	

23(65.71%) families have Ayushyaman Bharat and

0(0.00%) families have Mahatma Phule scheme card.

• Cooking Fuel

(multiple	correct	

Fuel type Challah/Co		LPG/Electric
Families	32	19
%	91.43	54.29

Livestock

There are total of 66 livestock in Village. (Cow, Buffalo, Chicken, dog, etc)

In Village 7 (20.00%) families don't have single livestock.

Number of families who	As per wealth index in village there are
own following assets	2 (5.71%) (Low/Poorest)
Two-wheeler 14	1 (2.86%) (Second/Poor)
Television 15	10 (28.57%) (Middle/Medium)
Mobile 32	17 (48.57%) (Fourth/Richer)
Fridge 2	5 (14.29%) (Highest/Richest)
	Families.



AROGYA SWARAJ

People's Health in

People's Hand

Households with mobile phone: 23

Village Name: Tode (25) Total Families: 39

• Census 2024

	Village	e Populatio	Under F	ive Child	
Total	Male	Female	Sex-ratio	Total	Sex-ratio
196	92	104	1130	15	2000

Age group	0 to 5	5 to 14	15 to 45	45 to 60	Above 60
No. of individuals	15	41	102	24	14

•	Population	above	14(%):	140(71.43)	Married	(%)	88(62	.86)
		Unmai	ried(%)	43(30.71)				

- Family Planning Operations 19 (19.59%)
- <u>Literacy rate (%):</u> 62.98
 Literacy in Male (%): 68.97
 Literacy in Females (%): 57.45
- In Village 33(84.62%) family's main occupation is farming and 6(15.38%) families having no land or zero agricultural land.

Religion	Hindu	Muslim	Baudh	Other
Families	39	0	0	0
%	100.00	0.00	0.00	0.00

Total families own toilet: 10(25.64%)

Families who use toilet: 6(15.38%)

	ST-NT:	39 (100.00%)
	SC:	0 (0.00%)
	OBC:	0 (0.00%)
	Other:	0 (0.00%)

• 28(71.79%) households have electricity.

•	Drinking		Well	Handpump	Тар	Reservoir/other
	Water Source:	Households (multiple correct)	0	10	30	0
		%	0.00	25.64	76.92	0.00

Education	Male	Female
1 to 4	18	15
5 to 7	9	11
8 to 10	25	20
11 to 12	6	7
Above 12	2	1
Illiterate	27	40
Total	87	94

Caste

- Families who use mosquito net (%): 5(12.82).
- Total mosquito nets in the village: 8
- In village total 113 Khat/Baaj are available and per family average is 3.
- Households who own Gotha/Cattle shed

Total	Inside	Outside
36	0	36

Ration Card	holders
Yellow 35	
Orange 1	
White 0	

9(23.08%) families have Ayushyaman Bharat and

0(0.00%) families have Mahatma Phule scheme card.

• Cooking Fuel

(multiple correct)

Fuel type Challah/Coal		LPG/Electric
Families	39	6
%	100.00	15.38

Livestock

There are total of 179 livestock in Village. (Cow, Buffalo, Chicken, dog, etc)

In Village 0 (0.00%) families don't have single livestock.

Number of families who	As per wealth index in village there are
own following assets	16 (41.03%) (Low/Poorest)
Two-wheeler 20	9 (23.08%) (Second/Poor)
Television 6	9 (23.08%) (Middle/Medium)
Mobile 25	4 (10.26%) (Fourth/Richer)
Fridge 2	1 (2.56%) (Highest/Richest)
	Families.



AROGYA SWARAJ

People's Health in

People's Hand

Households with mobile phone: 5

Village Name: Gatapedi (26) Total Families: 10

• Census 2024

	Village	e Populatio	Under F	ive Child	
Total	Male	Female	Sex-ratio	Total	Sex-ratio
42	19	23	1211	1	0

Age group	0 to 5	5 to 14	15 to 45	45 to 60	Above 60
No. of individuals	1	8	21	3	9

- Population above 14(%): 33(78.57) Married (%) 20(60.61)
 Unmarried(%) 7(21.21)
- Family Planning Operations 6 (23.08%)
- <u>Literacy rate (%):</u> 75.61
 Literacy in Male (%): 84.21
 Literacy in Females (%): 68.18
- In Village 8(80.00%) family's main occupation is farming and 2(20.00%) families having no land or zero agricultural land.

Religion	Hindu	Muslim	Baudh	Other
Families	9	1	0	0
%	90.00	10.00	0.00	0.00

Total families own toilet: 6(60.00%)

Families who use toilet: 4(40.00%)

Education	Male	Female
1 to 4	2	5
5 to 7	3	2
8 to 10	9	4
11 to 12	2	2
Above 12	0	2
Illiterate	3	7
Total	19	22

Caste		
ST-NT: 10 (100.00%)		
SC: 0 (0.00%)		
OBC: 0 (0.00%)		
Other: 0 (0.00%)		

9(90.00%) households have electricity.

•	Drinking		Well	Handpump	Тар	Reservoir/other
	Water Source:	Households (multiple correct)	9	1	0	0
		%	90.00	10.00	0.00	0.00

- Families who use mosquito net (%): 0(0.00).
- Total mosquito nets in the village: 0
- In village total 32 Khat/Baaj are available and per family average is 3.
- Households who own Gotha/Cattle shed

Total	Inside	Outside
9	0	9

Ration	Card	holders
Yellow	10	
Orange	0	
White	0	

6(60.00%) families have Ayushyaman Bharat and

0(0.00%) families have Mahatma Phule scheme card.

• Cooking Fuel

Fuel type	Challah/Coal	LPG/Electric
Families	10	3
%	100.00	30.00

(multiple correct)

Livestock

There are total of 29 livestock in Village. (Cow, Buffalo, Chicken, dog, etc)

In Village 1 (10.00%) families don't have single livestock.

Number of families who	As per wealth index in village there are		
own following assets	1 (10.00%) (Low/Poorest)		
Two-wheeler 2	3 (30.00%) (Second/Poor)		
Television 2	4 (40.00%) (Middle/Medium)		
Mobile 8	2 (20.00%) (Fourth/Richer)		
Fridge 0	0 (0.00%) (Highest/Richest)		
	Families.		



AROGYA SWARAJ

People's Health in

People's Hand

Households with mobile phone: 74

Village Name: Pandharsada (27) Total Families: 100

• Census 2024

	Village Population				ive Child
Total	Male	Female	Sex-ratio	Total	Sex-ratio
466	228	238	1044	41	783

Age group	0 to 5	5 to 14	15 to 45	45 to 60	Above 60
No. of individuals	41	73	211	84	57

•	Population	above	14(%):	352(75.54)	Married	(%)	243(69.0)3)
		Unmar	ried(%)	75(21.31)			— • •	

- Family Planning Operations 88 (31.77%)
- <u>Literacy rate (%):</u> 76.01
 Literacy in Male (%): 83.74
 Literacy in Females (%): 68.81
- In Village 90(90.00%) family's main occupation is farming and 11(11.00%) families having no land or zero agricultural land.

Religion	Hindu	Muslim	Baudh	Other
Families	97	0	3	0
%	97.00	0.00	3.00	0.00

Total families own toilet: 68(68.00%)

Families who use toilet: 58(58.00%)

Education	Male	Female
1 to 4	45	41
5 to 7	22	28
8 to 10	58	48
11 to 12	29	27
Above 12	16	6
Illiterate	33	68
Total	203	218

<u>Caste</u>
ST-NT: 71 (71.00%)
SC: 3 (3.00%)
OBC: 21 (21.00%)
Other: 5 (5.00%)

• 87(87.00%) households have electricity.

Water Source:Households (multiple correct)5034300%50.0034.0030.000.00	• Drinking		Well	Handpump	Тар	Reservoir/other
% 50.00 34.00 30.00 0.00	Water Source:		50	34	30	0
		%	50.00	34.00	30.00	0.00

- Families who use mosquito net (%): 63(63.00).
- Total mosquito nets in the village: 123
- In village total 316 Khat/Baaj are available and per family average is 3.
- Households who own Gotha/Cattle shed

Total	Inside	Outside
56	16	40

Ration Card	holders
Yellow 78	
Orange 20	
White 2	

91(91.00%) families have Ayushyaman Bharat and

0(0.00%) families have Mahatma Phule scheme card.

• Cooking Fuel

Fuel type	Challah/Coal	LPG/Electric
Families	71	60
%	71.00	60.00

(multiple correct)

Livestock

There are total of 226 livestock in Village. (Cow, Buffalo, Chicken, dog, etc)

In Village 13 (13.00%) families don't have single livestock.

Number of families who	As per wealth index in village there are
own following assets	7 (7.00%) (Low/Poorest)
Two-wheeler 42	11 (11.00%) (Second/Poor)
Television 48	17 (17.00%) (Middle/Medium)
Mobile 89	29 (29.00%) (Fourth/Richer)
Fridge 14	36 (36.00%) (Highest/Richest)
Ŭ	Families.



AROGYA SWARAJ

People's Health in

People's Hand

Households with mobile phone: 29

Village Name: Fashitola (28) Total Families: 48

• Census 2024

Village Population			Under F	ive Child	
Total	Total Male Female Sex-ratio		Total	Sex-ratio	
213	108	105	972	12	500

Age group	0 to 5	5 to 14	15 to 45	45 to 60	Above 60
No. of individuals	12	39	111	30	21

- Population above 14(%): 162(76.06) Married (%) 100(61.73)
 Unmarried(%) 49(30.25)
- Family Planning Operations 36 (31.86%)
- <u>Literacy rate (%):</u> 76.38
 Literacy in Male (%): 81.82
 Literacy in Females (%): 71.00
- In Village 46(95.83%) family's main occupation is farming and 2(4.17%) families having no land or zero agricultural land.

Religion	Hindu	Muslim	Baudh	Other
Families	48	0	0	0
%	100.00	0.00	0.00	0.00

Total families own toilet: 34(70.83%)

Families who use toilet: 15(31.25%)

ST-NT: 48 (100.00	%)
SC: 0 (0.00%)	
OBC: 0 (0.00%)	
Other: 0 (0.00%)

• 37(77.08%) households have electricity.

Total

•	Drinking		Well	Handpump	Тар	Reservoir/other
	Water Source:	Households (multiple correct)	48	1	0	0
		%	100.00	2.08	0.00	0.00

Education	Male	Female
1 to 4	17	9
5 to 7	13	19
8 to 10	29	23
11 to 12	15	15
Above 12	7	5
Illiterate	18	29

99

<u>Caste</u>

100

- Families who use mosquito net (%): 9(18.75).
- Total mosquito nets in the village: 16
- In village total 164 Khat/Baaj are available and per family average is 3.
- Households who own Gotha/Cattle shed

Total	Inside	Outside
41	13	28

Ration Card	holders
Yellow 30	
Orange 9	
White 0	

25(52.08%) families have Ayushyaman Bharat and

0(0.00%) families have Mahatma Phule scheme card.

• Cooking Fuel

Fuel type Challah/Coal		LPG/Electric
Families	45	27
%	93.75	56.25

(multiple correct)

Livestock

There are total of 147 livestock in Village. (Cow, Buffalo, Chicken, dog, etc)

In Village 1 (2.08%) families don't have single livestock.

Number of families who	As per wealth index in village there are
own following assets	9 (18.75%) (Low/Poorest)
Two-wheeler 18	7 (14.58%) (Second/Poor)
Television 19	8 (16.67%) (Middle/Medium)
Mobile 36	9 (18.75%) (Fourth/Richer)
Fridge 3	15 (31.25%) (Highest/Richest)
	Families.



AROGYA SWARAJ

People's Health in

People's Hand

Village Name: Kanhalgaon (29) Total Families: 97

• Census 2024

Village Population			Under F	ive Child	
Total	Total Male Female Sex-ratio		Total	Sex-ratio	
435	225	210	933	30	1308

Age group	0 to 5	5 to 14	15 to 45	45 to 60	Above 60
No. of individuals	30	56	219	73	57

•	Population	above	14(%):	349(80.23)	Married	(%)	222(63.61)
		Unmar	ried(%)	96(27.51)			

- Family Planning Operations 27 (10.67%)
- Literacy rate (%): 80.45
 Literacy in Male (%): 87.68
 Literacy in Females (%): 72.54
- In Village 88(90.72%) family's main occupation is farming and 9(9.28%) families having no land or zero agricultural land.

Religion	Hindu	Muslim	Baudh	Other
Families	85	0	12	0
%	87.63	0.00	12.37	0.00

Total families own toilet: 35(36.08%)

Families who use toilet: 27(27.84%)

<u>Caste</u>
ST-NT: 84 (86.60%)
SC: 12 (12.37%)
OBC: 0 (0.00%)
Other: 1 (1.03%)

• 80(82.47%) households have electricity.

ſ

Water Source:Households (multiple correct)98950	•	Drinking		Well	Handpump	Тар	Reservoir/other
		Water Source:		9	8	95	0
% 9.28 8.25 97.94 0.00			%	9.28	8.25	97.94	0.00

Households with mobile phone: 60

Education Male Female 1 to 4 42 25 5 to 7 11 19 8 to 10 57 57 11 to 12 44 32 Above 12 23 15 Illiterate 26 53 Total 211 193

- Families who use mosquito net (%): 16(16.49).
- Total mosquito nets in the village: 39
- In village total 299 Khat/Baaj are available and per family average is 3.
- Households who own Gotha/Cattle shed

Total	Inside	Outside
56	5	51

Ration Card	holders
Yellow 68	
Orange 25	
White 1	

44(45.36%) families have Ayushyaman Bharat and

0(0.00%) families have Mahatma Phule scheme card.

• Cooking Fuel

Fuel type	Challah/Coal	LPG/Electric
Families	92	31
%	94.85	31.96

(multiple correct)

Livestock

There are total of 189 livestock in Village. (Cow, Buffalo, Chicken, dog, etc)

In Village 12 (12.37%) families don't have single livestock.

Number of families who	As per wealth index in village there are
own following assets	5 (5.15%) (Low/Poorest)
Two-wheeler 56	9 (9.28%) (Second/Poor)
Television 54	19 (19.59%) (Middle/Medium)
Mobile 91	21 (21.65%) (Fourth/Richer)
Fridge 15	43 (44.33%) (Highest/Richest)
	Families.



AROGYA SWARAJ

People's Health in

Households with mobile phone: 19

People's Hand

Village Name: Dusantola (30) Total Families: 35

• Census 2024

	Village	e Populatio	n	Under Fi	ive Child
Total	Male	Female	Sex-ratio	Total	Sex-ratio
158	86	72	837	14	750

Age group	0 to 5	5 to 14	15 to 45	45 to 60	Above 60
No. of individuals	14	17	73	33	21

- Population above 14(%): 127(80.38) Married (%) 82(64.57)
 Unmarried(%) 34(26.77)
- Family Planning Operations 9 (9.68%)
- <u>Literacy rate (%):</u> 77.08
 Literacy in Male (%): 83.33
 Literacy in Females (%): 69.70
- In Village 28(80.00%) family's main occupation is farming and 6(17.14%) families having no land or zero agricultural land.

Religion	Hindu	Muslim	Baudh	Other
Families	35	0	0	0
%	100.00	0.00	0.00	0.00

Total families own toilet: 7(20.00%)

Families who use toilet: 7(20.00%)

Education	Male	Female
1 to 4	17	4
5 to 7	11	8
8 to 10	21	16
11 to 12	9	9
Above 12	7	9
Illiterate	13	20
Total	78	66

Caste
ST-NT: 35 (100.00%)
SC: 0 (0.00%)
OBC: 0 (0.00%)
Other: 0 (0.00%)

• 26(74.29%) households have electricity.

Hausahalda	
Water Source:Households (multiple correct)2134	0
% 5.71 2.86 97.14	0.00

- Families who use mosquito net (%): 1(2.86).
- Total mosquito nets in the village: 8
- In village total 111 Khat/Baaj are available and per family average is 3.
- Households who own Gotha/Cattle shed

Total	Inside	Outside
28	2	26

Ration Card	holders
Yellow 25	
Orange 8	
White 0	

29(82.86%) families have Ayushyaman Bharat and

0(0.00%) families have Mahatma Phule scheme card.

• Cooking Fuel

Fuel type	Challah/Coal	LPG/Electric	
Families	35	7	
%	100.00	20.00	

(multiple correct)

Livestock

There are total of 121 livestock in Village. (Cow, Buffalo, Chicken, dog, etc)

In Village 1 (2.86%) families don't have single livestock.

Number of families who	As per wealth index in village there are
own following assets	2 (5.71%) (Low/Poorest)
Two-wheeler 14	7 (20.00%) (Second/Poor)
Television 16	6 (17.14%) (Middle/Medium)
Mobile 31	8 (22.86%) (Fourth/Richer)
Fridge 8	12 (34.29%) (Highest/Richest)
	Families.



AROGYA SWARAJ

People's Health in

People's Hand

Households with mobile phone: 23

Village Name: Mohli Tola (31) Total Families: 26

• Census 2024

Village Population			Under F	ive Child	
Total Male Female Sex-ratio		Total	Sex-ratio		
111	54	57	1056	10	1500

Age group	0 to 5	5 to 14	15 to 45	45 to 60	Above 60
No. of individuals	10	10	57	19	15

- Population above 14(%): 91(81.98) Married (%) 56(61.54)
 Unmarried(%) 27(29.67)
- Family Planning Operations 17 (26.56%)
- <u>Literacy rate (%):</u> 75.25
 Literacy in Male (%): 88.00
 Literacy in Females (%): 62.75
- In Village 17(65.38%) family's main occupation is farming and 7(26.92%) families having no land or zero agricultural land.

Religion	Hindu	Muslim	Baudh	Other
Families	26	0	0	0
%	100.00	0.00	0.00	0.00

Total families own toilet: 10(38.46%)

Families who use toilet: 9(34.62%)

Education	Male	Female	
1 to 4	8	4	
5 to 7	11	3	
8 to 10	15	11	
11 to 12	4	11	
Above 12	6	3	
Illiterate	6	19	
Total	50	51	

Caste
ST-NT: 26 (100.00%)
SC: 0 (0.00%) OBC: 0 (0.00%)
OBC: 0 (0.00%)
Other: 0 (0.00%)

• 25(96.15%) households have electricity.

• Drinkin	ng		Well	Handpump	Тар	Reservoir/other
Water	Source:	Households (multiple correct)	0	3	26	0
		%	0.00	11.54	100.00	0.00
		70	0.00	11.01	100100	0.00

- Families who use mosquito net (%): 3(11.54).
- Total mosquito nets in the village: 4
- In village total 94 Khat/Baaj are available and per family average is 4.
- Households who own Gotha/Cattle shed

Total	Inside	Outside
16	0	16

Ration Card	holders
Yellow 13	
Orange 9	
White 2	

17(65.38%) families have Ayushyaman Bharat and

0(0.00%) families have Mahatma Phule scheme card.

• Cooking Fuel

(multiple correct)

Fuel type	Challah/Coal	LPG/Electric
Families	26	13
%	100.00	50.00

Livestock

There are total of 50 livestock in Village. (Cow, Buffalo, Chicken, dog, etc)

In Village 6 (23.08%) families don't have single livestock.

Number of families who	As per wealth index in village there are
own following assets	2 (7.69%) (Low/Poorest)
Two-wheeler 9	5 (19.23%) (Second/Poor)
Television 10	7 (26.92%) (Middle/Medium)
Mobile 24	7 (26.92%) (Fourth/Richer)
Fridge 2	5 (19.23%) (Highest/Richest)
	Families.



AROGYA SWARAJ

People's Health in

People's Hand

Households with mobile phone: 26

Village Name: Bhurantola (32) Total Families: 42

• Census 2024

Village Population				Under Fi	ive Child
Total	Male	Female	Sex-ratio	Total	Sex-ratio
205	104	101	971	10	1000

Age group	0 to 5	5 to 14	15 to 45	45 to 60	Above 60
No. of individuals	10	25	111	35	24

•	Population	above	14(%):	170(82.93)	Married	(%)	110(64	.71)
		Unmar	ried(%)	48(28.24)			_ .	

- Family Planning Operations 33 (27.05%) ٠
- Literacy rate (%): 81.44 Literacy in Male (%): 89.90 Literacy in Females (%): 72.63
- In Village 42(100.00%) family's main occupation is farming and 5(11.90%) families having no land or zero agricultural land.

Religion	Hindu	Muslim	Baudh	Other
Families	42	0	0	0
%	100.00	0.00	0.00	0.00

Total families own toilet: 20(47.62%)

Families who use toilet: 19(45.24%)

<u>Caste</u>				
ST-NT: 42 (100.00%)				
SC: 0 (0.00%)				
OBC: 0 (0.00%)				
Other: 0 (0.00%)				

• 42(100.00%) households have electricity.

Illiterate

Total

•	Drinking		Well	Handpump	Тар	Reservoir/other
Water Source:	Households (multiple correct)	42	0	0	0	
		%	100.00	0.00	0.00	0.00
		70	100.00	0.00	0.00	0.00

Education	Male	Female
1 to 4	26	12
5 to 7	8	8
8 to 10	19	29
11 to 12	20	12
Above 12	16	8

10

99

26

95

- Families who use mosquito net (%): 42(100.00).
- Total mosquito nets in the village: 109
- In village total 147 Khat/Baaj are available and per family average is 4.
- Households who own Gotha/Cattle shed

Total	Inside	Outside
33	0	33

Ration Card	holders
Yellow 27	
Orange 15	
White 0	

32(76.19%) families have Ayushyaman Bharat and

0(0.00%) families have Mahatma Phule scheme card.

• Cooking Fuel

Fuel type	Challah/Coal	LPG/Electric
Families	40	27
%	95.24	64.29

(multiple correct)

Livestock

There are total of 153 livestock in Village. (Cow, Buffalo, Chicken, dog, etc)

In Village 0 (0.00%) families don't have single livestock.

As per wealth index in village there are
3 (7.14%) (Low/Poorest)
5 (11.90%) (Second/Poor)
9 (21.43%) (Middle/Medium)
12 (28.57%) (Fourth/Richer)
13 (30.95%) (Highest/Richest)
Families.



AROGYA SWARAJ

People's Health in

People's Hand

Households with mobile phone: 85

Village Name: Michgaon Bu (33) Total Families: 126

• Census 2024

Village Population			Under F	ive Child	
Total	Male	Female	Sex-ratio	Total	Sex-ratio
454	227	227	1000	30	1308

Age group	0 to 5	5 to 14	15 to 45	45 to 60	Above 60
No. of individuals	30	61	229	84	50

•	Population	above	14(%):	363(79.96)	Married	(%)	239(65.	84)
		Unmar	ried(%)	97(26.72)			— • •	

- Family Planning Operations 78 (29.32%)
- <u>Literacy rate (%):</u> 77.25
 Literacy in Male (%): 82.16
 Literacy in Females (%): 72.25
- In Village 107(84.92%) family's main occupation is farming and 19(15.08%) families having no land or zero agricultural land.

Religion	Hindu	Muslim	Baudh	Other
Families	126	0	0	0
%	100.00	0.00	0.00	0.00

Total families own toilet: 104(82.54%)

Families who use toilet: 104(82.54%)

Education	Male	Female
1 to 4	33	21
5 to 7	19	26
8 to 10	69	67
11 to 12	36	19
Above 12	18	18
Illiterate	38	58
Total	213	209

	<u>Caste</u>
ST	-NT: 123 (97.62%)
SC	C: 0 (0.00%)
OE	3C: 2 (1.59%)
Ot	her: 1 (0.79%)

• 111(88.10%) households have electricity.

			Well	Handpump	Тар	Reservoir/other
Water So	ource:	Households (multiple correct)	1	0	126	0
		%	0.79	0.00	100.00	0.00

- Families who use mosquito net (%): 124(98.41).
- Total mosquito nets in the village: 270
- In village total 349 Khat/Baaj are available and per family average is 3.
- Households who own Gotha/Cattle shed

Total	Inside	Outside
84	0	84

Ration Card holders	
Yellow 82	
Orange 40	
White 0	

122(96.83%) families have Ayushyaman Bharat and

0(0.00%) families have Mahatma Phule scheme card.

• Cooking Fuel

Fuel type	Challah/Coal	LPG/Electric
Families	118	58
%	93.65	46.03

(multiple correct)

Livestock

There are total of 279 livestock in Village. (Cow, Buffalo, Chicken, dog, etc)

In Village 19 (15.08%) families don't have single livestock.

Number of families who	As per wealth index in village there are
own following assets	10 (7.94%) (Low/Poorest)
Two-wheeler 59	11 (8.73%) (Second/Poor)
Television 52	27 (21.43%) (Middle/Medium)
Mobile 104	31 (24.60%) (Fourth/Richer)
Fridge 12	47 (37.30%) (Highest/Richest)
	Families.



AROGYA SWARAJ

People's Health in

People's Hand

Households with mobile phone: 30

Village Name: Gujanwadi (34) Total Families: 68

• Census 2024

Village Population			Under F	ive Child	
Total	Male	Female	Sex-ratio	Total	Sex-ratio
294	141	153	1085	18	1250

Age group	0 to 5	5 to 14	15 to 45	45 to 60	Above 60
No. of individuals	18	33	149	61	33

•	Population	above	14(%):	243(82.65)	Married	(%)	162(66.67)
		Unmar	ried(%)	59(24.28)			

- Family Planning Operations 35 (19.02%)
- Literacy rate (%): 69.45
 Literacy in Male (%): 78.20
 Literacy in Females (%): 61.27
- In Village 42(61.76%) family's main occupation is farming and 26(38.24%) families having no land or zero agricultural land.

Religion	Hindu	Muslim	Baudh	Other
Families	62	0	6	0
%	91.18	0.00	8.82	0.00

Total families own toilet: 1(1.47%)

Families who use toilet: 1(1.47%)

Education	Male	Female
1 to 4	19	15
5 to 7	14	13
8 to 10	37	30
11 to 12	25	22
Above 12	9	7
Illiterate	29	55
Total	133	142

Caste	
ST-NT: 61 (89.71%)	
SC: 6 (8.82%) OBC: 0 (0.00%)	
OBC: 0 (0.00%)	
Other: 1 (1.47%)	

• 50(73.53%) households have electricity.

• Drinking		Well	Handpump	Тар	Reservoir/other
Water Source:	Households (multiple correct)	14	1	55	1
	%	20.59	1.47	80.88	1.47

- Families who use mosquito net (%): 6(8.82).
- Total mosquito nets in the village: 8
- In village total 224 Khat/Baaj are available and per family average is 3.
- Households who own Gotha/Cattle shed

Total	Inside	Outside
43	7	36

Ration Card	holders
Yellow 49	
Orange 19	
White 0	

39(57.35%) families have Ayushyaman Bharat and

0(0.00%) families have Mahatma Phule scheme card.

• Cooking Fuel

	Itiple correct)
--	-----------------

Fuel type Challah/Coal		LPG/Electric
Families	67	2
%	98.53	2.94

Livestock

There are total of 145 livestock in Village. (Cow, Buffalo, Chicken, dog, etc)

In Village 12 (17.65%) families don't have single livestock.

Number of families who	As per wealth index in village there are
own following assets	37 (54.41%) (Low/Poorest)
Two-wheeler 28	17 (25.00%) (Second/Poor)
Television 10	11 (16.18%) (Middle/Medium)
Mobile 33	3 (4.41%) (Fourth/Richer)
Fridge 0	0 (0.00%) (Highest/Richest)
	Families.



AROGYA SWARAJ

People's Health in

People's Hand

Households with mobile phone: 38

Village Name: Masargata (35) Total Families: 41

• Census 2024

Village Population				Under F	ive Child
Total	Male	Female	Sex-ratio	Total	Sex-ratio
189	85	104	1224	12	714

Age group	0 to 5	5 to 14	15 to 45	45 to 60	Above 60
No. of individuals	12	26	92	36	23

•	Population	above	14(%):	151(79.89)	Married	(%)	95(62	.91)
		Unmai	rried(%)	39(25.83)				

- Family Planning Operations 32 (28.57%)
- Literacy rate (%): 77.84
 Literacy in Male (%): 85.90
 Literacy in Females (%): 71.43
- In Village 41(100.00%) family's main occupation is farming and 0(0.00%) families having no land or zero agricultural land.

Religion	Hindu	Muslim	Baudh	Other
Families	41	0	0	0
%	100.00	0.00	0.00	0.00

Total families own toilet: 35(85.37%)

Families who use toilet: 35(85.37%)

Education	Male	Female
1 to 4	8	11
5 to 7	8	18
8 to 10	26	17
11 to 12	15	10
Above 12	9	13
Illiterate	11	28
Total	78	98

Caste			
ST-NT: 41 (100.00%)			
SC: 0 (0.00%) OBC: 0 (0.00%)			
OBC: 0 (0.00%)			
Other: 0 (0.00%)			

• 37(90.24%) households have electricity.

•	Drinking		Well	Handpump	Тар	Reservoir/other
	Water Source:	Households (multiple correct)	23	17	1	0
		%	56.10	41.46	2.44	0.00

- Families who use mosquito net (%): 40(97.56).
- Total mosquito nets in the village: 105
- In village total 149 Khat/Baaj are available and per family average is 4.
- Households who own Gotha/Cattle shed

Total	Inside	Outside
17	0	17

Ration Card	holders
Yellow 29	
Orange 9	
White 0	

39(95.12%) families have Ayushyaman Bharat and

0(0.00%) families have Mahatma Phule scheme card.

• Cooking Fuel

Fuel type	Challah/Coal	LPG/Electric
Families	18	31
%	43.90	75.61

(multiple correct)

Livestock

There are total of 93 livestock in Village. (Cow, Buffalo, Chicken, dog, etc)

In Village 6 (14.63%) families don't have single livestock.

Number of families who	As per wealth index in village there are
own following assets	2 (4.88%) (Low/Poorest)
Two-wheeler 27	1 (2.44%) (Second/Poor)
Television 26	4 (9.76%) (Middle/Medium)
Mobile 40	15 (36.59%) (Fourth/Richer)
Fridge 15	19 (46.34%) (Highest/Richest)
Ŭ	Families.



AROGYA SWARAJ

People's Health in

People's Hand

Households with mobile phone: 54

Village Name: Bori (36) Total Families: 71

• Census 2024

Village Population			Under Fi	ive Child	
Total	Male	Female	Sex-ratio	Total	Sex-ratio
320	151	169	1119	24	1000

Age group	0 to 5	5 to 14	15 to 45	45 to 60	Above 60
No. of individuals	24	52	154	51	39

- Population above 14(%): 244(76.25) Married (%) 172(70.49)
 Unmarried(%) 51(20.90)
- Family Planning Operations 66 (34.20%)
- Literacy rate (%): 87.07
 Literacy in Male (%): 97.84
 Literacy in Females (%): 77.42
- In Village 57(80.28%) family's main occupation is farming and 15(21.13%) families having no land or zero agricultural land.

Religion	Hindu	Muslim	Baudh	Other
Families	71	0	0	0
%	100.00	0.00	0.00	0.00

Total families own toilet: 62(87.32%)

Families who use toilet: 61(85.92%)

		1
Education	Male	Female
1 to 4	32	32
5 to 7	19	12
8 to 10	46	40
11 to 12	24	23
Above 12	15	13
Illiterate	3	35
Total	139	155

Caste	
ST-NT: 71 (100.00%)	
SC: 0 (0.00%) OBC: 0 (0.00%)	
OBC: 0 (0.00%)	
Other: 0 (0.00%)	

^{• 67(94.37%)} households have electricity.

•	Drinking		Well	Handpump	Тар	Reservoir/other
	Water Source:	Households (multiple correct)	16	47	65	0
		%	22.54	66.20	91.55	0.00

- Families who use mosquito net (%): 58(81.69).
- Total mosquito nets in the village: 126
- In village total 218 Khat/Baaj are available and per family average is 3.
- Households who own Gotha/Cattle shed

Total	Inside	Outside
41	1	40

Ration	Card	holders
Yellow	45	
Orange	24	
White	0	

51(71.83%) families have Ayushyaman Bharat and

0(0.00%) families have Mahatma Phule scheme card.

• Cooking Fuel

Fuel type	Challah/Coal	LPG/Electric
Families	62	58
%	87.32	81.69

(multiple correct)

Livestock

There are total of 133 livestock in Village. (Cow, Buffalo, Chicken, dog, etc)

In Village 19 (26.76%) families don't have single livestock.

Number of families who	As per wealth index in village there are
own following assets	2 (2.82%) (Low/Poorest)
Two-wheeler 42	1 (1.41%) (Second/Poor)
Television 25	18 (25.35%) (Middle/Medium)
Mobile 68	20 (28.17%) (Fourth/Richer)
Fridge 13	30 (42.25%) (Highest/Richest)
	Families.



AROGYA SWARAJ

People's Health in

People's Hand

Village Name: Nimnawada (37) Total Families: 55

• Census 2024

Village Population			Under Fi	ive Child	
Total	Total Male Female Sex-ratio		Total	Sex-ratio	
276	134	142	1060	26	857

Age group	0 to 5	5 to 14	15 to 45	45 to 60	Above 60
No. of individuals	26	44	137	38	31

•	Population	above	14(%):	206(74.64)	Married	(%)	132(64.0)8)
		Unmar	ried(%)	53(25.73)				

- Family Planning Operations 45 (29.41%) ٠
- Literacy rate (%): 84.00 Literacy in Male (%): 91.67 Literacy in Females (%): 76.92
- In Village 52(94.55%) family's main occupation is farming and 1(1.82%) families having no land or zero agricultural land.

Religion	Hindu	Muslim	Baudh	Other
Families	55	0	0	0
%	100.00	0.00	0.00	0.00

Total families own toilet: 45(81.82%)

Families who use toilet: 42(76.36%)

<u>Caste</u>
ST-NT: 55 (100.00%)
SC: 0 (0.00%)
OBC: 0 (0.00%)
Other: 0 (0.00%)

• 47(85.45%) households have electricity.

•	Drinking		Well	Handpump	Тар	Reservoir/other
	Water Source:	Households (multiple correct)	1	54	54	0
		%	1.82	98.18	98.18	0.00

Households with mobile phone: 41

Education	Male	Female
1 to 4	21	22
5 to 7	10	14
8 to 10	35	41
11 to 12	37	15
Above 12	7	8
Illiterate	10	30
Total	120	130

- Families who use mosquito net (%): 38(69.09).
- Total mosquito nets in the village: 91
- In village total 195 Khat/Baaj are available and per family average is 4.
- Households who own Gotha/Cattle shed

Total	Inside	Outside
45	1	44

Ration Card	holders
Yellow 38	
Orange 15	
White 1	

33(60.00%) families have Ayushyaman Bharat and

0(0.00%) families have Mahatma Phule scheme card.

• Cooking Fuel

Fuel type	Challah/Coal	LPG/Electric
Families	54	44
%	98.18	80.00

(multiple correct)

Livestock

There are total of 162 livestock in Village. (Cow, Buffalo, Chicken, dog, etc)

In Village 3 (5.45%) families don't have single livestock.

Number of families who	As per wealth index in village there are
own following assets	2 (3.64%) (Low/Poorest)
Two-wheeler 30	7 (12.73%) (Second/Poor)
Television 27	5 (9.09%) (Middle/Medium)
Mobile 51	21 (38.18%) (Fourth/Richer)
Fridge 6	20 (36.36%) (Highest/Richest)
	Families.



AROGYA SWARAJ

People's Health in

People's Hand

Village Name: Michtola (38) Total Families: 17

• Census 2024

Village Population			Under F	ive Child	
Total	Total Male Female Sex-ratio		Total	Sex-ratio	
62	32	30	938	3	2000

Age group	0 to 5	5 to 14	15 to 45	45 to 60	Above 60
No. of individuals	3	6	41	8	4

- Population above 14(%): 53(85.48) Married (%) 36(67.92)
 Unmarried(%) 13(24.53)
- Family Planning Operations 14 (35.00%)
- <u>Literacy rate (%):</u> 81.36
 Literacy in Male (%): 87.10
 Literacy in Females (%): 75.00
- In Village 9(52.94%) family's main occupation is farming and 6(35.29%) families having no land or zero agricultural land.

Religion	Hindu	Muslim	Baudh	Other
Families	17	0	0	0
%	100.00	0.00	0.00	0.00

Total families own toilet: 4(23.53%)

Families who use toilet: 2(11.76%)

Education	Male	Female
1 to 4	1	2
5 to 7	5	6
8 to 10	13	10
11 to 12	5	1
Above 12	3	2
Illiterate	4	7
Total	31	28

Caste
ST-NT: 17 (100.00%)
SC: 0 (0.00%)
OBC: 0 (0.00%)
Other: 0 (0.00%)

• 11(64.71%) households have electricity.

• Dri	nking		Well	Handpump	Тар	Reservoir/other
Water Source:	Households (multiple correct)	15	2	0	0	
		%	88.24	11.76	0.00	0.00

Households with mobile phone: 11

- Families who use mosquito net (%): 5(29.41).
- Total mosquito nets in the village: 14
- In village total 47 Khat/Baaj are available and per family average is 3.
- Households who own Gotha/Cattle shed

Total	Inside	Outside
8	0	8

Ration Card holders
Yellow 1
Orange 15
White 0

10(58.82%) families have Ayushyaman Bharat and

0(0.00%) families have Mahatma Phule scheme card.

• Cooking Fuel

(multiple	correct)
-----------	----------

Fuel type	Challah/Coal	LPG/Electric
Families	17 5	
%	100.00	29.41

Livestock

There are total of 37 livestock in Village. (Cow, Buffalo, Chicken, dog, etc)

In Village 1 (5.88%) families don't have single livestock.

Number of families who	As per wealth index in village there are
own following assets	6 (35.29%) (Low/Poorest)
Two-wheeler 9	2 (11.76%) (Second/Poor)
Television 6	4 (23.53%) (Middle/Medium)
Mobile 12	2 (11.76%) (Fourth/Richer)
Fridge 2	3 (17.65%) (Highest/Richest)
	Families.



AROGYA SWARAJ

People's Health in

People's Hand

Households with mobile phone: 8

Village Name: Salaaitola (39) Total Families: 10

• Census 2024

Village Population			Under F	ive Child	
Total Male Female Sex-ratio				Total	Sex-ratio
40	19	21	1105	3	0

Age group	0 to 5	5 to 14	15 to 45	45 to 60	Above 60
No. of individuals	3	4	25	5	3

- Population above 14(%): 33(82.50) Married (%) 15(45.45)
 Unmarried(%) 14(42.42)
- Family Planning Operations 10 (52.63%)
- <u>Literacy rate (%):</u> 70.27
 Literacy in Male (%): 87.50
 Literacy in Females (%): 57.14
- In Village 7(70.00%) family's main occupation is farming and 3(30.00%) families having no land or zero agricultural land.

Religion	Hindu	Muslim	Baudh	Other
Families	10	0	0	0
%	100.00	0.00	0.00	0.00

Total families own toilet: 5(50.00%)

Families who use toilet: 0(0.00%)

Education	Male	Female
1 to 4	1	1
5 to 7	3	4
8 to 10	7	5
11 to 12	2	1
Above 12	1	1
Illiterate	2	9
Total	16	21

Caste
ST-NT: 10 (100.00%)
SC: 0 (0.00%) OBC: 0 (0.00%)
OBC: 0 (0.00%)
Other: 0 (0.00%)

6(60.00%) households have electricity.

•	Drinking		Well	Handpump	Тар	Reservoir/other
	Water Source:	Households (multiple correct)	10	0	2	0
		%	100.00	0.00	20.00	0.00

- Families who use mosquito net (%): 1(10.00).
- Total mosquito nets in the village: 3
- In village total 27 Khat/Baaj are available and per family average is 3.
- Households who own Gotha/Cattle shed

Total	Inside	Outside
7	1	6

Ration Card	holders
Yellow 6	
Orange 3	
White 0	

4(40.00%) families have Ayushyaman Bharat and

0(0.00%) families have Mahatma Phule scheme card.

• Cooking Fuel

Fuel type	Challah/Coal	LPG/Electric
Families	10	5
%	100.00	50.00

(multiple correct)

Livestock

There are total of 36 livestock in Village. (Cow, Buffalo, Chicken, dog, etc)

In Village 1 (10.00%) families don't have single livestock.

Number of families who	As per wealth index in village there are
own following assets	2 (20.00%) (Low/Poorest)
Two-wheeler 4	3 (30.00%) (Second/Poor)
Television 4	1 (10.00%) (Middle/Medium)
Mobile 10	2 (20.00%) (Fourth/Richer)
Fridge 1	2 (20.00%) (Highest/Richest)
	Families.



AROGYA SWARAJ

People's Health in

Households with mobile phone: 12

People's Hand

Village Name: Singapur (40) Total Families: 15

• Census 2024

Village Population			Under F	ive Child	
Total	Male	Female	Sex-ratio	Total	Sex-ratio
74	36	38	1056	5	4000

Age group	0 to 5	5 to 14	15 to 45	45 to 60	Above 60
No. of individuals	5	15	35	11	8

- Population above 14(%): 54(72.97) Married (%) 36(66.67)
 Unmarried(%) 14(25.93)
- Family Planning Operations 8 (20.00%)
- <u>Literacy rate (%):</u> 73.91
 Literacy in Male (%): 74.29
 Literacy in Females (%): 73.53
- In Village 9(60.00%) family's main occupation is farming and 6(40.00%) families having no land or zero agricultural land.

Religion	Hindu	Muslim	Baudh	Other
Families	15	0	0	0
%	100.00	0.00	0.00	0.00

Total families own toilet: 0(0.00%)

Families who use toilet: 0(0.00%)

Education	Male	Female
1 to 4	7	5
5 to 7	5	6
8 to 10	6	9
11 to 12	7	4
Above 12	1	1
Illiterate	9	9
Total	35	34

Caste
ST-NT: 11 (73.33%)
SC: 0 (0.00%)
OBC: 4 (26.67%)
Other: 0 (0.00%)

• 12(80.00%) households have electricity.

Water Source:Households (multiple correct)00141	Drinking		Well	Handpump	Тар	Reservoir/other
	Water Source:		0	0	14	1
% 0.00 0.00 93.33 6.67		%	0.00	0.00	93.33	6.67

- Families who use mosquito net (%): 0(0.00).
- Total mosquito nets in the village: 0
- In village total 41 Khat/Baaj are available and per family average is 3.
- Households who own Gotha/Cattle shed

Total	Inside	Outside
10	1	9

Ration C	ard	holders
Yellow 1	1	
Orange	4	
White 0		

9(60.00%) families have Ayushyaman Bharat and

0(0.00%) families have Mahatma Phule scheme card.

• Cooking Fuel

(multiple correct)

Fuel type	Challah/Coal	LPG/Electric	
Families	15	0	
%	100.00	0.00	

Livestock

There are total of 37 livestock in Village. (Cow, Buffalo, Chicken, dog, etc)

In Village 2 (13.33%) families don't have single livestock.

Number of families who	As per wealth index in village there are
own following assets	8 (53.33%) (Low/Poorest)
Two-wheeler 4	5 (33.33%) (Second/Poor)
Television 4	2 (13.33%) (Middle/Medium)
Mobile 13	0 (0.00%) (Fourth/Richer)
Fridge 0	0 (0.00%) (Highest/Richest)
_	Families.



AROGYA SWARAJ

People's Health in

Households with mobile phone: 75

People's Hand

Village Name: Kakadyeli (41) Total Families: 99

• Census 2024

	Village	Under Fi	ive Child		
Total	Male	Female	Sex-ratio	Total	Sex-ratio
429	203	226	1113	26	1167

Age group	0 to 5	5 to 14	15 to 45	45 to 60	Above 60
No. of individuals	26	58	223	65	57

•	Population	above	14(%):	345(80.42)	Married	(%)	228(66.	09)
		Unmar	ried(%)	91(26.38)				

- Family Planning Operations 40 (15.75%)
- Literacy rate (%): 78.36
 Literacy in Male (%): 88.48
 Literacy in Females (%): 69.19
- In Village 86(86.87%) family's main occupation is farming and 13(13.13%) families having no land or zero agricultural land.

Religion	Hindu	Muslim	Baudh	Other
Families	99	0	0	0
%	100.00	0.00	0.00	0.00

Total families own toilet: 41(41.41%)

Families who use toilet: 38(38.38%)

Education	Male	Female
1 to 4	45	32
5 to 7	19	22
8 to 10	53	45
11 to 12	42	34
Above 12	10	13
Illiterate	22	65
Total	191	211

Caste
ST-NT: 99 (100.00%)
SC: 0 (0.00%) OBC: 0 (0.00%)
OBC: 0 (0.00%)
Other: 0 (0.00%)

^{• 82(82.83%)} households have electricity.

Water Source:Households (multiple correct)351680	•	Drinking		Well	Handpump	Тар	Reservoir/other
		Water Source:		35	1	68	0
% 35.35 1.01 68.69 0.00			%	35.35	1.01	68.69	0.00

- Families who use mosquito net (%): 57(57.58).
- Total mosquito nets in the village: 120
- In village total 323 Khat/Baaj are available and per family average is 3.
- Households who own Gotha/Cattle shed

Total	Inside	Outside
67	0	67

Ration Card holders	
Yellow 77	
Orange 16	
White 0	

52(52.53%) families have Ayushyaman Bharat and

0(0.00%) families have Mahatma Phule scheme card.

• Cooking Fuel

(multiple correct)

Fuel type	Challah/Coal	LPG/Electric
Families	92	40
%	92.93	40.40

Livestock

There are total of 283 livestock in Village. (Cow, Buffalo, Chicken, dog, etc)

In Village 5 (5.05%) families don't have single livestock.

Number of families who	As per wealth index in village there are
own following assets	20 (20.20%) (Low/Poorest)
Two-wheeler 43	22 (22.22%) (Second/Poor)
Television 37	20 (20.20%) (Middle/Medium)
Mobile 87	25 (25.25%) (Fourth/Richer)
Fridge 4	12 (12.12%) (Highest/Richest)
	Families.



AROGYA SWARAJ

People's Health in

People's Hand

Households with mobile phone: 147

Village Name: Lekha (42) Total Families: 179

• Census 2024

Religion

Families

%

	Village	Under F	ive Child		
Total	Male	Female	Sex-ratio	Total	Sex-ratio
745	394	351	891	34	889

Age group	0 to 5	5 to 14	15 to 45	45 to 60	Above 60
No. of individuals	34	114	375	122	100

•	Population	above	14(%):	597(80.13)	Married	(%)	386(64.66)	
		Unmar	ried(%)	158(26.47)			—	

- Family Planning Operations 154 (35.08%) ٠
- Literacy rate (%): 79.10 Literacy in Male (%): 87.77 Literacy in Females (%): 69.28

Hindu

178

99.44

 In Village 114(63.69%) family's occupation is farming and 65(3 having no land or zero agricult

Muslim

<i>i</i> 's main		I	lliterate	46
(36.31%) families			Fotal	376
ultural lar	ıd.			
		1		Caste
Baudh	Other		ST-NT: 8	26 (18 DA
1	0		51-INT. C	0 (40.04

<u>Caste</u>
ST-NT: 86 (48.04%)
SC: 1 (0.56%)
OBC: 92 (51.40%)
Other: 0 (0.00%)

• 168(93.85%) households have electricity.

Drinking		Well	Handpump	Тар	Reservoir/other
Water Source:	Households (multiple correct)	155	12	26	0
	%	86.59	6.70	14.53	0.00

Education Male Female 1 to 4 74 38 5 to 7 54 34 8 to 10 108 67 11 to 12 62 53 Above 12 32 38 102 332

0 0.00 0.56 0.00

Total families own toilet: 109(60.89%) Families who use toilet: 106(59.22%)

- Families who use mosquito net (%): 79(44.13).
- Total mosquito nets in the village: 175
- In village total 570 Khat/Baaj are available and per family average is 3.
- Households who own Gotha/Cattle shed

Total	Inside	Outside
67	38	29

Ration Card	holders
Yellow 107	
Orange 71	
White 0	

136(75.98%) families have Ayushyaman Bharat and

0(0.00%) families have Mahatma Phule scheme card.

• Cooking Fuel

Fuel type	Challah/Coal	LPG/Electric
Families	157	93
%	87.71	51.96

(multiple correct)

Livestock

There are total of 273 livestock in Village. (Cow, Buffalo, Chicken, dog, etc)

In Village 55 (30.73%) families don't have single livestock.

Number of families who	As per wealth index in village there are
own following assets	12 (6.70%) (Low/Poorest)
Two-wheeler 82	27 (15.08%) (Second/Poor)
Television 92	41 (22.91%) (Middle/Medium)
Mobile 159	67 (37.43%) (Fourth/Richer)
Fridge 15	32 (17.88%) (Highest/Richest)
Ŭ	Families.



AROGYA SWARAJ

People's Health in

Households with mobile phone: 116

People's Hand

Village Name: Dudhamala (43) Total Families: 213

• Census 2024

Village Population				Under F	ive Child
Total	Male	Female	Sex-ratio	Total	Sex-ratio
805	395	410	1038	46	1190

Age group	0 to 5	5 to 14	15 to 45	45 to 60	Above 60
No. of individuals	46	125	369	150	115

•	Population	above	14(%):	634(78.76)	Married	(%)	431(67.98)
		Unmar	ried(%)	132(20.82)				

- Family Planning Operations 154 (30.68%)
- Literacy rate (%): 79.84
 Literacy in Male (%): 87.70
 Literacy in Females (%): 72.21
- In Village 144(67.61%) family's main occupation is farming and 68(31.92%) families having no land or zero agricultural land.

Religion	Hindu	Muslim	Baudh	Other
Families	201	1	11	0
%	94.37	0.47	5.16	0.00

Total families own toilet: 159(74.65%)

Families who use toilet: 151(70.89%)

Education	Male	Female
1 to 4	79	57
5 to 7	34	30
8 to 10	92	95
11 to 12	76	61
Above 12	47	35
Illiterate	46	107
Total	374	385

Caste
ST-NT: 58 (27.23%)
SC: 15 (7.04%)
OBC: 137 (64.32%)
Other: 3 (1.41%)

• 206(96.71%) households have electricity.

Drinking		Well	Handpump	Тар	Reservoir/other
Water Source:	Households (multiple correct)	209	0	7	0
	%	98.12	0.00	3.29	0.00

- Families who use mosquito net (%): 47(22.07).
- Total mosquito nets in the village: 102
- In village total 662 Khat/Baaj are available and per family average is 3.
- Households who own Gotha/Cattle shed

Total	Inside	Outside
83	3	80

Ration Card I	holders
Yellow 118	
Orange 69	
White 0	

172(80.75%) families have Ayushyaman Bharat and

3(1.41%) families have Mahatma Phule scheme card.

• Cooking Fuel

(multiple	correct)	

Fuel type	Challah/Coal	LPG/Electric
Families	149	127
%	69.95	59.62

Livestock

There are total of 263 livestock in Village. (Cow, Buffalo, Chicken, dog, etc)

In Village 92 (43.19%) families don't have single livestock.

Number of families who	As per wealth index in village there are
own following assets	13 (6.10%) (Low/Poorest)
Two-wheeler 98	18 (8.45%) (Second/Poor)
Television 117	46 (21.60%) (Middle/Medium)
Mobile 172	64 (30.05%) (Fourth/Richer)
Fridge 30	72 (33.80%) (Highest/Richest)
	Families.



AROGYA SWARAJ

People's Health in

People's Hand

Households with mobile phone: 135

Village Name: Rajoli (44) Total Families: 168

• Census 2024

Village Population				Under Fi	ive Child
Total	Male	Female	Sex-ratio	Total	Sex-ratio
702	354	348	983	57	1192

Age group	0 to 5	5 to 14	15 to 45	45 to 60	Above 60
No. of individuals	57	96	330	114	105

•	Population	above	14(%):	549(78.21)	Married	(%)	387(70	.49)
		Unmar	ried(%)	118(21.49)				

- Family Planning Operations 121 (28.07%)
- Literacy rate (%): 78.14
 Literacy in Male (%): 85.98
 Literacy in Females (%): 70.03
- In Village 133(79.17%) family's main occupation is farming and 37(22.02%) families having no land or zero agricultural land.

Religion	Hindu	Muslim	Baudh	Other
Families	166	0	2	0
%	98.81	0.00	1.19	0.00

Total families own toilet: 109(64.88%)

Families who use toilet: 105(62.50%)

Ulai		520	51
	<u>C</u>	aste	
ST-NT: 2	2 ((13.10%))
SC: 2	(1. ⁻	19%)	
OBC:	144	(85.71	%)
Other:	0	(0.00%)

• 161(95.83%) households have electricity.

•	Drinking		Well	Handpump	Тар	Reservoir/other
Water Source:	Households (multiple correct)	168	0	1	0	
		%	100.00	0.00	0.60	0.00

ation	Male	Female
0.49)		
114	1	05

Education	Male	Female
1 to 4	70	49
5 to 7	44	34
8 to 10	94	71
11 to 12	44	48
Above 12	30	20
Illiterate	46	95
Total	328	317
	-	

- Families who use mosquito net (%): 100(59.52).
- Total mosquito nets in the village: 240
- In village total 519 Khat/Baaj are available and per family average is 3.
- Households who own Gotha/Cattle shed

Total	Inside	Outside
110	77	33

Ration Card	holders
Yellow 109	
Orange 56	
White 0	

104(61.90%) families have Ayushyaman Bharat and

0(0.00%) families have Mahatma Phule scheme card.

• Cooking Fuel

	0	
(multiple	correct)	

Fuel type	Challah/Coal	LPG/Electric
Families	147	137
%	87.50	81.55

Livestock

There are total of 358 livestock in Village. (Cow, Buffalo, Chicken, dog, etc)

In Village 28 (16.67%) families don't have single livestock.

Number of families who	As per wealth index in village there are
own following assets	2 (1.19%) (Low/Poorest)
Two-wheeler 106	11 (6.55%) (Second/Poor)
Television 87	34 (20.24%) (Middle/Medium)
Mobile 141	56 (33.33%) (Fourth/Richer)
Fridge 17	65 (38.69%) (Highest/Richest)
	Families.



AROGYA SWARAJ

People's Health in

People's Hand

Village Name: Mohli (45) Total Families: 383

• Census 2024

	Village	e Populatio	Under F	ive Child	
Total	Male	Female	Sex-ratio	Total	Sex-ratio
1383	680	703	1034	95	900

Age group	0 to 5	5 to 14	15 to 45	45 to 60	Above 60
No. of individuals	95	177	652	267	192

•	Population	above	14(%):	1111(80.33)	Married	(%)	707(63.6	64)	
		Unmar	ried(%)	267(24.03)		Γ			

- Family Planning Operations 271 (32.11%)
- Literacy rate (%): 79.08
 Literacy in Male (%): 88.08
 Literacy in Females (%): 70.47
- In Village 287(74.93%) family's main occupation is farming and 94(24.54%) families having no land or zero agricultural land.

Religion	Hindu	Muslim	Baudh	Other
Families	338	0	45	0
%	88.25	0.00	11.75	0.00

Total families own toilet: 290(75.72%)

Families who use toilet: 281(73.37%)

<u>Caste</u>			
ST-NT: 221 (57.70%)			
SC: 47 (12.27%)			
OBC: 110 (28.72%)			
Other: 5 (1.31%)			

• 361(94.26%) households have electricity.

•	Drinking		Well	Handpump	Тар	Reservoir/other
	Water Source:	Households (multiple correct)	108	146	158	3
		%	28.20	38.12	41.25	0.78

Households with mobile phone: 308

Education	Male	Female
1 to 4	97	79
5 to 7	91	66
8 to 10	141	147
11 to 12	162	109
Above 12	63	61
Illiterate	75	194
Total	629	657

- Families who use mosquito net (%): 128(33.42).
- Total mosquito nets in the village: 238
- In village total 1038 Khat/Baaj are available and per family average is 3.
- Households who own Gotha/Cattle shed

Total	Inside	Outside
141	3	138

Ration Card holders
Yellow 173
Orange 177
White 1

269(70.23%) families have Ayushyaman Bharat and

0(0.00%) families have Mahatma Phule scheme card.

• Cooking Fuel

Fuel type	Challah/Coal	LPG/Electric
Families	325	265
%	84.86	69.19

Livestock

There are total of 499 livestock in Village. (Cow, Buffalo, Chicken, dog, etc)

In Village 148 (38.64%) families don't have single livestock.

Number of families who	As per wealth index in village there are
own following assets	19 (4.96%) (Low/Poorest)
Two-wheeler 158	32 (8.36%) (Second/Poor)
Television 188	67 (17.49%) (Middle/Medium)
Mobile 334	107 (27.94%) (Fourth/Richer)
Fridge 61	158 (41.25%) (Highest/Richest)
	Families.



AROGYA SWARAJ

People's Health in

People's Hand

Village Name: Michgaon Khu (46) Total Families: 108

• Census 2024

Village Population			Under F	ive Child	
Total	Male	Female	Sex-ratio	Total	Sex-ratio
352	179	173	966	33	650

Age group	0 to 5	5 to 14	15 to 45	45 to 60	Above 60
No. of individuals	33	38	187	54	40

- Population above 14(%): 281(79.83) Married (%) 169(60.14)
 Unmarried(%) 73(25.98)
- Family Planning Operations 45 (21.63%)
- <u>Literacy rate (%):</u> 83.39
 Literacy in Male (%): 91.82
 Literacy in Females (%): 75.00
- In Village 77(71.30%) family's main occupation is farming and 31(28.70%) families having no land or zero agricultural land.

Religion	Hindu	Muslim	Baudh	Other
Families	107	1	0	0
%	99.07	0.93	0.00	0.00

Total families own toilet: 71(65.74%)

Families who use toilet: 71(65.74%)

<u>Caste</u>
ST-NT: 102 (94.44%)
SC: 0 (0.00%)
OBC: 5 (4.63%)
Other: 1 (0.93%)

• 104(96.30%) households have electricity.

Drinking		Well	Handpump	Тар	Reservoir/other
Water Source:	Households (multiple correct)	6	0	107	0
	%	5.56	0.00	99.07	0.00

mobile phone: 74

Households with

Education	Male	Female
1 to 4	27	30
5 to 7	16	15
8 to 10	56	35
11 to 12	32	32
Above 12	15	8
Illiterate	13	40
Total	159	160

- Families who use mosquito net (%): 33(30.56).
- Total mosquito nets in the village: 50
- In village total 245 Khat/Baaj are available and per family average is 2.
- Households who own Gotha/Cattle shed

Total	Inside	Outside
55	0	55

Ration Card holders	
Yellow 53	
Orange 42	
White 0	

105(97.22%) families have Ayushyaman Bharat and

0(0.00%) families have Mahatma Phule scheme card.

• Cooking Fuel

Fuel type	Challah/Coal	LPG/Electric	
Families	107	72	
%	99.07	66.67	

(multiple correct)

Livestock

There are total of 186 livestock in Village. (Cow, Buffalo, Chicken, dog, etc)

In Village 36 (33.33%) families don't have single livestock.

5 (4.63%) (Low/Poorest)
6 (5.56%) (Second/Poor)
22 (20.37%) (Middle/Medium)
33 (30.56%) (Fourth/Richer)
42 (38.89%) (Highest/Richest)
Families.



AROGYA SWARAJ

People's Health in

People's Hand

Village Name: Nimgaon (47) Total Families: 339

• Census 2024

Village Population				Under Fi	ive Child
Total	Male	Female	Sex-ratio	Total	Sex-ratio
1225	613	612	998	44	1588

Age group	0 to 5	5 to 14	15 to 45	45 to 60	Above 60
No. of individuals	44	174	588	206	213

•	Population	above	14(%):	1007(82.20)	Married	(%)	638(63	3.36))
		Unmai	rried(%)	243(24.13)		Γ		.	

- Family Planning Operations 289 (37.83%)
- Literacy rate (%): 79.78
 Literacy in Male (%): 89.41
 Literacy in Females (%): 69.93
- In Village 272(80.24%) family's main occupation is farming and 64(18.88%) families having no land or zero agricultural land.

Religion	Hindu	Muslim	Baudh	Other
Families	282	0	56	1
%	83.19	0.00	16.52	0.29

Total families own toilet: 301(88.79%)

Families who use toilet: 296(87.32%)

<u>Caste</u>				
	: 196 (57.82%)			
SC:	56 (16.52%)			
OBC:	86 (25.37%)			
Other:	1 (0.29%)			

• 326(96.17%) households have electricity.

•	Drinking		Well	Handpump	Тар	Reservoir/other
	Water Source:	Households (multiple correct)	25	321	274	0
		%	7.37	94.69	80.83	0.00

Households with mobile phone: 234

Education	Male	Female
1 to 4	113	66
5 to 7	65	60
8 to 10	157	140
11 to 12	186	133
Above 12	11	8
Illiterate	63	175
Total	595	582

- Families who use mosquito net (%): 293(86.43).
- Total mosquito nets in the village: 603
- In village total 987 Khat/Baaj are available and per family average is 3.
- Households who own Gotha/Cattle shed

Total	Inside	Outside
113	9	104

Ration Card he	olders
Yellow 237	
Orange 73	
White 3	

252(74.34%) families have Ayushyaman Bharat and

0(0.00%) families have Mahatma Phule scheme card.

• Cooking Fuel

Fuel type	Challah/Coal	LPG/Electric	
Families	242	282	
%	71.39	83.19	

(multiple correct)

Livestock

There are total of 462 livestock in Village. (Cow, Buffalo, Chicken, dog, etc)

In Village 98 (28.91%) families don't have single livestock.

Number of families who	As per wealth index in village there are
own following assets	11 (3.24%) (Low/Poorest)
Two-wheeler 146	32 (9.44%) (Second/Poor)
Television 193	80 (23.60%) (Middle/Medium)
Mobile 266	112 (33.04%) (Fourth/Richer)
Fridge 8	104 (30.68%) (Highest/Richest)
	Families.



AROGYA SWARAJ

People's Health in

Households with mobile phone: 137

People's Hand

Village Name: Sakhera (48) Total Families: 167

• Census 2024

Village Population			Under F	ive Child	
Total	Male	Female	Sex-ratio	Total	Sex-ratio
729	379	350	923	47	1136

Age group	0 to 5	5 to 14	15 to 45	45 to 60	Above 60
No. of individuals	47	116	344	125	97

•	Population	above	14(%):	566(77.64)	Married	(%)	394(69.61)	1
		Unmar	ried(%)	123(21.73)				Т

- Family Planning Operations 118 (26.64%)
- Literacy rate (%): 79.59
 Literacy in Male (%): 87.39
 Literacy in Females (%): 70.99
- In Village 110(65.87%) family's main occupation is farming and 57(34.13%) families having no land or zero agricultural land.

Religion	Hindu	Muslim	Baudh	Other
Families	167	0	0	0
%	100.00	0.00	0.00	0.00

Total families own toilet: 22(13.17%)

Families who use toilet: 17(10.18%)

Education	Male	Female
1 to 4	83	46
5 to 7	49	41
8 to 10	85	72
11 to 12	71	57
Above 12	24	14
Illiterate	45	94
Total	357	324

Caste
ST-NT: 102 (61.08%)
SC: 1 (0.60%)
OBC: 52 (31.14%)
Other: 12 (7.19%)

• 163(97.60%) households have electricity.

•	Drinking		Well	Handpump	Тар	Reservoir/other
	Water Source:	Households (multiple correct)	15	14	143	1
		%	8.98	8.38	85.63	0.60

- Families who use mosquito net (%): 121(72.46).
- Total mosquito nets in the village: 277
- In village total 555 Khat/Baaj are available and per family average is 3.
- Households who own Gotha/Cattle shed

Total	Inside	Outside
108	40	68

Ration Card	holders
Yellow 101	
Orange 63	
White 2	

54(32.34%) families have Ayushyaman Bharat and

0(0.00%) families have Mahatma Phule scheme card.

• Cooking Fuel

(multiple correct)	Families	

Fuel type	Challah/Coal	LPG/Electric	
Families	153	38	
%	91.62	22.75	

Livestock

There are total of 413 livestock in Village. (Cow, Buffalo, Chicken, dog, etc)

In Village 25 (14.97%) families don't have single livestock.

Number of families who	As per wealth index in village there are		
own following assets	46 (27.54%) (Low/Poorest)		
Two-wheeler 68	52 (31.14%) (Second/Poor)		
Television 75	39 (23.35%) (Middle/Medium)		
Mobile 157	19 (11.38%) (Fourth/Richer)		
Fridge 12	11 (6.59%) (Highest/Richest)		
	Families.		



AROGYA SWARAJ

People's Health in

People's Hand

Households with mobile phone: 58

Village Name: Navargaon (49) Total Families: 79

• Census 2024

Village Population			Under F	ive Child	
Total	Male	Female	Sex-ratio	Total	Sex-ratio
397	197	200	1015	29	1071

Age group	0 to 5	5 to 14	15 to 45	45 to 60	Above 60
No. of individuals	29	53	207	66	42

•	Population	above	14(%):	315(79.35)	Married	(%)	194(61	.59)
		Unmar	ried(%)	98(31.11)				

- Family Planning Operations 84 (38.71%)
- Literacy rate (%): 80.87
 Literacy in Male (%): 87.91
 Literacy in Females (%): 73.91
- In Village 73(92.41%) family's main occupation is farming and 6(7.59%) families having no land or zero agricultural land.

Religion	Hindu	Muslim	Baudh	Other
Families	79	0	0	0
%	100.00	0.00	0.00	0.00

70	100.00	0.00	0.00	0.00	· ·
Total fai	milies ow	n toilet:	47(59.49%)		(

Families who use toilet: 38(48.10%)

Education	Male	Female
1 to 4	36	29
5 to 7	15	28
8 to 10	56	39
11 to 12	32	20
Above 12	21	20
Illiterate	22	48
Total	182	184

Caste
ST-NT: 79 (100.00%)
SC: 0 (0.00%) OBC: 0 (0.00%)
OBC: 0 (0.00%)
Other: 0 (0.00%)

• 72(91.14%) households have electricity.

Drinking		Well	Handpump	Тар	Reservoir/other
Water Source:	Households (multiple correct)	34	1	44	0
	%	43.04	1.27	55.70	0.00

- Families who use mosquito net (%): 75(94.94).
- Total mosquito nets in the village: 190
- In village total 291 Khat/Baaj are available and per family average is 4.
- Households who own Gotha/Cattle shed

Total	Inside	Outside
66	0	66

Ration Card I	nolders
Yellow 40	
Orange 36	
White 0	

64(81.01%) families have Ayushyaman Bharat and

1(1.27%) families have Mahatma Phule scheme card.

• Cooking Fuel

Fuel type	Challah/Coal	LPG/Electric
Families	78	20
%	98.73	25.32

(multiple correct)

Livestock

There are total of 316 livestock in Village. (Cow, Buffalo, Chicken, dog, etc)

In Village 2 (2.53%) families don't have single livestock.

Number of families who	As per wealth index in village there are
own following assets	7 (8.86%) (Low/Poorest)
Two-wheeler 35	9 (11.39%) (Second/Poor)
Television 29	27 (34.18%) (Middle/Medium)
Mobile 73	24 (30.38%) (Fourth/Richer)
Fridge 9	12 (15.19%) (Highest/Richest)
	Families.



AROGYA SWARAJ

People's Health in

Households with mobile phone: 31

People's Hand

Village Name: Khedi - Rangi (50) Total Families: 50

• Census 2024

	Village	e Populatio	Under F	ive Child	
Total	Male	Female	Sex-ratio	Total	Sex-ratio
214	107	107	1000	15	875

Age group	0 to 5	5 to 14	15 to 45	45 to 60	Above 60
No. of individuals	15	24	118	28	29

•	Population	above	14(%):	175(81.78)	Married	(%)	94(53.	71)
		Unmai	ried(%)	53(30.29)				

- Family Planning Operations 15 (12.30%)
- <u>Literacy rate (%):</u> 78.39
 Literacy in Male (%): 90.91
 Literacy in Females (%): 66.00
- In Village 46(92.00%) family's main occupation is farming and 4(8.00%) families having no land or zero agricultural land.

Religion	Hindu	Muslim	Baudh	Other
Families	50	0	0	0
%	100.00	0.00	0.00	0.00

Total families own toilet: 16(32.00%)

Families who use toilet: 13(26.00%)

<u>Caste</u>		
ST-NT: 50 (100.00%)		
SC: 0 (0.00%)		
OBC: 0 (0.00%)		
Other: 0 (0.00%)		

• 45(90.00%) households have electricity.

Illiterate

Total

•	Drinking		Well	Handpump	Тар	Reservoir/other
	Water Source:	Households (multiple correct)	30	34	6	0
		%	60.00	68.00	12.00	0.00

0-(00.71)					
Education	Male	Female			
1 to 4	11	10			
5 to 7	11	11			
8 to 10	28	20			
11 to 12	26	15			
Above 12	14	10			

9

99

34

100

- Families who use mosquito net (%): 0(0.00).
- Total mosquito nets in the village: 0
- In village total 146 Khat/Baaj are available and per family average is 3.
- Households who own Gotha/Cattle shed

Total	Inside	Outside
28	0	28

Ration Card holders	
Yellow 32	
Orange 15	
White 0	

15(30.00%) families have Ayushyaman Bharat and

0(0.00%) families have Mahatma Phule scheme card.

• Cooking Fuel

Fuel type	Challah/Coal	LPG/Electric
Families	50	28
%	100.00	56.00

(multiple correct)

Livestock

There are total of 94 livestock in Village. (Cow, Buffalo, Chicken, dog, etc)

In Village 1 (2.00%) families don't have single livestock.

Number of families who	As per wealth index in village there are
own following assets	3 (6.00%) (Low/Poorest)
Two-wheeler 28	9 (18.00%) (Second/Poor)
Television 27	7 (14.00%) (Middle/Medium)
Mobile 49	14 (28.00%) (Fourth/Richer)
Fridge 10	17 (34.00%) (Highest/Richest)
	Families.



AROGYA SWARAJ

People's Health in

Households with mobile phone: 21

People's Hand

Village Name: Ushirpar (51) Total Families: 29

• Census 2024

Village Population			Under F	ive Child	
Total	Male	Female	Sex-ratio	Total	Sex-ratio
165	83	82	988	13	857

Age group	0 to 5	5 to 14	15 to 45	45 to 60	Above 60
No. of individuals	13	26	96	20	10

- Population above 14(%): 126(76.36) Married (%) 75(59.52)
 Unmarried(%) 40(31.75)
- Family Planning Operations 23 (26.74%)
- <u>Literacy rate (%):</u> 73.51
 Literacy in Male (%): 80.26
 Literacy in Females (%): 66.67
- In Village 26(89.66%) family's main occupation is farming and 7(24.14%) families having no land or zero agricultural land.

Religion	Hindu	Muslim	Baudh	Other
Families	29	0	0	0
%	100.00	0.00	0.00	0.00

Total families own toilet: 0(0.00%)

Families who use toilet: 0(0.00%)

Education	Male	Female
1 to 4	10	11
5 to 7	6	8
8 to 10	23	17
11 to 12	17	12
Above 12	3	2
Illiterate	15	25
Total	76	75

Caste	
ST-NT: 29 (100.00%)	
SC: 0 (0.00%)	
OBC: 0 (0.00%)	
Other: 0 (0.00%)	

• 26(89.66%) households have electricity.

Water Source:Households (multiple correct)21800	•	Drinking		Well	Handpump	Тар	Reservoir/othe
		Water Source:		21	8	0	0
% 72.41 27.59 0.00 0.00			%	72.41	27.59	0.00	0.00

- Families who use mosquito net (%): 25(86.21).
- Total mosquito nets in the village: 95
- In village total 125 Khat/Baaj are available and per family average is 4.
- Households who own Gotha/Cattle shed

Total	Inside	Outside
26	2	24

Ration Card	holders
Yellow 20	
Orange 9	
White 0	

15(51.72%) families have Ayushyaman Bharat and

0(0.00%) families have Mahatma Phule scheme card.

• Cooking Fuel

Fuel type	Challah/Coal	LPG/Electric
Families	29	2
%	100.00	6.90

(multiple correct)

Livestock

There are total of 113 livestock in Village. (Cow, Buffalo, Chicken, dog, etc)

In Village 0 (0.00%) families don't have single livestock.

Number of families who	As per wealth index in village there are
own following assets	10 (34.48%) (Low/Poorest)
Two-wheeler 10	3 (10.34%) (Second/Poor)
Television 12	3 (10.34%) (Middle/Medium)
Mobile 26	9 (31.03%) (Fourth/Richer)
Fridge 2	4 (13.79%) (Highest/Richest)
	Families.



AROGYA SWARAJ

People's Health in

Households with mobile phone: 36

People's Hand

Village Name: Sakheratola (52) Total Families: 51

• Census 2024

Village Population			Under F	ive Child	
Total	Male	Female	Sex-ratio	Total	Sex-ratio
257	140	117	836	26	625

Age group	0 to 5	5 to 14	15 to 45	45 to 60	Above 60
No. of individuals	26	23	145	37	26

•	Population	above	14(%):	208(80.93)	Married	(%)	127(61	.06)
		Unmar	ried(%)	65(31.25)				

- Family Planning Operations 22 (15.38%)
- Literacy rate (%): 65.22
 Literacy in Male (%): 72.36
 Literacy in Females (%): 57.01
- In Village 39(76.47%) family's main occupation is farming and 12(23.53%) families having no land or zero agricultural land.

Religion	Hindu	Muslim	Baudh	Other
Families	51	0	0	0
%	100.00	0.00	0.00	0.00

Total families own toilet: 1(1.96%)

Families who use toilet: 1(1.96%)

Education	Male	Female
1 to 4	15	11
5 to 7	15	13
8 to 10	30	20
11 to 12	29	12
Above 12	0	5
Illiterate	34	46
Total	123	107

Caste
ST-NT: 51 (100.00%)
SC: 0 (0.00%) OBC: 0 (0.00%)
OBC: 0 (0.00%)
Other: 0 (0.00%)

^{• 48(94.12%)} households have electricity.

•	Drinking		Well	Handpump	Тар	Reservoir/other
	Water Source:	Households (multiple correct)	38	8	5	0
		%	74.51	15.69	9.80	0.00

- Families who use mosquito net (%): 44(86.27).
- Total mosquito nets in the village: 115
- In village total 182 Khat/Baaj are available and per family average is 4.
- Households who own Gotha/Cattle shed

Total	Inside	Outside
36	0	36

Ration Card	holders
Yellow 30	
Orange 9	
White 0	

19(37.25%) families have Ayushyaman Bharat and

0(0.00%) families have Mahatma Phule scheme card.

• Cooking Fuel

Fuel type Challah/Coal		LPG/Electric		
Families	51	2		
%	100.00	3.92		

(multiple correct)

Livestock

There are total of 165 livestock in Village. (Cow, Buffalo, Chicken, dog, etc)

In Village 4 (7.84%) families don't have single livestock.

Number of families who	As per wealth index in village there are
own following assets	21 (41.18%) (Low/Poorest)
Two-wheeler 23	14 (27.45%) (Second/Poor)
Television 11	9 (17.65%) (Middle/Medium)
Mobile 45	4 (7.84%) (Fourth/Richer)
Fridge 0	3 (5.88%) (Highest/Richest)
Ŭ	Families.



AROGYA SWARAJ

People's Health in

People's Hand

Households with mobile phone: 58

Village Name: Kuthegaon (53) Total Families: 84

• Census 2024

Village Population				Under F	ive Child
Total	Male Female Sex-ratio				Sex-ratio
434	234	200	855	25	923

Age group	0 to 5	5 to 14	15 to 45	45 to 60	Above 60
No. of individuals	25	61	220	89	39

•	Population	above	14(%):	348(80.18)	Married	(%)	196(56.3	2)
		Unmar	ried(%)	121(34.77)				

- Family Planning Operations 53 (23.35%)
- Literacy rate (%): 63.05
 Literacy in Male (%): 71.23
 Literacy in Females (%): 53.48
- In Village 76(90.48%) family's main occupation is farming and 12(14.29%) families having no land or zero agricultural land.

Religion	Hindu	Muslim	Baudh	Other
Families	84	0	0	0
%	100.00	0.00	0.00	0.00

Total families own toilet: 26(30.95%)

Families who use toilet: 7(8.33%)

Education	Male	Female
1 to 4	27	23
5 to 7	22	14
8 to 10	48	22
11 to 12	37	24
Above 12	19	17
Illiterate	63	87
Total	219	187

Caste
ST-NT: 84 (100.00%)
SC: 0 (0.00%)
OBC: 0 (0.00%)
Other: 0 (0.00%)

• 73(86.90%) households have electricity.

• Drinking		Well	Handpump	Тар	Reservoir/other
Water Source:	Households (multiple correct)	1	0	84	0
	%	1.19	0.00	100.00	0.00

- Families who use mosquito net (%): 41(48.81).
- Total mosquito nets in the village: 107
- In village total 373 Khat/Baaj are available and per family average is 4.
- Households who own Gotha/Cattle shed

Total	Inside	Outside
64	15	49

Ration Card	holders
Yellow 61	
Orange 18	
White 0	

56(66.67%) families have Ayushyaman Bharat and

0(0.00%) families have Mahatma Phule scheme card.

• Cooking Fuel

(multiple	correct)

Fuel type	Challah/Coal	LPG/Electric		
Families	84	11		
% 100.00		13.10		

Livestock

There are total of 273 livestock in Village. (Cow, Buffalo, Chicken, dog, etc)

In Village 1 (1.19%) families don't have single livestock.

Number of families who	As per wealth index in village there are
own following assets	16 (19.05%) (Low/Poorest)
Two-wheeler 35	25 (29.76%) (Second/Poor)
Television 26	18 (21.43%) (Middle/Medium)
Mobile 71	20 (23.81%) (Fourth/Richer)
Fridge 0	5 (5.95%) (Highest/Richest)
	Families.



AROGYA SWARAJ

People's Health in

People's Hand

Households with mobile phone: 40

Village Name: Rekhatola (54) Total Families: 56

• Census 2024

	Village	Under F	ive Child		
Total	Male	Female	Total	Sex-ratio	
318	158	160	1013	19	1111

Age group	0 to 5	5 to 14	15 to 45	45 to 60	Above 60
No. of individuals	19	54	165	45	35

•	Population	above	14(%):	245(77.04)	Married	(%)	139(56.73))
		Unmar	ried(%)	76(31.02)				_

- Family Planning Operations 31 (18.34%)
- Literacy rate (%): 71.24
 Literacy in Male (%): 77.85
 Literacy in Females (%): 64.67
- In Village 54(96.43%) family's main occupation is farming and 1(1.79%) families having no land or zero agricultural land.

Religion	Hindu	Muslim	Baudh	Other
Families	56	0	0	0
%	100.00	0.00	0.00	0.00

Total families own toilet: 14(25.00%)

Families who use toilet: 5(8.93%)

Education	Male	Female
1 to 4	24	25
5 to 7	17	14
8 to 10	27	31
11 to 12	23	20
Above 12	22	7
Illiterate	33	53
Total	149	150

Caste
ST-NT: 56 (100.00%)
SC: 0 (0.00%)
OBC: 0 (0.00%)
Other: 0 (0.00%)

• 50(89.29%) households have electricity.

• Drinking		Well	Handpump	Тар	Reservoir/other
Water Source:	Households (multiple correct)	1	0	56	0
	%	1.79	0.00	100.00	0.00
					·

- Families who use mosquito net (%): 44(78.57).
- Total mosquito nets in the village: 150
- In village total 260 Khat/Baaj are available and per family average is 5.
- Households who own Gotha/Cattle shed

Total	Inside	Outside
45	17	28

Ration Card	holders
Yellow 44	
Orange 11	
White 0	

28(50.00%) families have Ayushyaman Bharat and

0(0.00%) families have Mahatma Phule scheme card.

• Cooking Fuel

(multiple correct)

Fuel type Challah/Coal		LPG/Electric
Families	55	22
%	98.21	39.29

Livestock

There are total of 154 livestock in Village. (Cow, Buffalo, Chicken, dog, etc)

In Village 2 (3.57%) families don't have single livestock.

Number of families who	As per wealth index in village there are
own following assets	9 (16.07%) (Low/Poorest)
Two-wheeler 25	15 (26.79%) (Second/Poor)
Television 15	15 (26.79%) (Middle/Medium)
Mobile 46	12 (21.43%) (Fourth/Richer)
Fridge 1	5 (8.93%) (Highest/Richest)
	Families.



AROGYA SWARAJ

People's Health in

People's Hand

Households with mobile phone: 73

Village Name: Zhari (55) Total Families: 94

• Census 2024

	Village	e Populatio	n	Under F	ive Child
Total	Male	Female	Sex-ratio	Total	Sex-ratio
425	229	196	856	18	636

Age group	0 to 5	5 to 14	15 to 45	45 to 60	Above 60
No. of individuals	18	50	231	67	59

•	Population	above	14(%):	357(84.00)	Married	(%)	225(63.03	5)
		Unmar	ried(%)	109(30.53)				

- Family Planning Operations 57 (22.98%)
- <u>Literacy rate (%):</u> 75.80
 Literacy in Male (%): 82.11
 Literacy in Females (%): 68.45
- In Village 91(96.81%) family's main occupation is farming and 3(3.19%) families having no land or zero agricultural land.

Religion	Hindu	Muslim	Baudh	Other
Families	90	0	4	0
%	95.74	0.00	4.26	0.00

Total families	own	toilet:	56(59.57%)	
	U U U	tonot.		

Families who use toilet: 56(59.57%)

Education	Male	Female
1 to 4	36	16
5 to 7	27	21
8 to 10	45	40
11 to 12	51	41
Above 12	20	10
Illiterate	39	59
Total	218	187

Caste
ST-NT: 53 (56.38%)
SC: 4 (4.26%)
OBC: 37 (39.36%)
Other: 0 (0.00%)

• 82(87.23%) households have electricity.

Water Source: Households 67 22 41 0	
(multiple correct)	
% 71.28 23.40 43.62 0.0	0

- Families who use mosquito net (%): 40(42.55).
- Total mosquito nets in the village: 64
- In village total 266 Khat/Baaj are available and per family average is 3.
- Households who own Gotha/Cattle shed

Total	Inside	Outside
69	9	60

Ration Card	holders
Yellow 66	
Orange 27	
White 0	

81(86.17%) families have Ayushyaman Bharat and

0(0.00%) families have Mahatma Phule scheme card.

• Cooking Fuel

Fuel type	Challah/Coal	LPG/Electric
Families	92	34
%	97.87	36.17

(multiple correct)

Livestock

There are total of 263 livestock in Village. (Cow, Buffalo, Chicken, dog, etc)

Number of families who	As per wealth index in village there are
own following assets	6 (6.38%) (Low/Poorest)
Two-wheeler 44	11 (11.70%) (Second/Poor)
Television 49	21 (22.34%) (Middle/Medium)
Mobile 87	34 (36.17%) (Fourth/Richer)
Fridge 12	22 (23.40%) (Highest/Richest)
	Families.



AROGYA SWARAJ

People's Health in

People's Hand

Households with mobile phone: 10

Village Name: Kanhalatola (56) Total Families: 10

• Census 2024

Village Population				Under Fi	ive Child
Total	otal Male Female Sex-ratio			Total	Sex-ratio
65	35	30	857	5	667

Age group	0 to 5	5 to 14	15 to 45	45 to 60	Above 60
No. of individuals	5	13	35	8	4

- Population above 14(%): 47(72.31) Married (%) 27(57.45)
 Unmarried(%) 14(29.79)
- Family Planning Operations 6 (18.18%)
- <u>Literacy rate (%):</u> 75.00
 Literacy in Male (%): 87.50
 Literacy in Females (%): 60.71
- In Village 10(100.00%) family's main occupation is farming and 0(0.00%) families having no land or zero agricultural land.

Religion	Hindu	Muslim	Baudh	Other
Families	10	0	0	0
%	100.00	0.00	0.00	0.00

Total families own toilet: 8(80.00%)

Families who use toilet: 7(70.00%)

Education	Male	Female
1 to 4	5	2
5 to 7	6	3
8 to 10	9	3
11 to 12	6	9
Above 12	2	0
Illiterate	4	11
Total	32	28

Caste					
ST-NT: 10 (100.00%)					
SC: 0 (0.00%) OBC: 0 (0.00%)					
OBC: 0 (0.00%)					
Other: 0 (0.00%)					

6(60.00%) households have electricity.

•	Drinking		Well	Handpump	Тар	Reservoir/other
Water Source:	Households (multiple correct)	0	0	10	0	
		%	0.00	0.00	100.00	0.00

- Families who use mosquito net (%): 5(50.00).
- Total mosquito nets in the village: 8
- In village total 31 Khat/Baaj are available and per family average is 3.
- Households who own Gotha/Cattle shed

Total	Inside	Outside
9	0	9

Ration Card	holders
Yellow 2	
Orange 8	
White 0	

9(90.00%) families have Ayushyaman Bharat and

0(0.00%) families have Mahatma Phule scheme card.

• Cooking Fuel

Fuel type	Challah/Coal	LPG/Electric	
Families	10	0	
%	100.00	0.00	

(multiple correct)

Livestock

There are total of 43 livestock in Village. (Cow, Buffalo, Chicken, dog, etc)

Number of families who	As per wealth index in village there are
own following assets	2 (20.00%) (Low/Poorest)
Two-wheeler 8	1 (10.00%) (Second/Poor)
Television 4	3 (30.00%) (Middle/Medium)
Mobile 10	3 (30.00%) (Fourth/Richer)
Fridge 1	1 (10.00%) (Highest/Richest)
	Families.



AROGYA SWARAJ

People's Health in

Households with mobile phone: 60

People's Hand

Village Name: Phulbodi (57) Total Families: 99

• Census 2024

Village Population				Under F	ive Child
Total	Total Male Female Sex-ratio		Total	Sex-ratio	
533	261	272	1042	30	1000

Age group	0 to 5	5 to 14	15 to 45	45 to 60	Above 60
No. of individuals	30	74	290	67	72

•	Population	above	14(%):	429(80.49)	Married	(%)	224(52.21)
		Unmar	ried(%)	165(38.46)			–

- Family Planning Operations 47 (17.80%)
- Literacy rate (%): 69.86
 Literacy in Male (%): 75.61
 Literacy in Females (%): 64.31
- In Village 86(86.87%) family's main occupation is farming and 13(13.13%) families having no land or zero agricultural land.

Religion	Hindu	Muslim	Baudh	Other
Families	97	1	1	0
%	97.98	1.01	1.01	0.00

Total families own toilet: 33(33.33%)

Families who use toilet: 24(24.24%)

Education	Male	Female
1 to 4	36	39
5 to 7	34	24
8 to 10	57	41
11 to 12	31	35
Above 12	28	25
Illiterate	60	91
Total	246	255

<u>Caste</u>					
ST-NT: 95 (95.96%)					
SC: 1 (1.01%) OBC: 1 (1.01%)					
OBC: 1 (1.01%)					
Other: 2 (2.02%)					

• 78(78.79%) households have electricity.

• Drinking		Well	Handpump	Тар	Reservoir/other
Water Source:	Households (multiple correct)	4	5	97	0
	%	4.04	5.05	97.98	0.00
			1		I

- Families who use mosquito net (%): 39(39.39).
- Total mosquito nets in the village: 79
- In village total 327 Khat/Baaj are available and per family average is 3.
- Households who own Gotha/Cattle shed

Total	Inside	Outside
82	5	77

Ration Card holders
Yellow 64
Orange 28
White 0

81(81.82%) families have Ayushyaman Bharat and

0(0.00%) families have Mahatma Phule scheme card.

• Cooking Fuel

Fuel type Challah/Coal		LPG/Electric
Families	97	23
%	97.98	23.23

(multiple correct)

Livestock

There are total of 396 livestock in Village. (Cow, Buffalo, Chicken, dog, etc)

Number of families who	As per wealth index in village there are			
own following assets	22 (22.22%) (Low/Poorest)			
Two-wheeler 49	16 (16.16%) (Second/Poor)			
Television 28	34 (34.34%) (Middle/Medium)			
Mobile 85	16 (16.16%) (Fourth/Richer)			
Fridge 5	11 (11.11%) (Highest/Richest)			
	Families.			



AROGYA SWARAJ

People's Health in

People's Hand

Households with mobile phone: 63

Village Name: Pustola (58) Total Families: 85

• Census 2024

	Village	e Populatio	Under F	ive Child	
Total	Male	Female	Sex-ratio	Total	Sex-ratio
321	170	151	888	29	1231

Age group	0 to 5	5 to 14	15 to 45	45 to 60	Above 60
No. of individuals	29	38	155	62	37

- Population above 14(%): 254(79.13) Married (%) 157(61.81)
 Unmarried(%) 66(25.98)
- Family Planning Operations 47 (25.00%)
- <u>Literacy rate (%):</u> 77.51
 Literacy in Male (%): 86.45
 Literacy in Females (%): 67.16
- In Village 68(80.00%) family's main occupation is farming and 15(17.65%) families having no land or zero agricultural land.

Religion	Hindu	Muslim	Baudh	Other
Families	82	0	3	0
%	96.47	0.00	3.53	0.00

Families who use toilet: 54(63.53%)

Education	Male	Female
1 to 4	30	17
5 to 7	19	13
8 to 10	35	23
11 to 12	34	19
Above 12	16	18
Illiterate	21	44
Total	155	134

<u>Caste</u>
ST-NT: 72 (84.71%)
SC: 3 (3.53%)
OBC: 7 (8.24%)
Other: 3 (3.53%)

• 71(83.53%) households have electricity.

• Dr	rinking		Well	Handpump	Тар	Reservoir/other
W	ater Source:	Households (multiple correct)	31	52	37	0
		%	36.47	61.18	43.53	0.00

- Families who use mosquito net (%): 66(77.65).
- Total mosquito nets in the village: 148
- In village total 214 Khat/Baaj are available and per family average is 3.
- Households who own Gotha/Cattle shed

Total	Inside	Outside
39	3	36

Ration Card	holders
Yellow 46	
Orange 15	
White 0	

52(61.18%) families have Ayushyaman Bharat and

0(0.00%) families have Mahatma Phule scheme card.

• Cooking Fuel

Fuel type	Challah/Coal	LPG/Electric	
Families	82	42	
%	96.47	49.41	

(multiple correct)

Livestock

There are total of 206 livestock in Village. (Cow, Buffalo, Chicken, dog, etc)

Number of families who	As per wealth index in village there are
own following assets	13 (15.29%) (Low/Poorest)
Two-wheeler 44	12 (14.12%) (Second/Poor)
Television 34	24 (28.24%) (Middle/Medium)
Mobile 74	20 (23.53%) (Fourth/Richer)
Fridge 9	16 (18.82%) (Highest/Richest)
	Families.



AROGYA SWARAJ

People's Health in

Households with mobile phone: 26

People's Hand

Village Name: Bhapda (59) Total Families: 34

• Census 2024

	Village	Under Fi	ive Child		
Total Male Female Sex-ratio		Total	Sex-ratio		
165	84	81	964	10	1000

Age group	0 to 5	5 to 14	15 to 45	45 to 60	Above 60
No. of individuals	10	31	85	21	18

•	Population	above	14(%):	124(75.15)	Married	(%)	81(65	.32)
		Unmai	ried(%)	33(26.61)				

- Family Planning Operations 25 (27.47%)
- Literacy rate (%): 69.03
 Literacy in Male (%): 78.48
 Literacy in Females (%): 59.21
- In Village 31(91.18%) family's main occupation is farming and 2(5.88%) families having no land or zero agricultural land.

Religion	Hindu	Muslim	Baudh	Other
Families	34	0	0	0
%	100.00	0.00	0.00	0.00

Total fam	ilies own	toilet: 23	(67.65%)	

Families who use toilet: 14(41.18%)

Education	Male	Female
1 to 4	15	14
5 to 7	9	9
8 to 10	18	12
11 to 12	13	7
Above 12	7	3
Illiterate	17	31
Total	79	76

<u>Caste</u>					
ST-NT: 34 (100.00%)					
SC: 0 (0.00%) OBC: 0 (0.00%)					
OBC: 0 (0.00%)					
Other: 0 (0.00%)					

• 26(76.47%) households have electricity.

Drinking		Well	Handpump	Тар	Reservoir/other
	useholds tiple correct)	21	13	0	0
	%	61.76	38.24	0.00	0.00

- Families who use mosquito net (%): 32(94.12).
- Total mosquito nets in the village: 99
- In village total 104 Khat/Baaj are available and per family average is 3.
- Households who own Gotha/Cattle shed

Total	Inside	Outside
29	3	26

Ration Card	holders
Yellow 23	
Orange 7	
White 0	

24(70.59%) families have Ayushyaman Bharat and

0(0.00%) families have Mahatma Phule scheme card.

• Cooking Fuel

Fuel type Challah/Coal		LPG/Electric
Families	31	16
% 91.18		47.06

(multiple correct)

Livestock

There are total of 128 livestock in Village. (Cow, Buffalo, Chicken, dog, etc)

Number of families who	As per wealth index in village there are
own following assets	6 (17.65%) (Low/Poorest)
Two-wheeler 20	6 (17.65%) (Second/Poor)
Television 11	9 (26.47%) (Middle/Medium)
Mobile 29	8 (23.53%) (Fourth/Richer)
Fridge 5	5 (14.71%) (Highest/Richest)
	Families.



Village Name: Yedampayli (Lahan) (60) Total Families: 45

AROGYA SWARAJ

People's Health in

People's Hand

Households with mobile phone: 30

• Census 2024

Village Population				Under Fi	ive Child
Total Male Female Sex-ratio		Total	Sex-ratio		
213	115	98	852	16	455

Age group	0 to 5	5 to 14	15 to 45	45 to 60	Above 60
No. of individuals	16	35	113	31	18

•	Population	above	14(%):	162(76.06)	Married	(%)	101(62.35)
		Unmar	ried(%)	46(28.40)			

- Family Planning Operations 14 (12.07%)
- Literacy rate (%): 67.69
 Literacy in Male (%): 80.58
 Literacy in Females (%): 53.26
- In Village 45(100.00%) family's main occupation is farming and 0(0.00%) families having no land or zero agricultural land.

Religion	Hindu	Muslim	Baudh	Other
Families	45	0	0	0
%	100.00	0.00	0.00	0.00

Total families own toilet: 25(55.56%)

Families who use toilet: 19(42.22%)

<u>Caste</u>	
ST-NT: 45 (100.00%)	
SC: 0 (0.00%)	
OBC: 0 (0.00%)	
Other: 0 (0.00%)	

• 36(80.00%) households have electricity.

Total

Г

•	Drinking		Well	Handpump	Тар	Reservoir/other
Water Source:	Households (multiple correct)	10	2	37	0	
		%	22.22	4.44	82.22	0.00

Education	Male	Female
1 to 4	37	17
5 to 7	9	20
8 to 10	28	9
11 to 12	7	3
Above 12	2	0
Illiterate	20	43

103

92

- Families who use mosquito net (%): 30(66.67).
- Total mosquito nets in the village: 66
- In village total 154 Khat/Baaj are available and per family average is 3.
- Households who own Gotha/Cattle shed

Total	Inside	Outside
41	2	39

Ration Card	holders
Yellow 35	
Orange 3	
White 0	

21(46.67%) families have Ayushyaman Bharat and

0(0.00%) families have Mahatma Phule scheme card.

• Cooking Fuel

(multiple correct)

Fuel type	Challah/Coal	LPG/Electric	
Families	44	8	
%	97.78	17.78	

• Livestock

There are total of 192 livestock in Village. (Cow, Buffalo, Chicken, dog, etc)

Number of families who	As per wealth index in village there are
own following assets	10 (22.22%) (Low/Poorest)
Two-wheeler 27	21 (46.67%) (Second/Poor)
Television 10	12 (26.67%) (Middle/Medium)
Mobile 39	2 (4.44%) (Fourth/Richer)
Fridge 2	0 (0.00%) (Highest/Richest)
.	Families.



Village Name: Yedampayli (Mothi) (61) Total Families: 14

AROGYA SWARAJ

People's Health in

People's Hand

Households with mobile phone: 9

• Census 2024

	Village	Under F	ive Child		
Total	Male	Female	Sex-ratio	Total	Sex-ratio
80	40	40	1000	9	800

Age group	0 to 5	5 to 14	15 to 45	45 to 60	Above 60
No. of individuals	9	17	43	10	1

- Population above 14(%): 54(67.50) Married (%) 36(66.67)
 Unmarried(%) 15(27.78)
- Family Planning Operations 9 (23.08%)
- Literacy rate (%): 78.87
 Literacy in Male (%): 80.00
 Literacy in Females (%): 77.78
- In Village 14(100.00%) family's main occupation is farming and 0(0.00%) families having no land or zero agricultural land.

Religion	Hindu	Muslim	Baudh	Other
Families	14	0	0	0
%	100.00	0.00	0.00	0.00

Total families own toilet: 0(0.00%)

Families who use toilet: 0(0.00%)

Education	Male	Female
1 to 4	8	9
5 to 7	5	10
8 to 10	12	3
11 to 12	1	6
Above 12	2	0
Illiterate	7	8
Total	35	36

	<u>Caste</u>
S	Γ-NT: 14 (100.00%)
S	C: 0 (0.00%)
0	BC: 0 (0.00%)
O	ther: 0 (0.00%)

9(64.29%) households have electricity.

• Drinking		Well	Handpump	Тар	Reservoir/other
Water Source:	Households (multiple correct)	0	0	14	0
	%	0.00	0.00	100.00	0.00
					l

- Families who use mosquito net (%): 11(78.57).
- Total mosquito nets in the village: 31
- In village total 43 Khat/Baaj are available and per family average is 3.
- Households who own Gotha/Cattle shed

Total	Inside	Outside
10	0	10

Ration Card	holders
Yellow 14	
Orange 0	
White 0	

0(0.00%) families have Ayushyaman Bharat and

0(0.00%) families have Mahatma Phule scheme card.

• Cooking Fuel

Fuel type Challah/Coal		LPG/Electric
Families	14	0
%	100.00	0.00

(multiple correct)

Livestock

There are total of 57 livestock in Village. (Cow, Buffalo, Chicken, dog, etc)

Number of families who	As per wealth index in village there are		
own following assets	7 (50.00%) (Low/Poorest)		
Two-wheeler 11	5 (35.71%) (Second/Poor)		
Television 6	2 (14.29%) (Middle/Medium)		
Mobile 13	0 (0.00%) (Fourth/Richer)		
Fridge 0	0 (0.00%) (Highest/Richest)		
	Families.		



AROGYA SWARAJ

People's Health in

Households with mobile phone: 24

People's Hand

Village Name: Bhendikanhar (62) Total Families: 37

• Census 2024

Village Population			Under F	ive Child	
Total	Male	Female	Sex-ratio	Total	Sex-ratio
197	101	96	950	18	1250

Age group	0 to 5	5 to 14	15 to 45	45 to 60	Above 60
No. of individuals	18	34	100	33	12

- Population above 14(%): 145(73.60) Married (%) 86(59.31)
 Unmarried(%) 43(29.66)
- Family Planning Operations 27 (26.47%)
- <u>Literacy rate (%):</u> 62.36
 Literacy in Male (%): 70.97
 Literacy in Females (%): 52.94
- In Village 35(94.59%) family's main occupation is farming and 2(5.41%) families having no land or zero agricultural land.

Religion	Hindu	Muslim	Baudh	Other
Families	37	0	0	0
%	100.00	0.00	0.00	0.00

Total families own toilet: 2(5.41%)

Families who use toilet: 0(0.00%)

[
Education	Male	Female
1 to 4	18	10
5 to 7	10	13
8 to 10	23	16
11 to 12	9	5
Above 12	6	1
Illiterate	27	40
Total	93	85

Caste		
ST-NT: 37 (100.00%)		
SC: 0 (0.00%)		
OBC: 0 (0.00%)		
Other: 0 (0.00%)		

• 28(75.68%) households have electricity.

• Drinking		Well	Handpump	Тар	Reservoir/other
Water Source:	Households (multiple correct)	0	0	37	0
	%	0.00	0.00	100.00	0.00
					1

- Families who use mosquito net (%): 32(86.49).
- Total mosquito nets in the village: 73
- In village total 116 Khat/Baaj are available and per family average is 3.
- Households who own Gotha/Cattle shed

Total	Inside	Outside
30	5	25

Ration Card	holders
Yellow 32	
Orange 4	
White 0	

21(56.76%) families have Ayushyaman Bharat and

0(0.00%) families have Mahatma Phule scheme card.

• Cooking Fuel

Fuel type	Challah/Coal	LPG/Electric	
Families	36	1	
%	97.30	2.70	

(multiple correct)

Livestock

There are total of 139 livestock in Village. (Cow, Buffalo, Chicken, dog, etc)

Number of families who	As per wealth index in village there are
own following assets	23 (62.16%) (Low/Poorest)
Two-wheeler 18	10 (27.03%) (Second/Poor)
Television 7	4 (10.81%) (Middle/Medium)
Mobile 28	0 (0.00%) (Fourth/Richer)
Fridge 0	0 (0.00%) (Highest/Richest)
	Families.



AROGYA SWARAJ

People's Health in

Households with mobile phone: 28

People's Hand

Village Name: Haranda (63) Total Families: 33

• Census 2024

Village Population			Under F	ive Child	
Total	Male	Female	Sex-ratio	Total	Sex-ratio
163	80	83	1038	12	2000

Age group	0 to 5	5 to 14	15 to 45	45 to 60	Above 60
No. of individuals	12	30	94	19	8

- Population above 14(%): 121(74.23) Married (%) 82(67.77)
 Unmarried(%) 35(28.93)
- Family Planning Operations 24 (27.91%)
- <u>Literacy rate (%):</u> 71.52
 Literacy in Male (%): 82.89
 Literacy in Females (%): 60.00
- In Village 32(96.97%) family's main occupation is farming and 1(3.03%) families having no land or zero agricultural land.

Religion	Hindu	Muslim	Baudh	Other
Families	33	0	0	0
%	100.00	0.00	0.00	0.00

Total families own toilet: 3(9.09%)

Families who use toilet: 0(0.00%)

Education	Male	Female
1 to 4	8	9
5 to 7	18	9
8 to 10	23	16
11 to 12	12	9
Above 12	2	2
Illiterate	13	30
Total	76	75

	<u>Caste</u>
	T-NT: 27 (81.82%)
S	C: 0 (0.00%)
0	BC: 5 (15.15%)
0	ther: 1 (3.03%)

• 24(72.73%) households have electricity.

Drinking		Well	Handpump	Тар	Reservoir/other
Water Source:	Households (multiple correct)	2	20	11	0
	%	6.06	60.61	33.33	0.00

- Families who use mosquito net (%): 25(75.76).
- Total mosquito nets in the village: 60
- In village total 90 Khat/Baaj are available and per family average is 3.
- Households who own Gotha/Cattle shed

Total	Inside	Outside
26	0	26

Ration Ca	ard	holders
Yellow 2	9	
Orange	4	
White 0		

4(12.12%) families have Ayushyaman Bharat and

0(0.00%) families have Mahatma Phule scheme card.

• Cooking Fuel

Fuel type	Challah/Coal	LPG/Electric	
Families	33	3	
%	100.00	9.09	

(multiple correct)

Livestock

There are total of 133 livestock in Village. (Cow, Buffalo, Chicken, dog, etc)

Number of families who	As per wealth index in village there are
own following assets	11 (33.33%) (Low/Poorest)
Two-wheeler 21	10 (30.30%) (Second/Poor)
Television 18	11 (33.33%) (Middle/Medium)
Mobile 31	1 (3.03%) (Fourth/Richer)
Fridge 2	0 (0.00%) (Highest/Richest)
	Families.



AROGYA SWARAJ

People's Health in

People's Hand

Households with mobile phone: 33

Village Name: Gota (64) Total Families: 38

• Census 2024

Village Population			Under F	ive Child	
Total	Male	Female	Sex-ratio	Total	Sex-ratio
199	106	93	877	13	857

Age group	0 to 5	5 to 14	15 to 45	45 to 60	Above 60
No. of individuals	13	29	110	33	14

- Population above 14(%): 157(78.89) Married (%) 90(57.32)
 Unmarried(%) 57(36.31)
- Family Planning Operations 21 (21.00%)
- Literacy rate (%): 68.28
 Literacy in Male (%): 79.80
 Literacy in Females (%): 55.17
- In Village 37(97.37%) family's main occupation is farming and 4(10.53%) families having no land or zero agricultural land.

Religion	Hindu	Muslim	Baudh	Other
Families	38	0	0	0
%	100.00	0.00	0.00	0.00

Total families	own	toilet:	12(31.58%)

Families who use toilet: 12(31.58%)

Education	Male	Female
1 to 4	22	12
5 to 7	20	13
8 to 10	29	15
11 to 12	8	8
Above 12	0	0
Illiterate	20	39
Total	99	87

1	Caste
	ST-NT: 37 (97.37%)
	· · · · · · · · · · · · · · · · · · ·
	SC: 1 (2.63%)
	OBC: 0 (0.00%)
	Other: 0 (0.00%)

• 12(31.58%) households have electricity.

 Drinking 		Well	Handpump	Тар	Reservoir/other
	louseholds ultiple correct)	37	6	28	0
	%	97.37	15.79	73.68	0.00

- Families who use mosquito net (%): 35(92.11).
- Total mosquito nets in the village: 86
- In village total 143 Khat/Baaj are available and per family average is 4.
- Households who own Gotha/Cattle shed

Total	Inside	Outside
27	1	26

Ration Card	holders
Yellow 32	
Orange 6	
White 0	

6(15.79%) families have Ayushyaman Bharat and

0(0.00%) families have Mahatma Phule scheme card.

• Cooking Fuel

Fuel type	Challah/Coal	LPG/Electric	
Families	38	20	
%	100.00	52.63	

(multiple correct)

Livestock

There are total of 143 livestock in Village. (Cow, Buffalo, Chicken, dog, etc)

Number of families who	As per wealth index in village there are
own following assets	9 (23.68%) (Low/Poorest)
Two-wheeler 21	18 (47.37%) (Second/Poor)
Television 7	8 (21.05%) (Middle/Medium)
Mobile 32	3 (7.89%) (Fourth/Richer)
Fridge 1	0 (0.00%) (Highest/Richest)
	Families.



AROGYA SWARAJ

People's Health in

People's Hand

Households with mobile phone: 23

Village Name: Kokadkasa (65) Total Families: 32

• Census 2024

Village Population				Under F	ive Child
Total	Total Male Female Sex-ratio			Total	Sex-ratio
173	82	91	1110	12	1000

Age group	0 to 5	5 to 14	15 to 45	45 to 60	Above 60
No. of individuals	12	28	93	26	14

- Population above 14(%): 133(76.88) Married (%) 76(57.14)
 Unmarried(%) 46(34.59)
- Family Planning Operations 10 (11.49%)
- Literacy rate (%): 63.98
 Literacy in Male (%): 68.42
 Literacy in Females (%): 60.00
- In Village 32(100.00%) family's main occupation is farming and 0(0.00%) families having no land or zero agricultural land.

Religion	Hindu	Muslim	Baudh	Other
Families	32	0	0	0
%	100.00	0.00	0.00	0.00

Total families own toilet: 2(6.25%)

Families who use toilet: 2(6.25%)

Education	Male	Female
1 to 4	14	15
5 to 7	7	8
8 to 10	13	16
11 to 12	13	8
Above 12	5	4
Illiterate	24	34
Total	76	85

	<u>Caste</u>
	NT: 31 (96.88%)
SC:	0 (0.00%)
OBC	: 0 (0.00%)
Othe	er: 1 (3.13%)

• 19(59.38%) households have electricity.

• Drinking		Well	Handpump	Тар	Reservoir/other
Water Source:	Households (multiple correct)	32	0	0	0
	%	100.00	0.00	0.00	0.00

- Families who use mosquito net (%): 29(90.63).
- Total mosquito nets in the village: 102
- In village total 119 Khat/Baaj are available and per family average is 4.
- Households who own Gotha/Cattle shed

Total	Inside	Outside
24	0	24

Ration Card	holders
Yellow 21	
Orange 2	
White 0	

16(50.00%) families have Ayushyaman Bharat and

0(0.00%) families have Mahatma Phule scheme card.

• Cooking Fuel

Fuel type Challah/Coal		LPG/Electric	
Families	32	7	
%	100.00	21.88	

(multiple correct)

Livestock

There are total of 113 livestock in Village. (Cow, Buffalo, Chicken, dog, etc)

Number of families who	As per wealth index in village there are
own following assets	13 (40.63%) (Low/Poorest)
Two-wheeler 14	7 (21.88%) (Second/Poor)
Television 5	8 (25.00%) (Middle/Medium)
Mobile 29	4 (12.50%) (Fourth/Richer)
Fridge 0	0 (0.00%) (Highest/Richest)
Ŭ	Families.



AROGYA SWARAJ

People's Health in

Households with mobile phone: 43

People's Hand

Village Name: Bhimpur (66) Total Families: 51

• Census 2024

Village Population			Under F	ive Child	
Total	al Male Female Sex-ratio		Total	Sex-ratio	
227	122	105	861	15	1143

Age group	0 to 5	5 to 14	15 to 45	45 to 60	Above 60
No. of individuals	15	36	127	36	13

•	Population	above	14(%):	177(77.53)	Married	(%)	104(59.09)	
		Unmar	ried(%)	49(27.84)				Т

- Family Planning Operations 41 (32.28%)
- <u>Literacy rate (%):</u> 73.11
 Literacy in Male (%): 79.13
 Literacy in Females (%): 65.98
- In Village 45(88.24%) family's main occupation is farming and 8(15.69%) families having no land or zero agricultural land.

Religion	Hindu	Muslim	Baudh	Other
Families	51	0	0	0
%	100.00	0.00	0.00	0.00

Total families own toilet: 5(9.80%)

Families who use toilet: 4(7.84%)

Education	Male	Female
1 to 4	14	13
5 to 7	22	18
8 to 10	21	15
11 to 12	30	15
Above 12	4	3
Illiterate	24	33
Total	115	97

	<u>Caste</u>
ST-	NT: 50 (98.04%)
SC:	1 (1.96%)
OB	C: 0 (0.00%)
Oth	er: 0 (0.00%)

• 48(94.12%) households have electricity.

Drinking		Well	Handpump	Тар	Reservoir/other
Water Source:	Households (multiple correct)	50	0	1	0
	%	98.04	0.00	1.96	0.00

- Families who use mosquito net (%): 44(86.27).
- Total mosquito nets in the village: 104
- In village total 163 Khat/Baaj are available and per family average is 3.
- Households who own Gotha/Cattle shed

Total	Inside	Outside
24	0	24

Ration Card	holders
Yellow 24	
Orange 5	
White 0	

21(41.18%) families have Ayushyaman Bharat and

0(0.00%) families have Mahatma Phule scheme card.

• Cooking Fuel

(multiple correct)

Fuel type Challah/Coa		LPG/Electric
Families	51	10
%	100.00	19.61

• Livestock

There are total of 127 livestock in Village. (Cow, Buffalo, Chicken, dog, etc)

Number of families who	As per wealth index in village there are
own following assets	5 (9.80%) (Low/Poorest)
Two-wheeler 26	17 (33.33%) (Second/Poor)
Television 23	17 (33.33%) (Middle/Medium)
Mobile 45	5 (9.80%) (Fourth/Richer)
Fridge 7	7 (13.73%) (Highest/Richest)
	Families.



AROGYA SWARAJ

People's Health in

Households with mobile phone: 7

People's Hand

Village Name: Sinsur (Chichoda) (67) Total Families: 18

• Census 2024

	Village	Under F	ive Child		
Total Male Female Sex-ratio		Total	Sex-ratio		
88	47	41	872	7	1333

Age group	0 to 5	5 to 14	15 to 45	45 to 60	Above 60
No. of individuals	7	14	47	11	9

- Population above 14(%): 67(76.14) Married (%) 41(61.19)
 Unmarried(%) 21(31.34)
- Family Planning Operations 5 (10.87%)
- <u>Literacy rate (%):</u> 59.26
 Literacy in Male (%): 65.91
 Literacy in Females (%): 51.35
- In Village 14(77.78%) family's main occupation is farming and 5(27.78%) families having no land or zero agricultural land.

Religion	Hindu	Muslim	Baudh	Other
Families	11	0	0	7
%	61.11	0.00	0.00	38.89

Total families own toilet: 5(27.78%)

Families who use toilet: 3(16.67%)

Education	Male	Female
1 to 4	4	3
5 to 7	8	3
8 to 10	11	7
11 to 12	6	6
Above 12	0	0
Illiterate	15	18
Total	44	37

Caste
ST-NT: 11 (61.11%)
SC: 0 (0.00%)
OBC: 7 (38.89%)
Other: 0 (0.00%)

• 13(72.22%) households have electricity.

Drinking		Well	Handpump	Тар	Reservoir/other
Water Source:	Households (multiple correct)	9	8	17	0
	%	50.00	44.44	94.44	0.00

- Families who use mosquito net (%): 13(72.22).
- Total mosquito nets in the village: 27
- In village total 65 Khat/Baaj are available and per family average is 4.
- Households who own Gotha/Cattle shed

Total	Inside	Outside
17	0	17

Ration Card	holders
Yellow 9	
Orange 9	
White 0	

4(22.22%) families have Ayushyaman Bharat and

0(0.00%) families have Mahatma Phule scheme card.

• Cooking Fuel

(multiple correct)

Fuel type	Challah/Coal	LPG/Electric
Families	17	2
%	94.44	11.11

Livestock

There are total of 68 livestock in Village. (Cow, Buffalo, Chicken, dog, etc)

Number of families who	As per wealth index in village there are
own following assets	7 (38.89%) (Low/Poorest)
Two-wheeler 8	6 (33.33%) (Second/Poor)
Television 2	4 (22.22%) (Middle/Medium)
Mobile 12	1 (5.56%) (Fourth/Richer)
Fridge 0	0 (0.00%) (Highest/Richest)
	Families.



AROGYA SWARAJ

People's Health in

People's Hand

Households with mobile phone: 49

Village Name: Rondawahi (68) Total Families: 76

• Census 2024

Village Population			Under F	ive Child	
Total	Male	Female	Sex-ratio	Total	Sex-ratio
418	197	221	1122	40	905

Age group	0 to 5	5 to 14	15 to 45	45 to 60	Above 60
No. of individuals	40	58	215	74	31

•	Population	above	14(%):	320(76.56)	Married	(%)	203(63	5.44)
		Unmar	ried(%)	100(31.25)				

- Family Planning Operations 37 (16.82%)
- Literacy rate (%): 65.87
 Literacy in Male (%): 73.30
 Literacy in Females (%): 59.41
- In Village 73(96.05%) family's main occupation is farming and 3(3.95%) families having no land or zero agricultural land.

Religion	Hindu	Muslim	Baudh	Other
Families	70	0	1	5
%	92.11	0.00	1.32	6.58

Total families own toilet: 9(11.84%)

Families who use toilet: 3(3.95%)

Education	Male	Female
1 to 4	28	35
5 to 7	31	25
8 to 10	50	43
11 to 12	17	16
Above 12	3	1
Illiterate	47	82
Total	176	202

1	
	<u>Caste</u>
	ST-NT: 70 (92.11%)
	SC: 1 (1.32%)
	OBC: 1 (1.32%)
	Other: 4 (5.26%)

• 71(93.42%) households have electricity.

Drinking		Well	Handpump	Тар	Reservoir/other
Water Source:	Households (multiple correct)	64	13	44	0
	%	84.21	17.11	57.89	0.00

- Families who use mosquito net (%): 76(100.00).
- Total mosquito nets in the village: 192
- In village total 280 Khat/Baaj are available and per family average is 4.
- Households who own Gotha/Cattle shed

Total	Inside	Outside
61	0	61

Ration Card	holders
Yellow 31	
Orange 41	
White 0	

8(10.53%) families have Ayushyaman Bharat and

0(0.00%) families have Mahatma Phule scheme card.

• Cooking Fuel

Fuel type	Challah/Coal	LPG/Electric
Families 73		6
%	96.05	7.89

(multiple correct)

Livestock

There are total of 257 livestock in Village. (Cow, Buffalo, Chicken, dog, etc)

Number of families who	As per wealth index in village there are
own following assets	28 (36.84%) (Low/Poorest)
Two-wheeler 33	25 (32.89%) (Second/Poor)
Television 11	16 (21.05%) (Middle/Medium)
Mobile 72	5 (6.58%) (Fourth/Richer)
Fridge 4	2 (2.63%) (Highest/Richest)
	Families.



AROGYA SWARAJ

People's Health in

Village Name: Pathargota (Gatta) (69) Total Families: 12 People's Hand

• Census 2024

	Village	e Populatio	Under Fi	ive Child	
Total Male Female Sex-ratio		Total	Sex-ratio		
58	27	31	1148	4	333

Age group	0 to 5	5 to 14	15 to 45	45 to 60	Above 60
No. of individuals	4	19	26	2	7

- Population above 14(%): 35(60.34) Married (%) 21(60.00)
 Unmarried(%) 11(31.43)
- Family Planning Operations 6 (25.00%)
- <u>Literacy rate (%):</u> 66.67
 Literacy in Male (%): 70.83
 Literacy in Females (%): 63.33
- In Village 10(83.33%) family's main occupation is farming and 2(16.67%) families having no land or zero agricultural land.

Religion	on Hindu Muslim		Baudh	Other	
Families	Families 12 0		0	0	
%	100.00	0.00	0.00	0.00	

Total families own toilet: 3(25.00%)

Families who use toilet: 1(8.33%)

Education	Male	Female
1 to 4	6	7
5 to 7	7	3
8 to 10	2	5
11 to 12	2	4
Above 12	0	0
Illiterate	7	11
Total	24	30

Caste			
ST-NT: 12 (100.00%)			
SC: 0 (0.00%)			
OBC: 0 (0.00%)			
Other: 0 (0.00%)			

• 8(66.67%) households have electricity.

• Drinking		Well	Handpump	Тар	Reservoir/other
Water Source:	Households (multiple correct)	1	0	11	0
	%	8.33	0.00	91.67	0.00

Households with

mobile phone: 10

- Families who use mosquito net (%): 12(100.00).
- Total mosquito nets in the village: 37
- In village total 46 Khat/Baaj are available and per family average is 4.
- Households who own Gotha/Cattle shed

Total	Inside	Outside
11	5	6

Ration Card	holders
Yellow 9	
Orange 2	
White 0	

4(33.33%) families have Ayushyaman Bharat and

0(0.00%) families have Mahatma Phule scheme card.

• Cooking Fuel

Fuel type	Challah/Coal	LPG/Electric
Families	12	0
%	100.00	0.00

(multiple correct)

Livestock

There are total of 55 livestock in Village. (Cow, Buffalo, Chicken, dog, etc)

Number of families who	As per wealth index in village there are
own following assets	8 (66.67%) (Low/Poorest)
Two-wheeler 7	3 (25.00%) (Second/Poor)
Television 1	1 (8.33%) (Middle/Medium)
Mobile 11	0 (0.00%) (Fourth/Richer)
Fridge 0	0 (0.00%) (Highest/Richest)
	Families.



AROGYA SWARAJ

People's Health in

Households with mobile phone: 25

People's Hand

Village Name: Kachkal (70) Total Families: 43

• Census 2024

Village Population			Under F	ive Child	
Total	Male	Female	Sex-ratio	Total	Sex-ratio
222	113	109	965	27	929

Age group	0 to 5	5 to 14	15 to 45	45 to 60	Above 60
No. of individuals	27	57	96	22	20

- Population above 14(%): 138(62.16) Married (%) 79(57.25)
 Unmarried(%) 44(31.88)
- Family Planning Operations 9 (9.57%)
- Literacy rate (%): 71.13
 Literacy in Male (%): 76.53
 Literacy in Females (%): 65.63
- In Village 43(100.00%) family's main occupation is farming and 2(4.65%) families having no land or zero agricultural land.

Religion	Hindu	Muslim	Baudh	Other
Families	43	0	0	0
%	100.00	0.00	0.00	0.00

Total families own toilet: 11(25.58%)
--------------------------------------	---

Families who use toilet: 1(2.33%)

Education	Male	Female
1 to 4	27	20
5 to 7	14	23
8 to 10	24	12
11 to 12	9	7
Above 12	1	1
Illiterate	23	33
Total	98	96

Caste	
ST-NT: 43 (100.00%)	
SC: 0 (0.00%)	
OBC: 0 (0.00%)	
Other: 0 (0.00%)	

• 12(27.91%) households have electricity.

Drinking	Well	Handpump	Тар	Reservoir/other
	useholds ple correct)	0	43	0
	% 0.00	0.00	100.00	0.00

- Families who use mosquito net (%): 1(2.33).
- Total mosquito nets in the village: 3
- In village total 122 Khat/Baaj are available and per family average is 3.
- Households who own Gotha/Cattle shed

Total	Inside	Outside
19	1	18

Ration Card	holders
Yellow 40	
Orange 3	
White 0	

13(30.23%) families have Ayushyaman Bharat and

0(0.00%) families have Mahatma Phule scheme card.

• Cooking Fuel

Fuel type	Challah/Coal	LPG/Electric
Families	43	1
%	100.00	2.33

(multiple correct)

Livestock

There are total of 154 livestock in Village. (Cow, Buffalo, Chicken, dog, etc)

Number of families who	As per wealth index in village there are
own following assets	30 (69.77%) (Low/Poorest)
Two-wheeler 29	8 (18.60%) (Second/Poor)
Television 4	3 (6.98%) (Middle/Medium)
Mobile 31	1 (2.33%) (Fourth/Richer)
Fridge 1	1 (2.33%) (Highest/Richest)
	Families.



AROGYA SWARAJ

People's Health in

People's Hand

Households with mobile phone: 13

Village Name: Tulmel (71) Total Families: 23

• Census 2024

Village Population				Under F	ive Child
Total	Male	Female	Sex-ratio	Total	Sex-ratio
121	57	64	1123	12	333

Age group	0 to 5	5 to 14	15 to 45	45 to 60	Above 60
No. of individuals	12	24	57	14	14

- Population above 14(%): 85(70.25) Married (%) 53(62.35)
 Unmarried(%) 25(29.41)
- Family Planning Operations 4 (6.67%)
- <u>Literacy rate (%):</u> 71.30
 Literacy in Male (%): 76.60
 Literacy in Females (%): 67.21
- In Village 23(100.00%) family's main occupation is farming and 0(0.00%) families having no land or zero agricultural land.

Religion	Hindu	Muslim	Baudh	Other
Families	23	0	0	0
%	100.00	0.00	0.00	0.00

Total families own toilet: 1(4.35%)

Families who use toilet: 1(4.35%)

Education	Male	Female
1 to 4	8	12
5 to 7	8	12
8 to 10	13	11
11 to 12	7	6
Above 12	0	0
Illiterate	11	20
Total	47	61

Caste	
ST-NT: 23 (100.00%)	
SC: 0 (0.00%)	
OBC: 0 (0.00%)	
Other: 0 (0.00%)	

• 5(21.74%) households have electricity.

Water Source: Households 0 0 23 0	other	Reservoir/oth	Тар	Handpump	Well		Drinking
(multiple correct)		0	23	0	0	Households (multiple correct)	Water Source:
% 0.00 0.00 100.00 0.00		0.00	100.00	0.00	0.00	%	

- Families who use mosquito net (%): 6(26.09).
- Total mosquito nets in the village: 14
- In village total 65 Khat/Baaj are available and per family average is 3.
- Households who own Gotha/Cattle shed

Total	Inside	Outside
17	6	11

Ration Card	holders
Yellow 22	
Orange 1	
White 0	

2(8.70%) families have Ayushyaman Bharat and

0(0.00%) families have Mahatma Phule scheme card.

• Cooking Fuel

(multiple correct)

Fuel type	Challah/Coal	LPG/Electric
Families	23	0
%	100.00	0.00

Livestock

There are total of 111 livestock in Village. (Cow, Buffalo, Chicken, dog, etc)

Number of families who	As per wealth index in village there are
own following assets	14 (60.87%) (Low/Poorest)
Two-wheeler 19	6 (26.09%) (Second/Poor)
Television 0	1 (4.35%) (Middle/Medium)
Mobile 16	2 (8.70%) (Fourth/Richer)
Fridge 0	0 (0.00%) (Highest/Richest)
_	Families.



AROGYA SWARAJ

People's Health in

People's Hand

Households with mobile phone: 6

Village Name: Yedsagondi (72) Total Families: 14

• Census 2024

	Village	e Populatio	n	Under Fi	ive Child
Total	Male	Female	Sex-ratio	Total	Sex-ratio
92	41	51	1244	10	1500

Age group	0 to 5	5 to 14	15 to 45	45 to 60	Above 60
No. of individuals	10	24	44	9	5

•	Population	above	14(%):	58(63.04)	Married	(%)	33(56.9	90)
		Unmai	ried(%)	21(36.21)				

- Family Planning Operations 2 (5.41%)
- Literacy rate (%): 73.17
 Literacy in Male (%): 70.27
 Literacy in Females (%): 75.56
- In Village 14(100.00%) family's main occupation is farming and 0(0.00%) families having no land or zero agricultural land.

Religion	Hindu	Muslim	Baudh	Other
Families	14	0	0	0
%	100.00	0.00	0.00	0.00

Total families own toilet: 12(85.71%)

Families who use toilet: 9(64.29%)

Education	Male	Female
1 to 4	7	10
5 to 7	3	9
8 to 10	8	7
11 to 12	7	7
Above 12	1	1
Illiterate	11	11
Total	37	45

Caste	
ST-NT: 14 (100.00%)	
SC: 0 (0.00%)	
OBC: 0 (0.00%)	
Other: 0 (0.00%)	

• 4(28.57%) households have electricity.

Water Source:Households (multiple correct)50100	other/
% 35.71 0.00 71.43 0.00	

- Families who use mosquito net (%): 13(92.86).
- Total mosquito nets in the village: 40
- In village total 54 Khat/Baaj are available and per family average is 4.
- Households who own Gotha/Cattle shed

Total	Inside	Outside
11	1	10

Ration Car	d holders
Yellow 13	
Orange	
White 0	

3(21.43%) families have Ayushyaman Bharat and

0(0.00%) families have Mahatma Phule scheme card.

• Cooking Fuel

Fuel type	Challah/Coal	LPG/Electric
Families	14	0
%	100.00	0.00

Livestock

There are total of 62 livestock in Village. (Cow, Buffalo, Chicken, dog, etc)

As per wealth index in village there are
8 (57.14%) (Low/Poorest)
2 (14.29%) (Second/Poor)
2 (14.29%) (Middle/Medium)
0 (0.00%) (Fourth/Richer)
2 (14.29%) (Highest/Richest)
Families.



AROGYA SWARAJ

People's Health in

Households with mobile phone: 25

People's Hand

Village Name: Ghodezhari (73) Total Families: 37

• Census 2024

Village Population			Under F	ive Child	
Total Male Female Sex-ratio		Total	Sex-ratio		
227	120	107	892	22	571

Age group	0 to 5	5 to 14	15 to 45	45 to 60	Above 60
No. of individuals	22	39	112	30	24

•	Population	above	14(%):	166(73.13)	Married	(%)	84(50.6	60)
		Unmai	ried(%)	69(41.57)				

- Family Planning Operations 12 (12.37%)
- Literacy rate (%): 66.67
 Literacy in Male (%): 72.38
 Literacy in Females (%): 60.61
- In Village 37(100.00%) family's main occupation is farming and 2(5.41%) families having no land or zero agricultural land.

Religion	Hindu	Muslim	Baudh	Other
Families	37	0	0	0
%	100.00	0.00	0.00	0.00

Total families own toilet: 27(72.97%)

Families who use toilet: 9(24.32%)

Education	Male	Female
1 to 4	14	13
5 to 7	20	16
8 to 10	30	22
11 to 12	9	8
Above 12	3	1
Illiterate	29	39
Total	105	99

<u>(</u>	Caste
ST-NT: 37	. ,
SC: 0 (0.	00%)
OBC: 0 (0.00%)
	(0.00%)

^{• 13(35.14%)} households have electricity.

• Drinking		Well	Handpump	Тар	Reservoir/other
Water Source:	Households (multiple correct)	0	0	37	0
	%	0.00	0.00	100.00	0.00

- Families who use mosquito net (%): 29(78.38).
- Total mosquito nets in the village: 82
- In village total 161 Khat/Baaj are available and per family average is 4.
- Households who own Gotha/Cattle shed

Total	Inside	Outside
34	7	27

Ration Card	holders
Yellow 36	
Orange 1	
White 0	

36(97.30%) families have Ayushyaman Bharat and

0(0.00%) families have Mahatma Phule scheme card.

• Cooking Fuel

Fuel type	Challah/Coal	LPG/Electric
Families	37	2
%	100.00	5.41

(multiple correct)

Livestock

There are total of 168 livestock in Village. (Cow, Buffalo, Chicken, dog, etc)

In Village 0 (0.00%) families don't have single livestock.

Number of families who	As per wealth index in village there are
own following assets	22 (59.46%) (Low/Poorest)
Two-wheeler 9	9 (24.32%) (Second/Poor)
Television 0	4 (10.81%) (Middle/Medium)
Mobile 30	2 (5.41%) (Fourth/Richer)
Fridge 0	0 (0.00%) (Highest/Richest)
	Families.



AROGYA SWARAJ

People's Health in

Households with mobile phone: 14

Village Name: Kupaner (74) Total Families: 21
People's Hand

• Census 2024

Village Population			Under Fi	ive Child	
Total Male Female Sex-ratio		Total	Sex-ratio		
115	54	61	1130	5	667

Age group	0 to 5	5 to 14	15 to 45	45 to 60	Above 60
No. of individuals	5	31	57	11	11

- Population above 14(%): 79(68.70) Married (%) 40(50.63)
 Unmarried(%) 26(32.91)
- Family Planning Operations 12 (22.64%)
- <u>Literacy rate (%):</u> 71.82
 Literacy in Male (%): 80.39
 Literacy in Females (%): 64.41
- In Village 21(100.00%) family's main occupation is farming and 0(0.00%) families having no land or zero agricultural land.

Religion	Hindu	Muslim	Baudh	Other
Families	21	0	0	0
%	100.00	0.00	0.00	0.00

Total families own toilet: 6(28.57%)

Families who use toilet: 3(14.29%)

	1	
Education	Male	Female
1 to 4	13	10
5 to 7	8	14
8 to 10	10	9
11 to 12	10	5
Above 12	0	0
Illiterate	10	21
Total	51	59

	Caste
	-NT: 20 (95.24%)
SC	: 0 (0.00%)
OB	C: 1 (4.76%)
Oth	ner: 0 (0.00%)

• 15(71.43%) households have electricity.

Water Source: Households 0 0 21 0	Drinking		Well	Handpump	Тар	Reservoir/other
(multiple correct)	Water Source:	Households (multiple correct)	0	0	21	0
% 0.00 0.00 100.00 0.00		%	0.00	0.00	100.00	0.00

- Families who use mosquito net (%): 21(100.00).
- Total mosquito nets in the village: 62
- In village total 79 Khat/Baaj are available and per family average is 4.
- Households who own Gotha/Cattle shed

Total	Inside	Outside
19	3	16

Ration Card	holders
Yellow 18	
Orange 3	
White 0	

18(85.71%) families have Ayushyaman Bharat and

0(0.00%) families have Mahatma Phule scheme card.

• Cooking Fuel

Fuel type	Challah/Coal	LPG/Electric
Families	21	0
%	100.00	0.00

(multiple correct)

Livestock

There are total of 99 livestock in Village. (Cow, Buffalo, Chicken, dog, etc)

In Village 0 (0.00%) families don't have single livestock.

Number of families who	As per wealth index in village there are
own following assets	7 (33.33%) (Low/Poorest)
Two-wheeler 17	8 (38.10%) (Second/Poor)
Television 5	3 (14.29%) (Middle/Medium)
Mobile 17	2 (9.52%) (Fourth/Richer)
Fridge 0	1 (4.76%) (Highest/Richest)
Ĵ	Families.



AROGYA SWARAJ

People's Health in

People's Hand

Households with mobile phone: 80

Village Name: Kondawahi (75) Total Families: 133

• Census 2024

	Village	Under F	ive Child		
Total	Male	Female	Sex-ratio	Total	Sex-ratio
758	373	385	1032	59	1107

Age group	0 to 5	5 to 14	15 to 45	45 to 60	Above 60
No. of individuals	59	145	370	111	73

•	Population	above	14(%):	554(73.09)	Married	(%)	339(61	.19)
		Unmar	ried(%)	177(31.95)				

- Family Planning Operations 84 (22.28%)
- <u>Literacy rate (%):</u> 64.71
 Literacy in Male (%): 70.43
 Literacy in Females (%): 59.09
- In Village 131(98.50%) family's main occupation is farming and 6(4.51%) families having no land or zero agricultural land.

Religion	Hindu	Muslim	Baudh	Other
Families	133	0	0	0
%	100.00	0.00	0.00	0.00

Total families own toilet: 109(81.95%)

Families who use toilet: 66(49.62%)

<u>Caste</u>
ST-NT: 132 (99.25%)
SC: 0 (0.00%)
OBC: 0 (0.00%)
Other: 1 (0.75%)

• 73(54.89%) households have electricity.

•	Drinking		Well	Handpump	Тар	Reservoir/other
	Water Source:	Households (multiple correct)	112	20	0	0
		%	84.21	15.04	0.00	0.00

Education	Male	Female
1 to 4	70	49
5 to 7	44	47
8 to 10	64	68
11 to 12	46	32
Above 12	19	12
Illiterate	102	144
Total	345	352

- Families who use mosquito net (%): 108(81.20).
- Total mosquito nets in the village: 260
- In village total 526 Khat/Baaj are available and per family average is 4.
- Households who own Gotha/Cattle shed

Total	Inside	Outside
114	19	95

Ration	Card	holders
Yellow	131	
Orange	0	
White	0	

71(53.38%) families have Ayushyaman Bharat and

0(0.00%) families have Mahatma Phule scheme card.

• Cooking Fuel

Fuel type	Challah/Coal	LPG/Electric
Families	132	8
%	99.25	6.02

(multiple correct)

Livestock

There are total of 629 livestock in Village. (Cow, Buffalo, Chicken, dog, etc)

In Village 1 (0.75%) families don't have single livestock.

Number of families who	As per wealth index in village there are
own following assets	43 (32.33%) (Low/Poorest)
Two-wheeler 77	33 (24.81%) (Second/Poor)
Television 34	29 (21.80%) (Middle/Medium)
Mobile 107	18 (13.53%) (Fourth/Richer)
Fridge 1	10 (7.52%) (Highest/Richest)
	Families.



AROGYA SWARAJ

People's Health in

People's Hand

Households with mobile phone: 165

Village Name: Heti (76) Total Families: 200

• Census 2024

Village Population			Under Fi	ive Child	
Total Male Female Sex-ratio		Total	Sex-ratio		
858	421	437	1038	56	867

Age group	0 to 5	5 to 14	15 to 45	45 to 60	Above 60
No. of individuals	56	120	435	147	100

Unmarried(%) 190(27.86)	ation
• Population above 14(%): 682(79.49) Married (%) 411(60.26)

- Family Planning Operations 160 (32.52%)
- Literacy rate (%): 80.52
 Literacy in Male (%): 88.75
 Literacy in Females (%): 72.68
- In Village 139(69.50%) family's main occupation is farming and 62(31.00%) families having no land or zero agricultural land.

Religion	Hindu	Muslim	Baudh	Other
Families	200	0	0	0
%	100.00	0.00	0.00	0.00

<u>Caste</u>	
ST-NT: 143 (71.50%)	
SC: 0 (0.00%)	
OBC: 18 (9.00%)	
Other: 39 (19.50%)	

Male

52

45

119

77

54

44

391

1 to 4

5 to 7

8 to 10

11 to 12

Above 12

Illiterate

Total

Female

58

52

91

65

32

112

410

Total families own toilet: 89(44.50%)

Families who use toilet: 72(36.00%)

• 181(90.50%) households have electricity.

Water Source:Households (multiple correct)1112940%55.501.0047.000.00	•	Drinking		Well	Handpump	Тар	Reservoir/other
		Water Source:		111	2	94	0
70 33.30 1.00 47.00 0.00			%	55.50	1.00	47.00	0.00

- Families who use mosquito net (%): 91(45.50).
- Total mosquito nets in the village: 222
- In village total 581 Khat/Baaj are available and per family average is 3.
- Households who own Gotha/Cattle shed

Total	Inside	Outside
79	10	69

Ration Ca	ard	holders
Yellow 1	40	
Orange	34	
White 2		

83(41.50%) families have Ayushyaman Bharat and

1(0.50%) families have Mahatma Phule scheme card.

• Cooking Fuel

Fuel type Challah/Co		LPG/Electric
Families	183	126
%	91.50	63.00

(multiple correct)

Livestock

There are total of 312 livestock in Village. (Cow, Buffalo, Chicken, dog, etc)

In Village 45 (22.50%) families don't have single livestock.

Number of families who	As per wealth index in village there are
own following assets	14 (7.00%) (Low/Poorest)
Two-wheeler 89	25 (12.50%) (Second/Poor)
Television 92	41 (20.50%) (Middle/Medium)
Mobile 172	45 (22.50%) (Fourth/Richer)
Fridge 42	75 (37.50%) (Highest/Richest)
	Families.



AROGYA SWARAJ

People's Health in

People's Hand

Village Name: Godlawahi Tola (77) Total Families: 109

• Census 2024

	Village	Under F	ive Child		
Total	Male	Female	Sex-ratio	Total	Sex-ratio
556	279	277	993	56	1333

Age group	0 to 5	5 to 14	15 to 45	45 to 60	Above 60
No. of individuals	56	87	294	85	34

•	Population	above	14(%):	413(74.28)	Married	(%)	251(60.7	77)
		Unmar	ried(%)	134(32.45)			_ .	

- Family Planning Operations 60 (21.51%)
- <u>Literacy rate (%):</u> 68.81
 Literacy in Male (%): 76.77
 Literacy in Females (%): 60.49
- In Village 104(95.41%) family's main occupation is farming and 5(4.59%) families having no land or zero agricultural land.

Religion	Hindu	Muslim	Baudh	Other
Families	109	0	0	0
%	100.00	0.00	0.00	0.00

Total families own toilet: 23(21.10%)

Families who use toilet: 16(14.68%)

<u>Caste</u>					
ST-NT: 108 (99.08%)					
SC: 1 (0.92%)					
OBC: 0 (0.00%)					
Other: 0 (0.00%)					

• 80(73.39%) households have electricity.

Г

Water Source:Households (multiple correct)7535	0	0
% 68.81 32.11	0.00	0.00

Households with mobile phone: 39

Education	Male	Female
1 to 4	50	33
5 to 7	42	31
8 to 10	64	60
11 to 12	28	16
Above 12	11	7
Illiterate	59	96
Total	254	243

- Families who use mosquito net (%): 31(28.44).
- Total mosquito nets in the village: 67
- In village total 383 Khat/Baaj are available and per family average is 4.
- Households who own Gotha/Cattle shed

Total	Inside	Outside
74	3	71

Ration Card	holders
Yellow 68	
Orange 16	
White 0	

85(77.98%) families have Ayushyaman Bharat and

0(0.00%) families have Mahatma Phule scheme card.

• Cooking Fuel

Fuel type	Challah/Coal	LPG/Electric
Families	108	9
%	99.08	8.26

Livestock

There are total of 333 livestock in Village. (Cow, Buffalo, Chicken, dog, etc)

In Village 13 (11.93%) families don't have single livestock.

Number of families who	As per wealth index in village there are
own following assets	52 (47.71%) (Low/Poorest)
Two-wheeler 43	27 (24.77%) (Second/Poor)
Television 25	21 (19.27%) (Middle/Medium)
Mobile 64	7 (6.42%) (Fourth/Richer)
Fridge 2	2 (1.83%) (Highest/Richest)
Ŭ	Families.



AROGYA SWARAJ

People's Health in

People's Hand

Households with mobile phone: 5

Village Name: Hipaner (78) Total Families: 27

• Census 2024

Village Population			Under F	ive Child	
Total	Male	Female	Sex-ratio	Total	Sex-ratio
140	73	67	918	20	818

Age group	0 to 5	5 to 14	15 to 45	45 to 60	Above 60
No. of individuals	20	25	70	12	13

- Population above 14(%): 95(67.86) Married (%) 57(60.00)
 Unmarried(%) 29(30.53)
- Family Planning Operations 20 (30.30%)
- <u>Literacy rate (%):</u> 65.55
 Literacy in Male (%): 70.97
 Literacy in Females (%): 59.65
- In Village 26(96.30%) family's main occupation is farming and 1(3.70%) families having no land or zero agricultural land.

Religion	Hindu	Muslim	Baudh	Other
Families	27	0	0	0
%	100.00	0.00	0.00	0.00

%	100.00	0.00	0.00	0.00	OB
Total far	milies ow	n toilet:	16(59.26%)		Oth

Families who use toilet: 3(11.11%)

Education	Male	Female
1 to 4	15	11
5 to 7	9	9
8 to 10	17	11
11 to 12	2	2
Above 12	1	1
Illiterate	18	23
Total	62	57

Caste
ST-NT: 27 (100.00%)
SC: 0 (0.00%) OBC: 0 (0.00%)
OBC: 0 (0.00%)
Other: 0 (0.00%)

• 17(62.96%) households have electricity.

• Drinking		Well	Handpump	Тар	Reservoir/other
Water Source:	Households (multiple correct)	7	1	21	0
	%	25.93	3.70	77.78	0.00
					•

- Families who use mosquito net (%): 1(3.70).
- Total mosquito nets in the village: 3
- In village total 94 Khat/Baaj are available and per family average is 3.
- Households who own Gotha/Cattle shed

Total	Inside	Outside
20	0	20

Ration Ca	rd holders	
Yellow 22	2	
Orange	0	
White 0		

23(85.19%) families have Ayushyaman Bharat and

0(0.00%) families have Mahatma Phule scheme card.

• Cooking Fuel

Fuel type	Challah/Coal	LPG/Electric	
Families	27	0	
%	100.00	0.00	

Livestock

There are total of 107 livestock in Village. (Cow, Buffalo, Chicken, dog, etc)

In Village 2 (7.41%) families don't have single livestock.

Number of families who	As per wealth index in village there are
own following assets	13 (48.15%) (Low/Poorest)
Two-wheeler 15	10 (37.04%) (Second/Poor)
Television 1	4 (14.81%) (Middle/Medium)
Mobile 18	0 (0.00%) (Fourth/Richer)
Fridge 0	0 (0.00%) (Highest/Richest)
5	Families.

(multiple correct)



AROGYA SWARAJ

People's Health in

Households with mobile phone: 1

People's Hand

Village Name: Tahkapar (79) Total Families: 5

• Census 2024

Village Population			Under F	ive Child	
Total	Male	Female	Sex-ratio	Total	Sex-ratio
31	11	20	1818	3	2000

Age group	0 to 5	5 to 14	15 to 45	45 to 60	Above 60
No. of individuals	3	9	15	4	0

- Population above 14(%): 19(61.29) Married (%) 12(63.16)
 Unmarried(%) 7(36.84)
- Family Planning Operations 3 (25.00%)
- <u>Literacy rate (%):</u> 82.14
 Literacy in Male (%): 70.00
 Literacy in Females (%): 88.89
- In Village 5(100.00%) family's main occupation is farming and 0(0.00%) families having no land or zero agricultural land.

Religion	Hindu	Muslim	Baudh	Other
Families	5	0	0	0
%	100.00	0.00	0.00	0.00

	Total	families	own	toilet:	2(40.00%)
--	-------	----------	-----	---------	-----------

Families who use toilet: 1(20.00%)

Education	Male	Female
1 to 4	2	6
5 to 7	2	5
8 to 10	3	5
11 to 12	0	0
Above 12	0	0
Illiterate	3	2
Total	10	18

Caste
ST-NT: 5 (100.00%)
SC: 0 (0.00%)
OBC: 0 (0.00%)
Other: 0 (0.00%)

• 5(100.00%) households have electricity.

•	Drinking		Well	Handpump	Тар	Reservoir/other
Water Source:	Households (multiple correct)	5	0	1	0	
		%	100.00	0.00	20.00	0.00

- Families who use mosquito net (%): 1(20.00).
- Total mosquito nets in the village: 3
- In village total 17 Khat/Baaj are available and per family average is 3.
- Households who own Gotha/Cattle shed

Total	Inside	Outside
5	0	5

Ration Card	holders
Yellow 4	
Orange 1	
White 0	

5(100.00%) families have Ayushyaman Bharat and

0(0.00%) families have Mahatma Phule scheme card.

• Cooking Fuel

(multiple	correct)

Fuel type Challah/Coal		LPG/Electric	
Families 5		0	
%	100.00	0.00	

Livestock

There are total of 23 livestock in Village. (Cow, Buffalo, Chicken, dog, etc)

In Village 0 (0.00%) families don't have single livestock.

Number of families who	As per wealth index in village there are			
own following assets	0 (0.00%) (Low/Poorest)			
Two-wheeler 3	3 (60.00%) (Second/Poor)			
Television 0	2 (40.00%) (Middle/Medium)			
Mobile 2	0 (0.00%) (Fourth/Richer)			
Fridge 0	0 (0.00%) (Highest/Richest)			
Ŭ	Families.			



AROGYA SWARAJ

People's Health in

People's Hand

Households with mobile phone: 12

Village Name: Padaboriya (80) Total Families: 18

• Census 2024

Village Population			Under F	ive Child	
Total	otal Male Female Sex-ratio		Total	Sex-ratio	
79	40	39	975	10	667

Age group	0 to 5	5 to 14	15 to 45	45 to 60	Above 60
No. of individuals	10	13	39	7	10

- Population above 14(%): 56(70.89) Married (%) 37(66.07)
 Unmarried(%) 14(25.00)
- Family Planning Operations 3 (7.14%)
- Literacy rate (%): 68.18
 Literacy in Male (%): 67.65
 Literacy in Females (%): 68.75
- In Village 17(94.44%) family's main occupation is farming and 0(0.00%) families having no land or zero agricultural land.

Religion	Hindu	Muslim	Baudh	Other
Families	17	0	0	1
%	94.44	0.00	0.00	5.56

Total families own toilet: 0(0.00%)

Families who use toilet: 0(0.00%)

Education	Male	Female
1 to 4	3	6
5 to 7	11	4
8 to 10	6	7
11 to 12	3	5
Above 12	0	0
Illiterate	11	10
Total	34	32

Caste		
ST-NT: 18 (100.00%)		
SC: 0 (0.00%)		
OBC: 0 (0.00%)		
Other: 0 (0.00%)		

• 12(66.67%) households have electricity.

Drinking		Well	Handpump	Тар	Reservoir/other
Water Source:	Households (multiple correct)	0	0	18	0
	%	0.00	0.00	100.00	0.00

- Families who use mosquito net (%): 9(50.00).
- Total mosquito nets in the village: 21
- In village total 52 Khat/Baaj are available and per family average is 3.
- Households who own Gotha/Cattle shed

Total	Inside	Outside
6	0	6

Ration	Card	holders
Yellow	18	
Orange	0	
White	0	

1(5.56%) families have Ayushyaman Bharat and

0(0.00%) families have Mahatma Phule scheme card.

• Cooking Fuel

Fuel type	Challah/Coal	LPG/Electric
Families	18	0
%	100.00	0.00

(multiple correct)

Livestock

There are total of 69 livestock in Village. (Cow, Buffalo, Chicken, dog, etc)

In Village 0 (0.00%) families don't have single livestock.

Number of families who	As per wealth index in village there are
own following assets	10 (55.56%) (Low/Poorest)
Two-wheeler 16	4 (22.22%) (Second/Poor)
Television 1	3 (16.67%) (Middle/Medium)
Mobile 15	0 (0.00%) (Fourth/Richer)
Fridge 1	1 (5.56%) (Highest/Richest)
	Families.



Village Name: Pathargota (Karwafa) (81) Total Families: 14

AROGYA SWARAJ

People's Health in

People's Hand

Households with mobile phone: 5

• Census 2024

Village Population		Under F	ive Child		
Total	Male	Female	Sex-ratio	Total	Sex-ratio
82	46	36	783	10	667

 Age group
 0 to 5
 5 to 14
 15 to 45
 45 to 60
 Above 60

 No. of individuals
 10
 11
 47
 6
 8

- Population above 14(%): 61(74.39) Married (%) 34(55.74)
 Unmarried(%) 21(34.43)
- Family Planning Operations 5 (12.50%)
- <u>Literacy rate (%):</u> 72.22
 Literacy in Male (%): 82.50
 Literacy in Females (%): 59.38
- In Village 12(85.71%) family's main occupation is farming and 2(14.29%) families having no land or zero agricultural land.

Religion	Hindu	Muslim	Baudh	Other
Families	13	0	0	1
%	92.86	0.00	0.00	7.14

Total families own toilet: 0(0.00%)

Families who use toilet: 0(0.00%)

Education	Male	Female
1 to 4	7	3
5 to 7	3	6
8 to 10	12	6
11 to 12	8	4
Above 12	3	0
Illiterate	7	13
Total	40	32

Caste
ST-NT: 14 (100.00%)
SC: 0 (0.00%)
OBC: 0 (0.00%)
Other: 0 (0.00%)

9(64.29%) households have electricity.

•	Drinking		Well	Handpump	Тар	Reservoir/other
	Water Source:	Households (multiple correct)	12	1	2	0
		%	85.71	7.14	14.29	0.00

- Families who use mosquito net (%): 13(92.86).
- Total mosquito nets in the village: 51
- In village total 52 Khat/Baaj are available and per family average is 4.
- Households who own Gotha/Cattle shed

Total	Inside	Outside
12	0	12

Ration Card	holders
Yellow 9	
Orange 2	
White 0	

1(7.14%) families have Ayushyaman Bharat and

0(0.00%) families have Mahatma Phule scheme card.

• Cooking Fuel

Fuel type	Challah/Coal	LPG/Electric
Families	13	1
%	92.86	7.14

(multiple correct)

Livestock

There are total of 52 livestock in Village. (Cow, Buffalo, Chicken, dog, etc)

In Village 1 (7.14%) families don't have single livestock.

Number of families who	As per wealth index in village there are
own following assets	10 (71.43%) (Low/Poorest)
Two-wheeler 9	3 (21.43%) (Second/Poor)
Television 2	0 (0.00%) (Middle/Medium)
Mobile 9	1 (7.14%) (Fourth/Richer)
Fridge 0	0 (0.00%) (Highest/Richest)
	Families.



AROGYA SWARAJ

People's Health in

People's Hand

Households with mobile phone: 29

Village Name: Talodhi (82) Total Families: 44

• Census 2024

Village Population			Under Fi	ive Child	
Total Male Female Sex-ratio			Total	Sex-ratio	
202	106	96	906	6	1000

Age group	0 to 5	5 to 14	15 to 45	45 to 60	Above 60
No. of individuals	6	41	91	42	22

•	Population	above	14(%):	155(76.73)	Married	(%)	105(67.74)
		Unmar	ried(%)	41(26.45)			

- Family Planning Operations 23 (20.18%) ٠
- Literacy rate (%): 67.69 Literacy in Male (%): 76.70 Literacy in Females (%): 57.61
- In Village 42(95.45%) family's main occupation is farming and 2(4.55%) families having no land or zero agricultural land.

Religion	Hindu	Muslim	Baudh	Other
Families	44	0	0	0
%	100.00	0.00	0.00	0.00

Total families own toilet: 18(40.91%)

Families who use toilet: 6(13.64%)

<u>Caste</u>						
ST-NT: 44 (100.00%)						
SC: 0 (0.00%)						
OBC: 0 (0.00%)						
Other: 0 (0.00%)						

• 44(100.00%) households have electricity.

Illiterate

Total

Well Handpump Тар **Reservoir/other** Drinking • Households Water Source: 18 0 0 43 (multiple correct) % 40.91 0.00 97.73 0.00

(<i>'</i>		
Education	Male	Female
1 to 4	18	12
5 to 7	10	7
8 to 10	21	21
11 to 12	16	8
Above 12	14	5

24

103

39

92

- Families who use mosquito net (%): 37(84.09).
- Total mosquito nets in the village: 97
- In village total 183 Khat/Baaj are available and per family average is 4.
- Households who own Gotha/Cattle shed

Total	Inside	Outside
35	26	9

Ration Card	holders
Yellow 36	
Orange 6	
White 0	

29(65.91%) families have Ayushyaman Bharat and

0(0.00%) families have Mahatma Phule scheme card.

• Cooking Fuel

Fuel type Challah/Coal		LPG/Electric	
Families	44	17	
%	100.00	38.64	

(multiple correct)

Livestock

There are total of 143 livestock in Village. (Cow, Buffalo, Chicken, dog, etc)

In Village 1 (2.27%) families don't have single livestock.

Number of families who	As per wealth index in village there are
own following assets	1 (2.27%) (Low/Poorest)
Two-wheeler 25	9 (20.45%) (Second/Poor)
Television 23	17 (38.64%) (Middle/Medium)
Mobile 37	11 (25.00%) (Fourth/Richer)
Fridge 0	6 (13.64%) (Highest/Richest)
	Families.



AROGYA SWARAJ

People's Health in

People's Hand

Village Name: Hanpayli (83) Total Families: 27

• Census 2024

Village Population				Under F	ive Child
Total Male Female Sex-ratio			Total	Sex-ratio	
120	62	58	935	4	0

Age group	0 to 5	5 to 14	15 to 45	45 to 60	Above 60
No. of individuals	4	18	70	17	11

- Population above 14(%): 98(81.67) Married (%) 50(51.02)
 Unmarried(%) 40(40.82)
- Family Planning Operations 16 (27.59%)
- <u>Literacy rate (%):</u> 71.30
 Literacy in Male (%): 83.61
 Literacy in Females (%): 57.41
- In Village 26(96.30%) family's main occupation is farming and 2(7.41%) families having no land or zero agricultural land.

Religion	Hindu	Muslim	Baudh	Other
Families	27	0	0	0
%	100.00	0.00	0.00	0.00

	21 (77.78%)
SC:	0 (0.00%)
OBC:	6 (22.22%)
Other:	0 (0.00%)

• 18(66.67%) households have electricity.

•	Drinking		Well	Handpump	Тар	Reservoir/other
	Water Source:	Households (multiple correct)	0	16	17	0
		%	0.00	59.26	62.96	0.00

Households with mobile phone: 18

Education	Male	Female
1 to 4	7	8
5 to 7	4	5
8 to 10	25	5
11 to 12	12	8
Above 12	3	5
Illiterate	10	23
Total	61	54

Caste

Total families own toilet: 16(59.26%) Families who use toilet: 13(48.15%)

- Families who use mosquito net (%): 25(92.59).
- Total mosquito nets in the village: 65
- In village total 68 Khat/Baaj are available and per family average is 3.
- Households who own Gotha/Cattle shed

Total	Inside	Outside
18	0	18

Ration Card	holders
Yellow 12	
Orange 3	
White 0	

21(77.78%) families have Ayushyaman Bharat and

0(0.00%) families have Mahatma Phule scheme card.

• Cooking Fuel

Fuel type Challah/Coal		LPG/Electric
Families	27	7
%	100.00	25.93

(multiple correct)

Livestock

There are total of 81 livestock in Village. (Cow, Buffalo, Chicken, dog, etc)

In Village 2 (7.41%) families don't have single livestock.

Number of families who	As per wealth index in village there are
own following assets	9 (33.33%) (Low/Poorest)
Two-wheeler 17	4 (14.81%) (Second/Poor)
Television 8	5 (18.52%) (Middle/Medium)
Mobile 21	6 (22.22%) (Fourth/Richer)
Fridge 2	3 (11.11%) (Highest/Richest)
	Families.



AROGYA SWARAJ

People's Health in

People's Hand

Households with mobile phone: 5

Village Name: Gumdi (84) Total Families: 8

• Census 2024

Village Population			Under F	ive Child	
Total	Male	Female	Sex-ratio	Total	Sex-ratio
35	13	22	1692	4	3000

Age group	0 to 5	5 to 14	15 to 45	45 to 60	Above 60
No. of individuals	4	7	19	3	2

- Population above 14(%): 24(68.57) Married (%) 14(58.33)
 Unmarried(%) 5(20.83)
- Family Planning Operations 2 (10.53%)
- Literacy rate (%): 80.65
 Literacy in Male (%): 91.67
 Literacy in Females (%): 73.68
- In Village 8(100.00%) family's main occupation is farming and 0(0.00%) families having no land or zero agricultural land.

Religion	Hindu	Muslim	Baudh	Other
Families	8	0	0	0
%	100.00	0.00	0.00	0.00

Total families own toilet: 6(75.00%)

Families who use toilet: 6(75.00%)

Education	Male	Female
1 to 4	2	6
5 to 7	1	3
8 to 10	5	1
11 to 12	3	4
Above 12	0	0
Illiterate	1	5
Total	12	19

Caste	
ST-NT: 8 (100.00%)
SC: 0 (0.00%)	
OBC: 0 (0.00%)	
Other: 0 (0.00%))

• 7(87.50%) households have electricity.

Water Source:Households (multiple correct)0025%0.000.0025.0062.50	•	Drinking		Well	Handpump	Тар	Reservoir/other
		Water Source:		0	0	2	5
70 0.00 0.00 20.00 02.00			%	0.00	0.00	25.00	62.50

- Families who use mosquito net (%): 8(100.00).
- Total mosquito nets in the village: 17
- In village total 21 Khat/Baaj are available and per family average is 3.
- Households who own Gotha/Cattle shed

Total	Inside	Outside
6	0	6

Ration Card	holders
Yellow 4	
Orange 1	
White 0	

3(37.50%) families have Ayushyaman Bharat and

0(0.00%) families have Mahatma Phule scheme card.

• Cooking Fuel

(multiple correct)

	Fuel type	Challah/Coal	LPG/Electric	
Families		8	1	
	%	100.00	12.50	

Livestock

There are total of 38 livestock in Village. (Cow, Buffalo, Chicken, dog, etc)

In Village 0 (0.00%) families don't have single livestock.

Number of families who	As per wealth index in village there are
own following assets	2 (25.00%) (Low/Poorest)
Two-wheeler 4	2 (25.00%) (Second/Poor)
Television 0	1 (12.50%) (Middle/Medium)
Mobile 7	2 (25.00%) (Fourth/Richer)
Fridge 0	1 (12.50%) (Highest/Richest)
	Families.



AROGYA SWARAJ

People's Health in

People's Hand

Households with mobile phone: 4

Village Name: Ladzora (85) Total Families: 5

• Census 2024

Village Population				Under F	ive Child
Total Male Female Sex-ratio		Total	Sex-ratio		
30	12	18	1500	6	500

Age group	0 to 5	5 to 14	15 to 45	45 to 60	Above 60
No. of individuals	6	3	16	3	2

- Population above 14(%): 21(70.00) Married (%) 14(66.67)
 Unmarried(%) 6(28.57)
- Family Planning Operations 3 (20.00%)
- <u>Literacy rate (%):</u> 73.91
 Literacy in Male (%): 87.50
 Literacy in Females (%): 66.67
- In Village 5(100.00%) family's main occupation is farming and 0(0.00%) families having no land or zero agricultural land.

Religion	on Hindu Muslim		Baudh	Other
Families	5	0	0	0
%	100.00	0.00	0.00	0.00

Total families own toilet: 3(60.00%)

Families who use toilet: 0(0.00%)

Education	Male	Female
1 to 4	1	4
5 to 7	1	0
8 to 10	3	5
11 to 12	1	1
Above 12	1	0
Illiterate	1	5
Total	8	15

Caste
ST-NT: 5 (100.00%)
SC: 0 (0.00%)
OBC: 0 (0.00%)
Other: 0 (0.00%)

• 5(100.00%) households have electricity.

• Drinking		Well	Handpump	Тар	Reservoir/other
Water Source:	Households (multiple correct)	1	0	4	0
	%	20.00	0.00	80.00	0.00

- Families who use mosquito net (%): 1(20.00).
- Total mosquito nets in the village: 1
- In village total 17 Khat/Baaj are available and per family average is 3.
- Households who own Gotha/Cattle shed

Total	Inside	Outside
4	2	2

Ration Card	holders
Yellow 5	
Orange 0	
White 0	

4(80.00%) families have Ayushyaman Bharat and

0(0.00%) families have Mahatma Phule scheme card.

• Cooking Fuel

Fuel type	Challah/Coal	LPG/Electric	
Families	5	0	
%	100.00	0.00	

(multiple correct)

Livestock

There are total of 21 livestock in Village. (Cow, Buffalo, Chicken, dog, etc)

In Village 0 (0.00%) families don't have single livestock.

Number of families who	As per wealth index in village there are
own following assets	0 (0.00%) (Low/Poorest)
Two-wheeler 4	3 (60.00%) (Second/Poor)
Television 2	1 (20.00%) (Middle/Medium)
Mobile 5	0 (0.00%) (Fourth/Richer)
Fridge 0	1 (20.00%) (Highest/Richest)
	Families.



AROGYA SWARAJ

People's Health in

People's Hand

Households with mobile phone: 19

Village Name: Pulakhal (86) Total Families: 42

• Census 2024

Village Population			Under F	ive Child	
Total	Male	Female	Sex-ratio	Total	Sex-ratio
212	103	109	1058	27	688

Age group	0 to 5	5 to 14	15 to 45	45 to 60	Above 60
No. of individuals	27	40	114	16	15

•	Population	above	14(%):	145(68.40)	Married	(%)	86(59	.31)
		Unmai	ried(%)	47(32.41)				

- Family Planning Operations 0 (0.00%)
- <u>Literacy rate (%):</u> 67.57
 Literacy in Male (%): 77.01
 Literacy in Females (%): 59.18
- In Village 40(95.24%) family's main occupation is farming and 2(4.76%) families having no land or zero agricultural land.

Religion	Hindu	Muslim	Baudh	Other
Families	42	0	0	0
%	100.00	0.00	0.00	0.00

Total families own toilet: 3(7.14%)

Families who use toilet: 0(0.00%)

Education Male Female 1 to 4 18 19 5 to 7 19 14 8 to 10 22 17 11 to 12 8 8 Above 12 0 0 Illiterate 20 40 Total 98 87

	<u>Caste</u>
ST-	NT: 41 (97.62%)
SC	: 0 (0.00%)
OB	C: 0 (0.00%)
Oth	er: 1 (2.38%)

- 1(2.38%) households have electricity
- Handpump Well Тар Reservoir/other Drinking Households Water Source: 0 0 42 0 (multiple correct) % 0.00 0.00 100.00 0.00

- Families who use mosquito net (%): 36(85.71). ٠
- Total mosquito nets in the village: 95
- In village total 97 Khat/Baaj are available and per family average is 2. ٠
- Households who own Gotha/Cattle shed ٠

Total	Inside	Outside
18	0	18

Ration Card	holders
Yellow 27	
Orange 1	
White 0	

26(61.90%) families have Ayushyaman Bharat and

0(0.00%) families have Mahatma Phule scheme card.

Cooking Fuel •

(multiple correct)

Fuel type	Challah/Coal	LPG/Electric
Families	42	0
%	100.00	0.00

Livestock

There are total of 105 livestock in Village. (Cow, Buffalo, Chicken, dog, etc)

In Village 9 (21.43%) families don't have single livestock.

Number of families who	As per wealth index in village there are
own following assets	40 (95.24%) (Low/Poorest)
Two-wheeler 11	2 (4.76%) (Second/Poor)
Television 4	0 (0.00%) (Middle/Medium)
Mobile 20	0 (0.00%) (Fourth/Richer)
Fridge 0	0 (0.00%) (Highest/Richest)
	Families.



AROGYA SWARAJ

People's Health in

People's Hand

Households with mobile phone: 29

Village Name: Michgaon (87) Total Families: 53

• Census 2024

Village Population			Under F	ive Child	
Total Male Female Sex-ratio		Total	Sex-ratio		
251	116	135	1164	18	1571

Age group	0 to 5	5 to 14	15 to 45	45 to 60	Above 60
No. of individuals	18	50	123	29	31

- Population above 14(%): 183(72.91) Married (%) 91(49.73)
 Unmarried(%) 77(42.08)
- Family Planning Operations 11 (10.38%)
- Literacy rate (%): 69.53
 Literacy in Male (%): 75.23
 Literacy in Females (%): 64.52
- In Village 53(100.00%) family's main occupation is farming and 0(0.00%) families having no land or zero agricultural land.

Religion	Hindu	Muslim	Baudh	Other
Families	53	0	0	0
%	100.00	0.00	0.00	0.00

Total families own toilet: 5(9.43%)

Families who use toilet: 0(0.00%)

0		1
Education	Male	Female
1 to 4	25	29
5 to 7	17	17
8 to 10	21	19
11 to 12	18	14
Above 12	1	1
Illiterate	27	44
Total	109	124

Caste	
ST-NT: 53 (100.00%)	
SC: 0 (0.00%)	
OBC: 0 (0.00%)	
Other: 0 (0.00%)	

• 30(56.60%) households have electricity.

• Drinking		Well	Handpump	Тар	Reservoir/other
Water Source:	Households (multiple correct)	0	0	53	0
	%	0.00	0.00	100.00	0.00

- Families who use mosquito net (%): 0(0.00).
- Total mosquito nets in the village: 0
- In village total 163 Khat/Baaj are available and per family average is 3.
- Households who own Gotha/Cattle shed

Total	Inside	Outside
34	0	34

Ration Card	holders
Yellow 50	
Orange 2	
White 0	

19(35.85%) families have Ayushyaman Bharat and

0(0.00%) families have Mahatma Phule scheme card.

• Cooking Fuel

Fuel type	Challah/Coal	LPG/Electric	
Families	53	0	
%	100.00	0.00	

(multiple correct)

Livestock

There are total of 226 livestock in Village. (Cow, Buffalo, Chicken, dog, etc)

In Village 0 (0.00%) families don't have single livestock.

Number of families who	As per wealth index in village there are
own following assets	40 (75.47%) (Low/Poorest)
Two-wheeler 45	7 (13.21%) (Second/Poor)
Television 3	4 (7.55%) (Middle/Medium)
Mobile 37	1 (1.89%) (Fourth/Richer)
Fridge 0	1 (1.89%) (Highest/Richest)
	Families.



Village Name: Markegaon (Chichoda) (88) Total Families: 76

AROGYA SWARAJ

People's Health in

People's Hand

Households with mobile phone: 52

• Census 2024

Village Population			Under Fi	ive Child	
Total Male Female Sex-ratio		Total	Sex-ratio		
396	191	205	1073	52	1364

Age group	0 to 5	5 to 14	15 to 45	45 to 60	Above 60
No. of individuals	52	90	181	32	41

- Population above 14(%): 254(64.14) Married (%) 156(61.42)
 Unmarried(%) 73(28.74)
- Family Planning Operations 41 (22.65%)
- Literacy rate (%): 73.31
 Literacy in Male (%): 81.44
 Literacy in Females (%): 65.52
- In Village 76(100.00%) family's main occupation is farming and 0(0.00%) families having no land or zero agricultural land.

Religion	Hindu	Muslim	Baudh	Other
Families	76	0	0	0
%	100.00	0.00	0.00	0.00

Total families own toilet: 18(23.68%)

Families who use toilet: 0(0.00%)

Education	Male	Female
1 to 4	30	33
5 to 7	38	29
8 to 10	49	35
11 to 12	17	15
Above 12	2	2
Illiterate	31	60
Total	167	174

	Caste
	NT: 70 (92.11%)
SC:	0 (0.00%)
OBC	C: 6 (7.89%)
Oth	er: 0 (0.00%)

• 59(77.63%) households have electricity.

• Drinking		Well	Handpump	Тар	Reservoir/other
Water Source:	Households (multiple correct)	2	0	76	0
	%	2.63	0.00	100.00	0.00

- Families who use mosquito net (%): 61(80.26).
- Total mosquito nets in the village: 171
- In village total 222 Khat/Baaj are available and per family average is 3.
- Households who own Gotha/Cattle shed

Total	Inside	Outside
44	2	42

Ration Card	holders
Yellow 50	
Orange 3	
White 0	

24(31.58%) families have Ayushyaman Bharat and

0(0.00%) families have Mahatma Phule scheme card.

• Cooking Fuel

Fuel type	Challah/Coal	LPG/Electric
Families	76	2
%	100.00	2.63

(multiple correct)

Livestock

There are total of 293 livestock in Village. (Cow, Buffalo, Chicken, dog, etc)

In Village 2 (2.63%) families don't have single livestock.

Number of families who	As per wealth index in village there are
own following assets	40 (52.63%) (Low/Poorest)
Two-wheeler 43	22 (28.95%) (Second/Poor)
Television 10	9 (11.84%) (Middle/Medium)
Mobile 64	3 (3.95%) (Fourth/Richer)
Fridge 3	2 (2.63%) (Highest/Richest)
Ŭ	Families.



AROGYA SWARAJ

People's Health in

People's Hand

Village Name: Jappi (89) Total Families: 78

• Census 2024

Village Population				Under F	ive Child
Total	Male Female Sex-ratio			Total	Sex-ratio
369	202	167	827	16	1000

Age group	0 to 5	5 to 14	15 to 45	45 to 60	Above 60
No. of individuals	16	54	209	62	28

•	Population	above	14(%):	299(81.03)	Married	(%)	176(58	.86)
		Unmar	ried(%)	118(39.46)			–	

- Family Planning Operations 9 (4.97%)
- <u>Literacy rate (%):</u> 71.95
 Literacy in Male (%): 81.96
 Literacy in Females (%): 59.75
- In Village 77(98.72%) family's main occupation is farming and 1(1.28%) families having no land or zero agricultural land.

Religion	Hindu	Muslim	Baudh	Other
Families	77	0	0	1
%	98.72	0.00	0.00	1.28

Total families own toilet: 24(30.77%)

Families who use toilet: 10(12.82%)

<u>Caste</u>
ST-NT: 78 (100.00%)
SC: 0 (0.00%)
OBC: 0 (0.00%)
Other: 0 (0.00%)

• 52(66.67%) households have electricity.

•	Drinking		Well	Handpump	Тар	Reservoir/other
Water Source:	Households (multiple correct)	12	3	68	1	
		%	15.38	3.85	87.18	1.28

Households with mobile phone: 47

Education Male Female 1 to 4 29 18 5 to 7 13 22 8 to 10 53 33 11 to 12 48 26 Above 12 7 5 Illiterate 35 64 Total 194 159

- Families who use mosquito net (%): 13(16.67).
- Total mosquito nets in the village: 38
- In village total 270 Khat/Baaj are available and per family average is 3.
- Households who own Gotha/Cattle shed

Total	Inside	Outside
59	12	47

Ration Card	holders
Yellow 56	
Orange 16	
White 2	

39(50.00%) families have Ayushyaman Bharat and

0(0.00%) families have Mahatma Phule scheme card.

• Cooking Fuel

Fuel type	Challah/Coal	LPG/Electric
Families	75	6
%	96.15	7.69

(multiple correct)

Livestock

There are total of 272 livestock in Village. (Cow, Buffalo, Chicken, dog, etc)

In Village 4 (5.13%) families don't have single livestock.

Number of families who	As per wealth index in village there are
own following assets	39 (50.00%) (Low/Poorest)
Two-wheeler 48	24 (30.77%) (Second/Poor)
Television 18	8 (10.26%) (Middle/Medium)
Mobile 56	4 (5.13%) (Fourth/Richer)
Fridge 3	3 (3.85%) (Highest/Richest)
	Families.



AROGYA SWARAJ

People's Health in

People's Hand

Village Name: Tukum (90) Total Families: 168

• Census 2024

Village Population			Under F	ive Child	
Total Male Female Sex-ratio		Total	Sex-ratio		
718	364	354	973	50	1000

Age group	0 to 5	5 to 14	15 to 45	45 to 60	Above 60
No. of individuals	50	103	335	122	108

•	Population	above	14(%):	565(78.69)	Married	(%)	377(66.7	'3)
		Unmar	ried(%)	129(22.83)			_ .	

- Family Planning Operations 124 (28.44%)
- <u>Literacy rate (%):</u> 77.29
 Literacy in Male (%): 87.54
 Literacy in Females (%): 66.77
- In Village 164(97.62%) family's main occupation is farming and 4(2.38%) families having no land or zero agricultural land.

Religion	Hindu	Muslim	Baudh	Other
Families	168	0	0	0
%	100.00	0.00	0.00	0.00

٦	Total	337	32				
	<u>Caste</u>						
	ST-NT: 146 (86.90%)						
	SC: 0	(0.00%)					
	OBC: 2	22 (13.10%	6)				

0 (0.00%)

Total families own toilet: 135(80.36%)Families who use toilet: 126(75.00%)• 163(97.02%) households have
electricity.

Other:

 Drinking 		Well	Handpump	Тар	Reservoir/other
Water Source:	Households (multiple correct)	50	0	140	0
	%	29.76	0.00	83.33	0.00

Households with mobile phone: 108

Education	Male	Female
1 to 4	63	52
5 to 7	36	30
8 to 10	107	66
11 to 12	58	47
Above 12	31	24
Illiterate	42	109
Total	337	328

- Families who use mosquito net (%): 73(43.45).
- Total mosquito nets in the village: 151
- In village total 516 Khat/Baaj are available and per family average is 3.
- Households who own Gotha/Cattle shed

Total	Inside	Outside
96	0	96

Ration Card holders	
Yellow 118	
Orange 50	
White 0	

120(71.43%) families have Ayushyaman Bharat and

0(0.00%) families have Mahatma Phule scheme card.

• Cooking Fuel

(multiple	correct)

Fuel type	Challah/Coal	LPG/Electric
Families	161	79
%	95.83	47.02

Livestock

There are total of 385 livestock in Village. (Cow, Buffalo, Chicken, dog, etc)

In Village 28 (16.67%) families don't have single livestock.

Number of families who	As per wealth index in village there are
own following assets	9 (5.36%) (Low/Poorest)
Two-wheeler 72	27 (16.07%) (Second/Poor)
Television 70	39 (23.21%) (Middle/Medium)
Mobile 140	40 (23.81%) (Fourth/Richer)
Fridge 19	53 (31.55%) (Highest/Richest)
	Families.



AROGYA SWARAJ

People's Health in

Households with mobile phone: 24

People's Hand

Village Name: Chichoda (91) Total Families: 53

• Census 2024

Village Population			Under F	ive Child	
Total	Male	Female	Sex-ratio	Total	Sex-ratio
269	125	144	1152	16	1667

Age group	0 to 5	5 to 14	15 to 45	45 to 60	Above 60
No. of individuals	16	52	142	48	11

•	Population	above	14(%):	201(74.72)	Married	(%)	108(53.7	3)
		Unmar	ried(%)	75(37.31)			— • • •	

- Family Planning Operations 20 (15.87%)
- Literacy rate (%): 71.94
 Literacy in Male (%): 80.67
 Literacy in Females (%): 64.18
- In Village 48(90.57%) family's main occupation is farming and 6(11.32%) families having no land or zero agricultural land.

Religion	Hindu	Muslim	Baudh	Other
Families	53	0	0	0
%	100.00	0.00	0.00	0.00

Total families own toilet: 9(16.98%)

Families who use toilet: 4(7.55%)

Education	Male	Female
1 to 4	23	22
5 to 7	20	14
8 to 10	25	19
11 to 12	22	24
Above 12	6	7
Illiterate	23	48
Total	119	134

Caste	
ST-NT: 52 (98.11%)	
SC: 0 (0.00%)	
OBC: 0 (0.00%)	
Other: 1 (1.89%)	

• 31(58.49%) households have electricity.

• Drinking		Well	Handpump	Тар	Reservoir/other
Water Source:	Households (multiple correct)	4	21	30	0
	%	7.55	39.62	56.60	0.00

- Families who use mosquito net (%): 45(84.91).
- Total mosquito nets in the village: 101
- In village total 165 Khat/Baaj are available and per family average is 3.
- Households who own Gotha/Cattle shed

Total	Inside	Outside
27	0	27

Ration Card	holders
Yellow 30	
Orange 18	
White 0	

0(0.00%) families have Ayushyaman Bharat and

0(0.00%) families have Mahatma Phule scheme card.

• Cooking Fuel

COOKING FUEL		
(multiple correct)	Families	5
	<u> </u>	0.0

Fuel type Challah/Coal		LPG/Electric
Families	51	9
% 96.23		16.98

Livestock

There are total of 122 livestock in Village. (Cow, Buffalo, Chicken, dog, etc)

In Village 5 (9.43%) families don't have single livestock.

Number of families who	As per wealth index in village there are		
own following assets	26 (49.06%) (Low/Poorest)		
Two-wheeler 22	15 (28.30%) (Second/Poor)		
Television 2	10 (18.87%) (Middle/Medium)		
Mobile 48	2 (3.77%) (Fourth/Richer)		
Fridge 1	0 (0.00%) (Highest/Richest)		
	Families.		



AROGYA SWARAJ

People's Health in

People's Hand

Households with mobile phone: 92

Village Name: Gatta (92) Total Families: 129

• Census 2024

Village Population			Under F	ive Child	
Total	Male	Female	Sex-ratio	Total	Sex-ratio
473	238	235	987	35	944

Age group	0 to 5	5 to 14	15 to 45	45 to 60	Above 60
No. of individuals	35	64	253	78	43

•	Population	above	14(%):	374(79.07)	Married	(%)	197(52.67)
		Unmar	ried(%)	135(36.10)			

- Family Planning Operations 69 (28.87%)
- <u>Literacy rate (%):</u> 77.21
 Literacy in Male (%): 86.45
 Literacy in Females (%): 68.06
- In Village 88(68.22%) family's main occupation is farming and 40(31.01%) families having no land or zero agricultural land.

Religion	Hindu	Muslim	Baudh	Other
Families	127	0	2	0
%	98.45	0.00	1.55	0.00

Total families own toilet: 52(40.31%)	
---------------------------------------	--

Families who use toilet: 49(37.98%)

Education	Male	Female
1 to 4	37	30
5 to 7	31	17
8 to 10	47	42
11 to 12	53	41
Above 12	17	17
Illiterate	29	69
Total	214	216

	Caste
S	T-NT: 112 (86.82%)
S	C: 10 (7.75%)
0	BC: 6 (4.65%)
0	ther: 1 (0.78%)

• 105(81.40%) households have electricity.

•	Drinking		Well	Handpump	Тар	Reservoir/other
Water Source:	Households (multiple correct)	75	2	123	2	
		%	58.14	1.55	95.35	1.55

- Families who use mosquito net (%): 110(85.27).
- Total mosquito nets in the village: 230
- In village total 319 Khat/Baaj are available and per family average is 2.
- Households who own Gotha/Cattle shed

Total	Inside	Outside
56	2	54

Ration Card	holders
Yellow 100	
Orange 11	
White 2	

81(62.79%) families have Ayushyaman Bharat and

4(3.10%) families have Mahatma Phule scheme card.

• Cooking Fuel

(multiple	correct)

Fuel type	Challah/Coal	LPG/Electric	
Families	120	62	
%	93.02	48.06	

Livestock

There are total of 296 livestock in Village. (Cow, Buffalo, Chicken, dog, etc)

In Village 37 (28.68%) families don't have single livestock.

Number of families who	As per wealth index in village there are
own following assets	38 (29.46%) (Low/Poorest)
Two-wheeler 32	29 (22.48%) (Second/Poor)
Television 45	26 (20.16%) (Middle/Medium)
Mobile 93	20 (15.50%) (Fourth/Richer)
Fridge 12	16 (12.40%) (Highest/Richest)
	Families.



AROGYA SWARAJ

People's Health in

People's Hand

Village Name: Murgaon (93) Total Families: 70

• Census 2024

	Village Population				ive Child
Total	Male	Female	Sex-ratio	Total	Sex-ratio
328	161	167	1037	28	1333

Age group	0 to 5	5 to 14	15 to 45	45 to 60	Above 60
No. of individuals	28	47	161	61	31

•	Population	above	14(%):	253(77.13)	Married	(%)	157(62.06)
		Unmar	ried(%)	74(29.25)			

- Family Planning Operations 45 (25.14%)
- Literacy rate (%): 70.13
 Literacy in Male (%): 80.27
 Literacy in Females (%): 60.26
- In Village 61(87.14%) family's main occupation is farming and 9(12.86%) families having no land or zero agricultural land.

Religion	Hindu	Muslim	Baudh	Other
Families	70	0	0	0
%	100.00	0.00	0.00	0.00

Total families own toilet: 19(27.14%)

Families who use toilet: 17(24.29%)

	<u>Caste</u>			
ST-NT: 69 (98.57%)				
SC: 0 (0.00%)				
OBC:	0 (0.00%)			
Other:	1 (1.43%)			

• 41(58.57%) households have electricity.

• Drir	nking		Well	Handpump	Тар	Reservoir/other
Water So	ter Source:	Households (multiple correct)	67	3	0	0
		%	95.71	4.29	0.00	0.00

Households with mobile phone: 45

Education	Male	Female
1 to 4	23	25
5 to 7	32	10
8 to 10	28	29
11 to 12	29	21
Above 12	6	6
Illiterate	29	60
Total	147	151

- Families who use mosquito net (%): 61(87.14).
- Total mosquito nets in the village: 166
- In village total 222 Khat/Baaj are available and per family average is 3.
- Households who own Gotha/Cattle shed

Total	Inside	Outside
37	1	36

Ration Card	holders
Yellow 62	
Orange 6	
White 1	

15(21.43%) families have Ayushyaman Bharat and

0(0.00%) families have Mahatma Phule scheme card.

• Cooking Fuel

(multiple correct)

Fuel type		Challah/Coal	LPG/Electric
	Families	68	27
	%	97.14	38.57

Livestock

There are total of 177 livestock in Village. (Cow, Buffalo, Chicken, dog, etc)

In Village 11 (15.71%) families don't have single livestock.

Number of families who	As per wealth index in village there are
own following assets	26 (37.14%) (Low/Poorest)
Two-wheeler 32	17 (24.29%) (Second/Poor)
Television 23	12 (17.14%) (Middle/Medium)
Mobile 58	8 (11.43%) (Fourth/Richer)
Fridge 6	7 (10.00%) (Highest/Richest)
	Families.



AROGYA SWARAJ

People's Health in

People's Hand

Households with mobile phone: 40

Village Name: Palkheda (94) Total Families: 58

• Census 2024

Village Population				Under F	ive Child
Total	Male Female Sex-ratio Total		Total	Sex-ratio	
231	117	114	974	17	889

Age group	0 to 5	5 to 14	15 to 45	45 to 60	Above 60
No. of individuals	17	37	117	34	26

- Population above 14(%): 177(76.62) Married (%) 113(63.84)
 Unmarried(%) 39(22.03)
- Family Planning Operations 47 (34.06%)
- Literacy rate (%): 80.75
 Literacy in Male (%): 88.79
 Literacy in Females (%): 72.64
- In Village 46(79.31%) family's main occupation is farming and 12(20.69%) families having no land or zero agricultural land.

Religion	Hindu	Muslim	Baudh	Other
Families	58	0	0	0
%	100.00	0.00	0.00	0.00

Total families own toilet: 42(72.41%)

Families who use toilet: 42(72.41%)

Education	Male	Female
1 to 4	17	19
5 to 7	12	13
8 to 10	34	34
11 to 12	25	8
Above 12	7	3
Illiterate	12	29
Total	107	106

Caste	
ST-NT: 57 (98.28%)	
SC: 0 (0.00%)	
OBC: 0 (0.00%)	
Other: 1 (1.72%)	

• 53(91.38%) households have electricity.

•	Drinking		Well	Handpump	Тар	Reservoir/other
	Water Source:	Households (multiple correct)	42	3	56	0
		%	72.41	5.17	96.55	0.00
		,0	,	0.17	00.00	0.00

- Families who use mosquito net (%): 47(81.03).
- Total mosquito nets in the village: 106
- In village total 162 Khat/Baaj are available and per family average is 3.
- Households who own Gotha/Cattle shed

Total	Inside	Outside
31	13	18

Ration Card	holders
Yellow 39	
Orange 15	
White 1	

38(65.52%) families have Ayushyaman Bharat and

0(0.00%) families have Mahatma Phule scheme card.

• Cooking Fuel

(multiple correct)

Fuel type	Challah/Coal	LPG/Electric
Families	58	42
%	100.00	72.41

Livestock

There are total of 112 livestock in Village. (Cow, Buffalo, Chicken, dog, etc)

In Village 9 (15.52%) families don't have single livestock.

Number of families who	As per wealth index in village there are
own following assets	3 (5.17%) (Low/Poorest)
Two-wheeler 29	5 (8.62%) (Second/Poor)
Television 30	8 (13.79%) (Middle/Medium)
Mobile 50	21 (36.21%) (Fourth/Richer)
Fridge 7	21 (36.21%) (Highest/Richest)
Ŭ	Families.



AROGYA SWARAJ

People's Health in

People's Hand

Village Name: Rengadandi (95) Total Families: 17

• Census 2024

Village Population				Under F	ive Child
Total	Male	Female	Sex-ratio	Total	Sex-ratio
89	40	49	1225	4	3000

Age group	0 to 5	5 to 14	15 to 45	45 to 60	Above 60
No. of individuals	4	17	49	13	6

- Population above 14(%): 68(76.40) Married (%) 35(51.47)
 Unmarried(%) 26(38.24)
- Family Planning Operations 7 (16.67%)
- <u>Literacy rate (%):</u> 62.35
 Literacy in Male (%): 79.49
 Literacy in Females (%): 47.83
- In Village 17(100.00%) family's main occupation is farming and 0(0.00%) families having no land or zero agricultural land.

Religion	Hindu	Muslim	Baudh	Other
Families	17	0	0	0
%	100.00	0.00	0.00	0.00

Total families own toilet: 1(5.88%)

Families who use toilet: 1(5.88%)

Education	Male	Female
1 to 4	5	10
5 to 7	13	4
8 to 10	9	5
11 to 12	4	3
Above 12	0	0
Illiterate	8	24
Total	39	46

	<u>Caste</u>
	-NT: 17 (100.00%)
SC	: 0 (0.00%)
OB	C: 0 (0.00%)
	ner: 0 (0.00%)

• 17(100.00%) households have electricity.

Hawaahalda		
Water Source:Households (multiple correct)10	12 4	
% 5.88 0.0	0 70.59 23.53	

Households with mobile phone: 14

- Families who use mosquito net (%): 17(100.00).
- Total mosquito nets in the village: 47
- In village total 65 Khat/Baaj are available and per family average is 4.
- Households who own Gotha/Cattle shed

Total	Inside	Outside
17	0	17

Ration Card	holders
Yellow 15	
Orange 2	
White 0	

0(0.00%) families have Ayushyaman Bharat and

0(0.00%) families have Mahatma Phule scheme card.

• Cooking Fuel

Fuel type	Challah/Coal	LPG/Electric	
Families	17	0	
%	100.00	0.00	

(multiple correct)

Livestock

There are total of 70 livestock in Village. (Cow, Buffalo, Chicken, dog, etc)

In Village 0 (0.00%) families don't have single livestock.

Number of families who	As per wealth index in village there are
own following assets	6 (35.29%) (Low/Poorest)
Two-wheeler 10	7 (41.18%) (Second/Poor)
Television 8	1 (5.88%) (Middle/Medium)
Mobile 14	3 (17.65%) (Fourth/Richer)
Fridge 0	0 (0.00%) (Highest/Richest)
	Families.



AROGYA SWARAJ

People's Health in

People's Hand

Households with mobile phone: 2

Village Name: Dabba (96) Total Families: 5

• Census 2024

Village Population			Under F	ive Child	
Total	Male	Female	Sex-ratio	Total	Sex-ratio
28	16	12	750	9	286

Age group	0 to 5	5 to 14	15 to 45	45 to 60	Above 60
No. of individuals	9	7	5	3	4

- Population above 14(%): 12(42.86) Married (%) 11(91.67)
 Unmarried(%) 1(8.33)
- Family Planning Operations 4 (36.36%)
- Literacy rate (%): 63.16
 Literacy in Male (%): 55.56
 Literacy in Females (%): 70.00
- In Village 5(100.00%) family's main occupation is farming and 0(0.00%) families having no land or zero agricultural land.

Religion	Hindu	Muslim	Baudh	Other
Families	5	0	0	0
%	100.00	0.00	0.00	0.00

Total families own toilet: 0(0.00%)

Families who use toilet: 0(0.00%)

Education	Male	Female
1 to 4	4	3
5 to 7	1	1
8 to 10	0	2
11 to 12	0	0
Above 12	0	1
Illiterate	4	3
Total	9	10

Caste
ST-NT: 5 (100.00%)
SC: 0 (0.00%) OBC: 0 (0.00%)
OBC: 0 (0.00%)
Other: 0 (0.00%)

• 4(80.00%) households have electricity.

Water Source: Households (multiple correct) 0 0 5 0	• Drinl	king		Well	Handpump	Тар	Reservoir/other
	Wate	er Source:		0	0	5	0
% 0.00 0.00 100.00 0.00			%	0.00	0.00	100.00	0.00

- Families who use mosquito net (%): 5(100.00).
- Total mosquito nets in the village: 15
- In village total 15 Khat/Baaj are available and per family average is 3.
- Households who own Gotha/Cattle shed

Total	Inside	Outside
4	0	4

Ration Card	holders
Yellow 3	
Orange 0	
White 0	

0(0.00%) families have Ayushyaman Bharat and

0(0.00%) families have Mahatma Phule scheme card.

• Cooking Fuel

(multiple correct)

Fuel type	Challah/Coal	LPG/Electric
Families	4	1
%	80.00	20.00

Livestock

There are total of 18 livestock in Village. (Cow, Buffalo, Chicken, dog, etc)

In Village 0 (0.00%) families don't have single livestock.

Number of families who	As per wealth index in village there are
own following assets	2 (40.00%) (Low/Poorest)
Two-wheeler 3	2 (40.00%) (Second/Poor)
Television 1	0 (0.00%) (Middle/Medium)
Mobile 2	1 (20.00%) (Fourth/Richer)
Fridge 0	0 (0.00%) (Highest/Richest)
	Families.



AROGYA SWARAJ

People's Health in

People's Hand

Households with mobile phone: 16

Village Name: Kandali (97) Total Families: 25

• Census 2024

	Village	Under F	ive Child		
Total	Male	Female	Sex-ratio	Total	Sex-ratio
124	61	63	1033	8	600

Age group	0 to 5	5 to 14	15 to 45	45 to 60	Above 60
No. of individuals	8	21	65	14	16

•	Population	above	14(%):	95(76.61)	Married	(%)	63(66.3	32)
		Unmai	ried(%)	26(27.37)				

- Family Planning Operations 7 (10.14%)
- <u>Literacy rate (%):</u> 70.43
 Literacy in Male (%): 75.00
 Literacy in Females (%): 66.10
- In Village 23(92.00%) family's main occupation is farming and 2(8.00%) families having no land or zero agricultural land.

Religion	Hindu	Muslim	Baudh	Other
Families	25	0	0	0
%	100.00	0.00	0.00	0.00

Total families own toilet: 4(16.00%)

Families who use toilet: 2(8.00%)

Education	Male	Female
1 to 4	10	9
5 to 7	3	13
8 to 10	22	8
11 to 12	6	9
Above 12	1	0
Illiterate	14	20
Total	56	59

Caste
ST-NT: 25 (100.00%)
SC: 0 (0.00%)
OBC: 0 (0.00%)
Other: 0 (0.00%)

• 13(52.00%) households have electricity.

• Drinking		Well	Handpump	Тар	Reservoir/other
Water Source:	Households (multiple correct)	10	2	13	0
	%	40.00	8.00	52.00	0.00

- Families who use mosquito net (%): 2(8.00).
- Total mosquito nets in the village: 3
- In village total 72 Khat/Baaj are available and per family average is 3.
- Households who own Gotha/Cattle shed

Total	Inside	Outside
15	8	7

Ration	Card	holders
Yellow	10	
Orange	4	
White	0	

19(76.00%) families have Ayushyaman Bharat and

0(0.00%) families have Mahatma Phule scheme card.

• Cooking Fuel

Fuel type	Challah/Coal	LPG/Electric	
Families	25	1	
%	100.00	4.00	

(multiple correct)

Livestock

There are total of 80 livestock in Village. (Cow, Buffalo, Chicken, dog, etc)

In Village 4 (16.00%) families don't have single livestock.

Number of families who	As per wealth index in village there are
own following assets	21 (84.00%) (Low/Poorest)
Two-wheeler 3	3 (12.00%) (Second/Poor)
Television 0	1 (4.00%) (Middle/Medium)
Mobile 15	0 (0.00%) (Fourth/Richer)
Fridge 0	0 (0.00%) (Highest/Richest)
5	Families.



AROGYA SWARAJ

People's Health in

People's Hand

Village Name: Karemarka (98) Total Families: 21

• Census 2024

Village Population				Under F	ive Child
Total	Male	Female	Sex-ratio	Total	Sex-ratio
140	65	75	1154	12	2000

Age group	0 to 5	5 to 14	15 to 45	45 to 60	Above 60
No. of individuals	12	23	70	16	19

•	Population	above	14(%):	105(75.00)	Married	(%)	69(65.	.71)
		Unmai	ried(%)	25(23.81)				

- Family Planning Operations 18 (22.50%) ٠
- Literacy rate (%): 75.59 Literacy in Male (%): 83.33 Literacy in Females (%): 68.66
- In Village 20(95.24%) family's main occupation is farming and 0(0.00%) families having no land or zero agricultural land.

Religion	Hindu	Muslim	Baudh	Other
Families	21	0	0	0
%	100.00	0.00	0.00	0.00

					-
Total	families	own	toilet:	15(71.43%)	

Families who use toilet: 15(71.43%)

Education	Male	Female
1 to 4	9	8
5 to 7	9	5
8 to 10	25	19
11 to 12	6	12
Above 12	1	2
Illiterate	10	21
Total	60	67

Caste
ST-NT: 21 (100.00%)
SC: 0 (0.00%) OBC: 0 (0.00%)
OBC: 0 (0.00%)
Other: 0 (0.00%)

• 16(76.19%) households have electricity.

•	Drinking		Well	Handpump	Тар	Reservoir/other
,	Water Source:	Households (multiple correct)	21	1	19	0
		%	100.00	4.76	90.48	0.00

Households with mobile phone: 19

- Families who use mosquito net (%): 19(90.48).
- Total mosquito nets in the village: 81
- In village total 81 Khat/Baaj are available and per family average is 4.
- Households who own Gotha/Cattle shed

Total	Inside	Outside
16	1	15

Ration	Card	holders
Yellow	10	
Orange	6	
White	0	

16(76.19%) families have Ayushyaman Bharat and

0(0.00%) families have Mahatma Phule scheme card.

• Cooking Fuel

Fuel type	Challah/Coal	LPG/Electric	
Families	21	7	
%	100.00	33.33	

(multiple correct)

Livestock

There are total of 87 livestock in Village. (Cow, Buffalo, Chicken, dog, etc)

In Village 0 (0.00%) families don't have single livestock.

Number of families who	As per wealth index in village there are
own following assets	2 (9.52%) (Low/Poorest)
Two-wheeler 15	1 (4.76%) (Second/Poor)
Television 6	1 (4.76%) (Middle/Medium)
Mobile 18	9 (42.86%) (Fourth/Richer)
Fridge 0	8 (38.10%) (Highest/Richest)
	Families.



AROGYA SWARAJ

People's Health in

Households with mobile phone: 73

People's Hand

Village Name: Masanadi (99) Total Families: 103

• Census 2024

Village Population				Under Fi	ive Child
Total	Male Female Sex-ratio		Total	Sex-ratio	
508	251	257	1024	44	1000

Age group	0 to 5	5 to 14	15 to 45	45 to 60	Above 60
No. of individuals	44	75	280	72	37

•	Population	above	14(%):	389(76.57)	Married	(%)	204(52.	44)
		Unmar	ried(%)	140(35.99)				

- Family Planning Operations 52 (20.88%)
- Literacy rate (%): 73.75
 Literacy in Male (%): 82.38
 Literacy in Females (%): 65.38
- In Village 82(79.61%) family's main occupation is farming and 21(20.39%) families having no land or zero agricultural land.

	Ũ			
Religion	Hindu	Muslim	Baudh	Other
Families	103	0	0	0
%	100.00	0.00	0.00	0.00

Total families own toilet: 12(11.65%)

Families who use toilet: 6(5.83%)

Education	Male	Female
1 to 4	38	38
5 to 7	26	32
8 to 10	80	59
11 to 12	39	18
Above 12	4	6
Illiterate	40	81
Total	227	234

Caste
ST-NT: 102 (99.03%)
SC: 1 (0.97%) OBC: 0 (0.00%)
OBC: 0 (0.00%)
Other: 0 (0.00%)

• 83(80.58%) households have electricity.

• Drinking		Well	Handpump	Тар	Reservoir/other
Water Source:	Households (multiple correct)	25	9	74	0
	%	24.27	8.74	71.84	0.00

- Families who use mosquito net (%): 22(21.36).
- Total mosquito nets in the village: 47
- In village total 282 Khat/Baaj are available and per family average is 3.
- Households who own Gotha/Cattle shed

Total	Inside	Outside
62	21	41

Ration Card holders
Yellow 37
Orange 17
White 1

30(29.13%) families have Ayushyaman Bharat and

0(0.00%) families have Mahatma Phule scheme card.

• Cooking Fuel

Fuel type	Challah/Coal	LPG/Electric	
Families	103	0	
%	100.00	0.00	

(multiple correct)

Livestock

There are total of 243 livestock in Village. (Cow, Buffalo, Chicken, dog, etc)

In Village 5 (4.85%) families don't have single livestock.

Number of families who	As per wealth index in village there are		
own following assets	45 (43.69%) (Low/Poorest)		
Two-wheeler 52	34 (33.01%) (Second/Poor)		
Television 11	15 (14.56%) (Middle/Medium)		
Mobile 87	7 (6.80%) (Fourth/Richer)		
Fridge 3	2 (1.94%) (Highest/Richest)		
	Families.		



AROGYA SWARAJ

People's Health in

People's Hand

Households with mobile phone: 111

Village Name: Pekinmudzha (101) Total Families: 153

• Census 2024

	Village	e Populatio	Under F	ive Child	
Total	Male	Female	Sex-ratio	Total	Sex-ratio
618	329	289	878	35	1059

Age group	0 to 5	5 to 14	15 to 45	45 to 60	Above 60
No. of individuals	35	99	283	112	89

•	Population	above	14(%):	484(78.32)	Married	(%)	327(67.56)
		Unmar	ried(%)	119(24.59)			—

- Family Planning Operations 73 (20.00%)
- Literacy rate (%): 80.24
 Literacy in Male (%): 88.42
 Literacy in Females (%): 70.85
- In Village 88(57.52%) family's main occupation is farming and 64(41.83%) families having no land or zero agricultural land.

Religion	Hindu	Muslim	Baudh	Other
Families	125	2	26	0
%	81.70	1.31	16.99	0.00

<u>Caste</u>					
ST-NT: 30 (19.61%)					
SC:	26 (16.99%)				
OBC:	96 (62.75%)				
Other:	1 (0.65%)				

 126(82.35%) households have electricity.

Drinking	Well	Handpump	Тар	Reservoir/other
Water Source: Households (multiple correct)	46	2	118	0
%	30.07	1.31	77.12	0.00

Education	Male	Female
1 to 4	70	35
5 to 7	52	39
8 to 10	79	53
11 to 12	52	44
Above 12	22	21
Illiterate	36	79

311

271

0.00 OBC: Other:

Total

Total families own toilet: 68(44.44%)

Families who use toilet: 59(38.56%)

- Families who use mosquito net (%): 112(73.20).
- Total mosquito nets in the village: 262
- In village total 354 Khat/Baaj are available and per family average is 2.
- Households who own Gotha/Cattle shed

Total	Inside	Outside
25	0	25

Ration Card	holders
Yellow 106	
Orange 30	
White 0	

93(60.78%) families have Ayushyaman Bharat and

0(0.00%) families have Mahatma Phule scheme card.

• Cooking Fuel

Fuel type	Challah/Coal	LPG/Electric
Families	83	80
%	54.25	52.29

(multiple correct)

Livestock

There are total of 106 livestock in Village. (Cow, Buffalo, Chicken, dog, etc)

In Village 85 (55.56%) families don't have single livestock.

Number of families who	As per wealth index in village there are
own following assets	21 (13.73%) (Low/Poorest)
Two-wheeler 58	53 (34.64%) (Second/Poor)
Television 46	38 (24.84%) (Middle/Medium)
Mobile 133	29 (18.95%) (Fourth/Richer)
Fridge 10	12 (7.84%) (Highest/Richest)
Ŭ	Families.



AROGYA SWARAJ

People's Health in

People's Hand

Village Name: Mohgaon (102) Total Families: 59

• Census 2024

	Village	Under Fi	ive Child		
Total	Male	Female	Sex-ratio	Total	Sex-ratio
311	161	150	932	16	455

Age group	0 to 5	5 to 14	15 to 45	45 to 60	Above 60
No. of individuals	16	66	158	38	33

•	Population	above	14(%):	229(73.63)	Married	(%)	112(48.91)
		Unmar	ried(%)	91(39.74)			_	

- Family Planning Operations 29 (21.01%)
- Literacy rate (%): 73.38
 Literacy in Male (%): 83.11
 Literacy in Females (%): 63.45
- In Village 59(100.00%) family's main occupation is farming and 0(0.00%) families having no land or zero agricultural land.

Religion	Hindu	Muslim	Baudh	Other
Families	59	0	0	0
%	100.00	0.00	0.00	0.00

Total families own toilet: 20(33.90%)

Families who use toilet: 1(1.69%)

<u>Caste</u>	
ST-NT: 59 (100.00%)	
SC: 0 (0.00%)	
OBC: 0 (0.00%)	
Other: 0 (0.00%)	

• 18(30.51%) households have electricity.

•	Drinking		Well	Handpump	Тар	Reservoir/other
	Water Source:	Households (multiple correct)	17	9	35	0
		%	28.81	15.25	59.32	0.00

Households with mobile phone: 39

Education	Male	Female
1 to 4	19	26
5 to 7	40	26
8 to 10	34	24
11 to 12	23	13
Above 12	7	3
Illiterate	25	53
Total	148	145

- Families who use mosquito net (%): 42(71.19).
- Total mosquito nets in the village: 118
- In village total 171 Khat/Baaj are available and per family average is 3.
- Households who own Gotha/Cattle shed

Total	Inside	Outside
21	13	8

Ration Card holders
Yellow 26
Orange 10
White 0

23(38.98%) families have Ayushyaman Bharat and

0(0.00%) families have Mahatma Phule scheme card.

• Cooking Fuel

Fuel type Challah/Coal		LPG/Electric
Families	59	12
%	100.00	20.34

(multiple correct)

Livestock

There are total of 137 livestock in Village. (Cow, Buffalo, Chicken, dog, etc)

In Village 8 (13.56%) families don't have single livestock.

Number of families who	As per wealth index in village there are
own following assets	40 (67.80%) (Low/Poorest)
Two-wheeler 18	9 (15.25%) (Second/Poor)
Television 10	4 (6.78%) (Middle/Medium)
Mobile 50	4 (6.78%) (Fourth/Richer)
Fridge 0	2 (3.39%) (Highest/Richest)
Ŭ	Families.



AROGYA SWARAJ

People's Health in

People's Hand

Households with mobile phone: 27

Village Name: Pavetola (103) Total Families: 50

• Census 2024

	Village	e Populatio	Under F	ive Child	
Total	Male	Female	Sex-ratio	Total	Sex-ratio
246	121	125	1033	21	2500

Age group	0 to 5	5 to 14	15 to 45	45 to 60	Above 60
No. of individuals	21	34	138	23	30

•	Population	above	14(%):	191(77.64)	Married	(%)	98(51	.31)
		Unmai	ried(%)	80(41.88)				

- Family Planning Operations 17 (15.32%)
- Literacy rate (%): 70.09
 Literacy in Male (%): 76.32
 Literacy in Females (%): 63.64
- In Village 50(100.00%) family's main occupation is farming and 0(0.00%) families having no land or zero agricultural land.

Religion	Hindu	Muslim	Baudh	Other
Families	50	0	0	0
%	100.00	0.00	0.00	0.00

Total families own toilet: 14(28.00%)

Families who use toilet: 3(6.00%)

Education	Male	Female
1 to 4	22	13
5 to 7	14	19
8 to 10	27	27
11 to 12	20	11
Above 12	4	0
Illiterate	27	40
Total	114	110

	<u>Caste</u>
	T-NT: 50 (100.00%)
S	C: 0 (0.00%)
0	BC: 0 (0.00%)
0	ther: 0 (0.00%)

• 10(20.00%) households have electricity.

 Drinking]		Well	Handpump	Тар	Reservoir/other
Water S	Source:	Households (multiple correct)	7	43	0	0
		%	14.00	86.00	0.00	0.00

- Families who use mosquito net (%): 24(48.00).
- Total mosquito nets in the village: 72
- In village total 105 Khat/Baaj are available and per family average is 2.
- Households who own Gotha/Cattle shed

Total	Inside	Outside
15	14	1

Ration Card	holders
Yellow 12	
Orange 7	
White 0	

8(16.00%) families have Ayushyaman Bharat and

0(0.00%) families have Mahatma Phule scheme card.

• Cooking Fuel

Fuel type	Challah/Coal	LPG/Electric
Families	50	3
%	100.00	6.00

(multiple correct)

Livestock

There are total of 128 livestock in Village. (Cow, Buffalo, Chicken, dog, etc)

In Village 4 (8.00%) families don't have single livestock.

Number of families who	As per wealth index in village there are
own following assets	45 (90.00%) (Low/Poorest)
Two-wheeler 16	3 (6.00%) (Second/Poor)
Television 1	2 (4.00%) (Middle/Medium)
Mobile 41	0 (0.00%) (Fourth/Richer)
Fridge 0	0 (0.00%) (Highest/Richest)
-	Families.



AROGYA SWARAJ

People's Health in

People's Hand

Households with mobile phone: 33

Village Name: Recha (104) Total Families: 48

• Census 2024

Village Population			Under Fi	ive Child	
Total	Male	Female	Sex-ratio	Total	Sex-ratio
285	139	146	1050	28	1800

Age group	0 to 5	5 to 14	15 to 45	45 to 60	Above 60
No. of individuals	28	57	147	29	24

•	Population	above	14(%):	200(70.18)	Married	(%)	115(57.5	0)
		Unmar	ried(%)	70(35.00)			_	

- Family Planning Operations 27 (20.77%)
- Literacy rate (%): 72.66
 Literacy in Male (%): 77.52
 Literacy in Females (%): 67.72
- In Village 43(89.58%) family's main occupation is farming and 7(14.58%) families having no land or zero agricultural land.

Religion	Hindu	Muslim	Baudh	Other
Families	48	0	0	0
%	100.00	0.00	0.00	0.00

Total families own toilet: 23(47.92%)

Families who use toilet: 7(14.58%)

Education	Male	Female
1 to 4	23	26
5 to 7	26	21
8 to 10	36	20
11 to 12	12	14
Above 12	3	5
Illiterate	29	41
Total	129	127

Caste	
ST-NT: 47 (97.92%)	
SC: 0 (0.00%)	
OBC: 0 (0.00%)	
Other: 1 (2.08%)	

• 31(64.58%) households have electricity.

Drinking		Well	Handpump	Тар	Reservoir/other
Water Source:	Households (multiple correct)	42	0	21	0
	%	87.50	0.00	43.75	0.00

- Families who use mosquito net (%): 23(47.92).
- Total mosquito nets in the village: 43
- In village total 108 Khat/Baaj are available and per family average is 2.
- Households who own Gotha/Cattle shed

Total	Inside	Outside
34	0	34

Ration Card	holders
Yellow 25	
Orange 7	
White 0	

24(50.00%) families have Ayushyaman Bharat and

0(0.00%) families have Mahatma Phule scheme card.

• Cooking Fuel

Fuel type	Challah/Coal	LPG/Electric
Families	48	0
%	100.00	0.00

(multiple correct)

Livestock

There are total of 151 livestock in Village. (Cow, Buffalo, Chicken, dog, etc)

In Village 3 (6.25%) families don't have single livestock.

Number of families who	As per wealth index in village there are
own following assets	25 (52.08%) (Low/Poorest)
Two-wheeler 20	14 (29.17%) (Second/Poor)
Television 9	8 (16.67%) (Middle/Medium)
Mobile 47	1 (2.08%) (Fourth/Richer)
Fridge 0	0 (0.00%) (Highest/Richest)
	Families.



AROGYA SWARAJ

People's Health in

People's Hand

Village Name: Kamangad (105) Total Families: 57

• Census 2024

Village Population			Under F	ive Child	
Total	Male	Female	Sex-ratio	Total	Sex-ratio
333	165	168	1018	27	1250

Age group	0 to 5	5 to 14	15 to 45	45 to 60	Above 60
No. of individuals	27	50	176	48	32

•	Population	above	14(%):	256(76.88)	Married	(%)	154(60.1	6)
		Unmar	ried(%)	78(30.47)				

- Family Planning Operations 20 (11.24%)
- Literacy rate (%): 70.16
 Literacy in Male (%): 78.95
 Literacy in Females (%): 61.44
- In Village 54(94.74%) family's main occupation is farming and 3(5.26%) families having no land or zero agricultural land.

Religion	Hindu	Muslim	Baudh	Other
Families	57	0	0	0
%	100.00	0.00	0.00	0.00

	OBC:
3(57.89%)	Other:

Total families own toilet: 33(57.89%)

Families who use toilet: 22(38.60%)

• 44(77.19%)	households	have
electricity.		

SC:

Drinking		Well	Handpump	Тар	Reservoir/other
	Households multiple correct)	19	3	37	0
	%	33.33	5.26	64.91	0.00

Households with mobile phone: 47

Education	Male	Female
1 to 4	26	15
5 to 7	20	19
8 to 10	45	35
11 to 12	23	15
Above 12	5	10
Illiterate	32	59
Total	152	153

Caste

ST-NT: 56 (98.25%)

1 (1.75%)

0 (0.00%)

0 (0.00%)

- Families who use mosquito net (%): 42(73.68).
- Total mosquito nets in the village: 117
- In village total 210 Khat/Baaj are available and per family average is 4.
- Households who own Gotha/Cattle shed

Total	Inside	Outside
51	3	48

Ration Card	holders
Yellow 37	
Orange 13	
White 0	

42(73.68%) families have Ayushyaman Bharat and

0(0.00%) families have Mahatma Phule scheme card.

• Cooking Fuel

Fuel type	Challah/Coal	LPG/Electric
Families	56	11
%	98.25	19.30

(multiple correct)

Livestock

There are total of 231 livestock in Village. (Cow, Buffalo, Chicken, dog, etc)

In Village 1 (1.75%) families don't have single livestock.

Number of families who	As per wealth index in village there are
own following assets	12 (21.05%) (Low/Poorest)
Two-wheeler 37	16 (28.07%) (Second/Poor)
Television 18	12 (21.05%) (Middle/Medium)
Mobile 48	11 (19.30%) (Fourth/Richer)
Fridge 2	6 (10.53%) (Highest/Richest)
_	Families.



AROGYA SWARAJ

People's Health in

People's Hand

Households with mobile phone: 48

Village Name: Khargi (106) Total Families: 73

• Census 2024

Village Population			Under F	ive Child	
Total Male Female Sex-ratio		Total	Sex-ratio		
377	191	186	974	23	917

Age group	0 to 5	5 to 14	15 to 45	45 to 60	Above 60
No. of individuals	23	38	204	69	43

•	Population	above	14(%):	316(83.82)	Married	(%)	170(53.80))
		Unmar	ried(%)	113(35.76)			_	

- Family Planning Operations 30 (14.78%)
- Literacy rate (%): 73.58
 Literacy in Male (%): 85.96
 Literacy in Females (%): 60.92
- In Village 70(95.89%) family's main occupation is farming and 4(5.48%) families having no land or zero agricultural land.

Religion	Hindu	Muslim	Baudh	Other
Families	73	0	0	0
%	100.00	0.00	0.00	0.00

Total families own toilet: 23(31.51%)

Families who use toilet: 12(16.44%)

Education	Male	Female
1 to 4	34	21
5 to 7	34	21
8 to 10	41	28
11 to 12	31	20
Above 12	13	16
Illiterate	25	68
Total	178	174

Caste	
ST-NT: 68 (93.15%)	
SC: 0 (0.00%)	
OBC: 0 (0.00%)	
Other: 5 (6.85%)	

• 41(56.16%) households have electricity.

•	Drinking		Well	Handpump	Тар	Reservoir/other
	Water Source:	Households (multiple correct)	52	7	17	0
		%	71.23	9.59	23.29	0.00

- Families who use mosquito net (%): 13(17.81).
- Total mosquito nets in the village: 26
- In village total 186 Khat/Baaj are available and per family average is 3.
- Households who own Gotha/Cattle shed

Total	Total Inside	
37	0	37

Ration Card holders
Yellow 27
Orange 26
White 0

29(39.73%) families have Ayushyaman Bharat and

0(0.00%) families have Mahatma Phule scheme card.

• Cooking Fuel

Fuel type	Challah/Coal	LPG/Electric
Families	72	8
%	98.63	10.96

(multiple correct)

Livestock

There are total of 169 livestock in Village. (Cow, Buffalo, Chicken, dog, etc)

In Village 4 (5.48%) families don't have single livestock.

Number of families who	As per wealth index in village there are
own following assets	37 (50.68%) (Low/Poorest)
Two-wheeler 28	21 (28.77%) (Second/Poor)
Television 12	9 (12.33%) (Middle/Medium)
Mobile 67	5 (6.85%) (Fourth/Richer)
Fridge 0	1 (1.37%) (Highest/Richest)
	Families.



AROGYA SWARAJ

People's Health in

Households with mobile phone: 16

People's Hand

Village Name: Palsagaon (107) Total Families: 23

• Census 2024

Village Population			Under Fi	ive Child	
Total Male Female Sex-ratio		Total	Sex-ratio		
131	65	66	1015	15	500

Age group	0 to 5	5 to 14	15 to 45	45 to 60	Above 60
No. of individuals	15	21	67	20	8

- Population above 14(%): 95(72.52) Married (%) 50(52.63)
 Unmarried(%) 34(35.79)
- Family Planning Operations 4 (6.56%)
- Literacy rate (%): 72.17
 Literacy in Male (%): 77.78
 Literacy in Females (%): 67.21
- In Village 22(95.65%) family's main occupation is farming and 1(4.35%) families having no land or zero agricultural land.

Religion	Hindu	Muslim	Baudh	Other
Families	23	0	0	0
%	100.00	0.00	0.00	0.00

Total families own toilet: 11(47.83%)

Families who use toilet: 3(13.04%)

Education	Male	Female
1 to 4	7	11
5 to 7	7	10
8 to 10	17	14
11 to 12	6	4
Above 12	5	2
Illiterate	12	20
Total	54	61

Caste
ST-NT: 21 (91.30%)
SC: 0 (0.00%)
OBC: 0 (0.00%)
Other: 2 (8.70%)

• 22(95.65%) households have electricity.

•	Drinking		Well	Handpump	Тар	Reservoir/other
	Water Source:	Households (multiple correct)	3	19	3	0
		%	13.04	82.61	13.04	0.00
		-				

- Families who use mosquito net (%): 1(4.35).
- Total mosquito nets in the village: 1
- In village total 65 Khat/Baaj are available and per family average is 3.
- Households who own Gotha/Cattle shed

Total	Inside	Outside
14	3	11

Ration Card	holders
Yellow 11	
Orange 6	
White 0	

16(69.57%) families have Ayushyaman Bharat and

0(0.00%) families have Mahatma Phule scheme card.

• Cooking Fuel

Fuel type Challah/Coal		LPG/Electric
Families	23	4
%	100.00	17.39

(multiple correct)

Livestock

There are total of 70 livestock in Village. (Cow, Buffalo, Chicken, dog, etc)

In Village 0 (0.00%) families don't have single livestock.

Number of families who	As per wealth index in village there are
own following assets	9 (39.13%) (Low/Poorest)
Two-wheeler 11	8 (34.78%) (Second/Poor)
Television 8	4 (17.39%) (Middle/Medium)
Mobile 20	2 (8.70%) (Fourth/Richer)
Fridge 0	0 (0.00%) (Highest/Richest)
	Families.



AROGYA SWARAJ

People's Health in

People's Hand

Households with mobile phone: 94

Village Name: Zhadapapda (108) Total Families: 121

• Census 2024

Village Population				Under F	ive Child
Total	Male Female Sex-ratio			Total	Sex-ratio
638	325	313	963	28	1545

Age group	0 to 5	5 to 14	15 to 45	45 to 60	Above 60
No. of individuals	28	96	356	99	59

•	Population	above	14(%):	514(80.56)	Married	(%)	281(54.	.67)
		Unmar	ried(%)	187(36.38)			_ .	

- Family Planning Operations 55 (16.82%)
- Literacy rate (%): 80.16
 Literacy in Male (%): 89.81
 Literacy in Females (%): 69.93
- In Village 89(73.55%) family's main occupation is farming and 32(26.45%) families having no land or zero agricultural land.

Religion	Hindu	Muslim	Baudh	Other
Families	121	0	0	0
%	100.00	0.00	0.00	0.00

Total families own toilet: 50(41.32%)

Families who use toilet: 44(36.36%)

<u>Caste</u>					
ST-NT: 117 (96.69%)					
SC: 3 (2.48%)					
OBC: 1 (0.83%)					
Other: 0 (0.00%)					

• 110(90.91%) households have electricity.

 Drinking 		Well	Handpump	Тар	Reservoir/other
Water Source:	Households (multiple correct)	12	1	109	0
	%	9.92	0.83	90.08	0.00

Education	Male	Female
1 to 4	65	50
5 to 7	52	35
8 to 10	87	47
11 to 12	59	52
Above 12	19	23
Illiterate	32	89
Total	314	296

- Families who use mosquito net (%): 30(24.79).
- Total mosquito nets in the village: 65
- In village total 302 Khat/Baaj are available and per family average is 2.
- Households who own Gotha/Cattle shed

Total	Inside	Outside
62	36	26

Ration Card	holders
Yellow 48	
Orange 57	
White 0	

57(47.11%) families have Ayushyaman Bharat and

0(0.00%) families have Mahatma Phule scheme card.

• Cooking Fuel

Fuel type	Challah/Coal	LPG/Electric
Families	121	1
%	100.00	0.83

(multiple correct)

Livestock

There are total of 283 livestock in Village. (Cow, Buffalo, Chicken, dog, etc)

In Village 4 (3.31%) families don't have single livestock.

Number of families who	As per wealth index in village there are
own following assets	39 (32.23%) (Low/Poorest)
Two-wheeler 75	39 (32.23%) (Second/Poor)
Television 36	19 (15.70%) (Middle/Medium)
Mobile 111	16 (13.22%) (Fourth/Richer)
Fridge 8	8 (6.61%) (Highest/Richest)
	Families.



AROGYA SWARAJ

People's Health in

Households with mobile phone: 21

People's Hand

Village Name: Botehur (109) Total Families: 61

• Census 2024

Village Population				Under Fi	ive Child
Total	Male	Female	Sex-ratio	Total	Sex-ratio
351	169	182	1077	28	2500

Age group	0 to 5	5 to 14	15 to 45	45 to 60	Above 60
No. of individuals	28	95	143	56	29

•	Population	above	14(%):	228(64.96)	Married	(%)	123(53.9	95)
		Unmar	ried(%)	78(34.21)			_	

- Family Planning Operations 5 (3.33%)
- Literacy rate (%): 68.32
 Literacy in Male (%): 75.16
 Literacy in Females (%): 61.49
- In Village 60(98.36%) family's main occupation is farming and 1(1.64%) families having no land or zero agricultural land.

Religion	Hindu	Muslim	Baudh	Other
Families	61	0	0	0
%	100.00	0.00	0.00	0.00

Total families own toilet: 7(11.48%)

Families who use toilet: 3(4.92%)

Education	Male	Female
1 to 4	39	35
5 to 7	23	28
8 to 10	49	22
11 to 12	10	14
Above 12	0	0
Illiterate	40	62
Total	161	161

Caste
ST-NT: 60 (98.36%)
SC: 0 (0.00%)
OBC: 0 (0.00%)
Other: 1 (1.64%)

• 38(62.30%) households have electricity.

Drinking		Well	Handpump	Тар	Reservoir/other
Water Source:	Households (multiple correct)	1	17	46	0
	%	1.64	27.87	75.41	0.00

- Families who use mosquito net (%): 23(37.70).
- Total mosquito nets in the village: 65
- In village total 215 Khat/Baaj are available and per family average is 4.
- Households who own Gotha/Cattle shed

Total	Inside	Outside
49	1	48

Ration Card	holders
Yellow 44	
Orange 14	
White 0	

26(42.62%) families have Ayushyaman Bharat and

0(0.00%) families have Mahatma Phule scheme card.

• Cooking Fuel

(multiple	correct	

Fuel type	Challah/Coal	LPG/Electric
Families	60	2
%	98.36	3.28

Livestock

There are total of 188 livestock in Village. (Cow, Buffalo, Chicken, dog, etc)

In Village 6 (9.84%) families don't have single livestock.

Number of families who	As per wealth index in village there are
own following assets	24 (39.34%) (Low/Poorest)
Two-wheeler 33	27 (44.26%) (Second/Poor)
Television 7	8 (13.11%) (Middle/Medium)
Mobile 34	1 (1.64%) (Fourth/Richer)
Fridge 1	1 (1.64%) (Highest/Richest)
	Families.



AROGYA SWARAJ

People's Health in

People's Hand

Village Name: Samalpur (110) Total Families: 47

• Census 2024

	Village	e Populatio	n	Under Fi	ive Child
Total	Male	Female	Sex-ratio	Total	Sex-ratio
280	144	136	944	32	1133

Age group	0 to 5	5 to 14	15 to 45	45 to 60	Above 60
No. of individuals	32	60	127	42	19

•	Population	above	14(%):	188(67.14)	Married	(%)	128(68.0	09)
		Unmar	ried(%)	41(21.81)				

- Family Planning Operations 17 (11.56%)
- <u>Literacy rate (%):</u> 72.13
 Literacy in Male (%): 80.47
 Literacy in Females (%): 62.93
- In Village 46(97.87%) family's main occupation is farming and 1(2.13%) families having no land or zero agricultural land.

Religion	Hindu	Muslim	Baudh	Other
Families	47	0	0	0
%	100.00	0.00	0.00	0.00

ST-NT:	46 (97.87%) 0 (0.00%) 0 (0.00%)
SC:	0 (0.00%)
OBC:	0 (0.00%)
Other:	1 (2.13%)

Total families own toilet: 42(89.36%) • 47(100.00

Families who use toilet: 2(4.26%)

• 47(100.00%) households have electricity.

Water Source: Households 0 39 45 0	
(multiple correct)	
% 0.00 82.98 95.74 0.0	C

Households with mobile phone: 39

Education	Male	Female
1 to 4	36	27
5 to 7	25	21
8 to 10	33	16
11 to 12	5	8
Above 12	1	1
Illiterate	25	43
Total	128	116

Caste

- Families who use mosquito net (%): 37(78.72).
- Total mosquito nets in the village: 94
- In village total 163 Khat/Baaj are available and per family average is 3.
- Households who own Gotha/Cattle shed

Total	Inside	Outside
41	19	22

Ration Card	holders
Yellow 29	
Orange 9	
White 0	

35(74.47%) families have Ayushyaman Bharat and

0(0.00%) families have Mahatma Phule scheme card.

• Cooking Fuel

Fuel type	Challah/Coal	LPG/Electric	
Families	47	4	
%	100.00	8.51	

(multiple correct)

Livestock

There are total of 167 livestock in Village. (Cow, Buffalo, Chicken, dog, etc)

In Village 0 (0.00%) families don't have single livestock.

Number of families who	As per wealth index in village there are
own following assets	13 (27.66%) (Low/Poorest)
Two-wheeler 28	22 (46.81%) (Second/Poor)
Television 13	9 (19.15%) (Middle/Medium)
Mobile 39	2 (4.26%) (Fourth/Richer)
Fridge 1	1 (2.13%) (Highest/Richest)
-	Families.



AROGYA SWARAJ

People's Health in

People's Hand

Households with mobile phone: 5

Village Name: Hatanzhur (111) Total Families: 6

• Census 2024

Village Population			Under F	ive Child	
Total	Male	Female	Sex-ratio	Total	Sex-ratio
41	20	21	1050	3	500

Age group	0 to 5	5 to 14	15 to 45	45 to 60	Above 60
No. of individuals	3	11	18	7	2

- Population above 14(%): 27(65.85) Married (%) 20(74.07)
 Unmarried(%) 7(25.93)
- Family Planning Operations 1 (5.00%)
- Literacy rate (%): 60.53
 Literacy in Male (%): 66.67
 Literacy in Females (%): 55.00
- In Village 4(66.67%) family's main occupation is farming and 2(33.33%) families having no land or zero agricultural land.

Religion	Hindu	Muslim	Baudh	Other
Families	6	0	0	0
%	100.00	0.00	0.00	0.00

Total families own toilet: 2(33.33%)

Families who use toilet: 0(0.00%)

Education	Male	Female
1 to 4	1	2
5 to 7	4	5
8 to 10	6	4
11 to 12	1	0
Above 12	0	0
Illiterate	6	9
Total	18	20

	Caste
	T-NT: 6 (100.00%)
S	C: 0 (0.00%)
0	BC: 0 (0.00%)
О	other: 0 (0.00%)

• 5(83.33%) households have electricity.

• Drinking		Well	Handpump	Тар	Reservoir/other
Water Source:	Households (multiple correct)	0	0	6	0
	%	0.00	0.00	100.00	0.00

- Families who use mosquito net (%): 5(83.33).
- Total mosquito nets in the village: 18
- In village total 24 Khat/Baaj are available and per family average is 4.
- Households who own Gotha/Cattle shed

Total	Inside	Outside
4	0	4

Ration Card	holders
Yellow 3	
Orange 2	
White 0	

4(66.67%) families have Ayushyaman Bharat and

0(0.00%) families have Mahatma Phule scheme card.

• Cooking Fuel

Fuel type Challah/Coal		LPG/Electric
Families	6	0
%	100.00	0.00

(multiple correct)

Livestock

There are total of 18 livestock in Village. (Cow, Buffalo, Chicken, dog, etc)

In Village 1 (16.67%) families don't have single livestock.

Number of families who	As per wealth index in village there are
own following assets	4 (66.67%) (Low/Poorest)
Two-wheeler 1	1 (16.67%) (Second/Poor)
Television 0	0 (0.00%) (Middle/Medium)
Mobile 5	0 (0.00%) (Fourth/Richer)
Fridge 0	1 (16.67%) (Highest/Richest)
	Families.



AROGYA SWARAJ

People's Health in

People's Hand

Households with mobile phone: 28

Village Name: Bodhin (112) Total Families: 32

• Census 2024

Village Population				Under F	ive Child	
Total	Male Female Sex-ratio			Total Sex-rat		
170	85	85	1000	17	1833	

Age group	0 to 5	5 to 14	15 to 45	45 to 60	Above 60
No. of individuals	17	28	88	31	6

•	Population	above	14(%):	125(73.53)	Married	(%)	85(68.	00)
		Unmai	ried(%)	30(24.00)				

- Family Planning Operations 10 (10.53%) ٠
- Literacy rate (%): 73.86 Literacy in Male (%): 82.28 Literacy in Females (%): 64.86
- In Village 32(100.00%) family's main occupation is farming and 0(0.00%) families having no land or zero agricultural land.

Religion	Hindu	Muslim	Baudh	Other
Families	32	0	0	0
%	100.00	0.00	0.00	0.00

ST-NT: 31 (96.88%)
ST-NT: 31 (96.88%) SC: 0 (0.00%) OBC: 0 (0.00%)
OBC: 0 (0.00%)
Other: 1 (3.13%)

• 30(93.75%) households have electricity.

11 to 12

Above 12

Illiterate

Total

• Drink	ing		Well	Handpump	Тар	Reservoir/other
Water Source:	Households (multiple correct)	24	0	12	1	
		%	75.00	0.00	37.50	3.13

85(68.00)								
Education	Male	Female						
1 to 4	21	18						
5 to 7	11	14						
8 to 10	26	12						

7

0

14

79

Caste

3

1

26

74

Total families own toilet: 15(46.88%) Families who use toilet: 0(0.00%)

- Families who use mosquito net (%): 31(96.88).
- Total mosquito nets in the village: 64
- In village total 125 Khat/Baaj are available and per family average is 4.
- Households who own Gotha/Cattle shed

Total	Inside	Outside
28	3	25

Ration Card	holders
Yellow 23	
Orange 7	
White 0	

21(65.63%) families have Ayushyaman Bharat and

0(0.00%) families have Mahatma Phule scheme card.

• Cooking Fuel

Fuel type	Challah/Coal	LPG/Electric
Families	32	1
%	100.00	3.13

(multiple correct)

Livestock

There are total of 121 livestock in Village. (Cow, Buffalo, Chicken, dog, etc)

In Village 2 (6.25%) families don't have single livestock.

Number of families who	As per wealth index in village there are
own following assets	5 (15.63%) (Low/Poorest)
Two-wheeler 24	12 (37.50%) (Second/Poor)
Television 11	9 (28.13%) (Middle/Medium)
Mobile 27	3 (9.38%) (Fourth/Richer)
Fridge 3	3 (9.38%) (Highest/Richest)
	Families.



AROGYA SWARAJ

People's Health in

People's Hand

Village Name: Salebhatti (113) Total Families: 172

• Census 2024

Village Population				Under Fi	ive Child
Total Male Female Sex-ratio		Total	Sex-ratio		
657	328	329	1003	56	806

Age group	0 to 5	5 to 14	15 to 45	45 to 60	Above 60
No. of individuals	56	74	345	108	74

•	Population	above	14(%):	527(80.21)	Married	(%)	360(68.31)
		Unmar	ried(%)	116(22.01)				

- Family Planning Operations 118 (28.71%)
- Literacy rate (%): 78.54
 Literacy in Male (%): 86.53
 Literacy in Females (%): 70.72
- In Village 106(61.63%) family's main occupation is farming and 67(38.95%) families having no land or zero agricultural land.

Religion	Hindu	Muslim	Baudh	Other
Families	170	0	2	0
%	98.84	0.00	1.16	0.00

Total families own toilet: 81(47.09%)

Families who use toilet: 66(38.37%)

<u>Caste</u>							
ST-NT: 74 (43.02%)							
SC: 3 (1.74%)							
OBC: 94 (54.65%)							
Other: 1 (0.58%)							

• 168(97.67%) households have electricity.

•	Drinking		Well	Handpump	Тар	Reservoir/other
	Water Source:	Households (multiple correct)	30	65	84	0
		%	17.44	37.79	48.84	0.00

Households with mobile phone: 134

Education	Male	Female
1 to 4	53	35
5 to 7	37	31
8 to 10	70	64
11 to 12	61	55
Above 12	36	30
Illiterate	40	89
Total	297	304

- Families who use mosquito net (%): 63(36.63).
- Total mosquito nets in the village: 122
- In village total 481 Khat/Baaj are available and per family average is 3.
- Households who own Gotha/Cattle shed

Total	Inside	Outside
66	9	57

Ration Card holde	ers
Yellow 91	
Orange 58	
White 0	

86(50.00%) families have Ayushyaman Bharat and

0(0.00%) families have Mahatma Phule scheme card.

• Cooking Fuel

Fuel type Challah/Coal		LPG/Electric
Families	142	124
%	82.56	72.09

(multiple correct)

Livestock

There are total of 264 livestock in Village. (Cow, Buffalo, Chicken, dog, etc)

In Village 42 (24.42%) families don't have single livestock.

Number of families who	As per wealth index in village there are
own following assets	10 (5.81%) (Low/Poorest)
Two-wheeler 74	17 (9.88%) (Second/Poor)
Television 70	33 (19.19%) (Middle/Medium)
Mobile 145	45 (26.16%) (Fourth/Richer)
Fridge 33	67 (38.95%) (Highest/Richest)
	Families.



AROGYA SWARAJ

People's Health in

People's Hand

Village Name: Chavhela (114) Total Families: 135

• Census 2024

	Village	e Populatio	Under F	ive Child	
Total Male Female			Sex-ratio	Total	Sex-ratio
646	328	318	970	44	1000

Age group	0 to 5	5 to 14	15 to 45	45 to 60	Above 60
No. of individuals	44	77	345	103	77

•	Population	above	14(%):	525(81.27)	Married	(%)	310(59.0)5)
		Unmar	ried(%)	172(32.76)			_	

- Family Planning Operations 60 (17.00%)
- <u>Literacy rate (%):</u> 77.87
 Literacy in Male (%): 88.85
 Literacy in Females (%): 66.55
- In Village 113(83.70%) family's main occupation is farming and 22(16.30%) families having no land or zero agricultural land.

Religion	Hindu	Muslim	Baudh	Other
Families	135	0	0	0
%	100.00	0.00	0.00	0.00

Total families own toilet: 64(47.41%)

Caste						
ST-NT: 135 (100.00%)						
SC: 0 (0.00%)						
OBC: 0 (0.00%)						
Other: 0 (0.00%)						

Families who use toilet: 62(45.93%) • 105(77.78%) households have electricity.

Well Handpump Тар **Reservoir/other** Drinking • Households Water Source: 96 39 0 0 (multiple correct) % 71.11 28.89 0.00 0.00

mobile phone: 111

Households with

Education	Male	Female
1 to 4	49	36
5 to 7	44	36
8 to 10	92	61
11 to 12	55	41
Above 12	31	23
Illiterate	34	99
Total	305	296

- Families who use mosquito net (%): 42(31.11).
- Total mosquito nets in the village: 134
- In village total 416 Khat/Baaj are available and per family average is 3.
- Households who own Gotha/Cattle shed

Total	Inside	Outside
101	5	96

Ration Card	holders
Yellow 92	
Orange 41	
White 2	

86(63.70%) families have Ayushyaman Bharat and

0(0.00%) families have Mahatma Phule scheme card.

• Cooking Fuel

Fuel type	Challah/Coal	LPG/Electric	
Families	135	4	
%	100.00	2.96	

Livestock

There are total of 394 livestock in Village. (Cow, Buffalo, Chicken, dog, etc)

In Village 8 (5.93%) families don't have single livestock.

Number of families who	As per wealth index in village there are
own following assets	55 (40.74%) (Low/Poorest)
Two-wheeler 42	45 (33.33%) (Second/Poor)
Television 5	25 (18.52%) (Middle/Medium)
Mobile 120	10 (7.41%) (Fourth/Richer)
Fridge 0	0 (0.00%) (Highest/Richest)
	Families.



AROGYA SWARAJ

People's Health in

Households with mobile phone: 58

Village Name: Sawanga Bu. (115) Total Families: 84 **People's Hand**

• Census 2024

Village Population				Under Fi	ive Child
Total Male Female Sex-ratio		Total	Sex-ratio		
427	220	207	941	32	600

Age group	0 to 5	5 to 14	15 to 45	45 to 60	Above 60
No. of individuals	32	82	213	50	50

•	Population	above	14(%):	313(73.30)	Married	(%)	197(62.94	I)
		Unmar	ried(%)	86(27.48)			— • •	

- Family Planning Operations 51 (22.47%) ٠
- Literacy rate (%): 80.15 Literacy in Male (%): 88.44 Literacy in Females (%):
- In Village 75(89.29%) family's main occupation is farming and 10(11.90%) families having no land or zero agricultural land.

Religion	Hindu	Muslim	Baudh	Other
Families	84	0	0	0
% 100.0		0.00	0.00	0.00

Total families own toilet: 39(46.43%)

Families who use toilet: 13(15.48%)

ST-NT: 81 (96.43%)
SC: 2 (2.38%) OBC: 1 (1.19%)
OBC: 1 (1.19%)
Other: 0 (0.00%)

• 44(52.38%) households have electricity.

• [Drinking		Well	Handpump	Тар	Reservoir/other
١	Water Source:	Households (multiple correct)	0	38	59	6
		%	0.00	45.24	70.24	7.14

197(62.94)		
Education	Male	Female
1 to 4	61	36
5 to 7	21	28

51

30

13

23

47

20

4

54

Total		199	189
		<u>Caste</u>	
	ST-NT: 8	31 (96.43%)
	SC: 2	(2.38%)	
	OBC:	1 (1.19%)	
	Other:	0 (0.00%)

1 t 5 1 8 to 10 11 to 12 71.43 Above 12 Illiterate

- Families who use mosquito net (%): 39(46.43).
- Total mosquito nets in the village: 89
- In village total 259 Khat/Baaj are available and per family average is 3.
- Households who own Gotha/Cattle shed

Total	Inside	Outside
64	1	63

Ration Card	holders
Yellow 53	
Orange 29	
White 0	

63(75.00%) families have Ayushyaman Bharat and

0(0.00%) families have Mahatma Phule scheme card.

• Cooking Fuel

Fuel type	Challah/Coal	LPG/Electric	
Families	83	12	
%	98.81	14.29	

(multiple correct)

Livestock

There are total of 233 livestock in Village. (Cow, Buffalo, Chicken, dog, etc)

In Village 1 (1.19%) families don't have single livestock.

Number of families who	As per wealth index in village there are
own following assets	27 (32.14%) (Low/Poorest)
Two-wheeler 51	28 (33.33%) (Second/Poor)
Television 31	15 (17.86%) (Middle/Medium)
Mobile 67	8 (9.52%) (Fourth/Richer)
Fridge 4	6 (7.14%) (Highest/Richest)
	Families.



AROGYA SWARAJ

People's Health in

People's Hand

Households with mobile phone: 66

Village Name: Durgapur (116) Total Families: 93

• Census 2024

Village Population				Under F	ive Child
Total	Male	Female	Sex-ratio	Total	Sex-ratio
393	194	199	1026	12	200

Age group	0 to 5	5 to 14	15 to 45	45 to 60	Above 60
No. of individuals	12	52	218	68	43

•	Population	above	14(%):	329(83.72)	Married	(%)	169(51.	.37)
		Unmar	ried(%)	97(29.48)				

- Family Planning Operations 14 (6.03%)
- Literacy rate (%): 70.53
 Literacy in Male (%): 79.78
 Literacy in Females (%): 61.93
- In Village 86(92.47%) family's main occupation is farming and 8(8.60%) families having no land or zero agricultural land.

Religion	Hindu	Muslim	Baudh	Other
Families	93	0	0	0
%	100.00	0.00	0.00	0.00

Total families own toilet: 75(80.65%)

Families who use toilet: 52(55.91%)

Education	Male	Female
1 to 4	27	33
5 to 7	31	24
8 to 10	51	37
11 to 12	29	22
Above 12	8	6
Illiterate	37	75
Total	183	197

<u>Caste</u>			
ST-NT: 78 (83.87%)			
SC: 0 (0.00%)			
OBC: 0 (0.00%)			
Other: 15 (16.13%)			

• 91(97.85%) households have electricity.

• [Drinking		Well	Handpump	Тар	Reservoir/other
V	Vater Source:	Households (multiple correct)	26	84	7	0
		%	27.96	90.32	7.53	0.00

- Families who use mosquito net (%): 11(11.83).
- Total mosquito nets in the village: 24
- In village total 257 Khat/Baaj are available and per family average is 3.
- Households who own Gotha/Cattle shed

Total	Inside	Outside
39	18	21

Ration Card	holders
Yellow 68	
Orange 22	
White 1	

67(72.04%) families have Ayushyaman Bharat and

0(0.00%) families have Mahatma Phule scheme card.

• Cooking Fuel

Fuel type	Challah/Coal	LPG/Electric
Families	91	33
%	97.85	35.48

(multiple correct)

Livestock

There are total of 186 livestock in Village. (Cow, Buffalo, Chicken, dog, etc)

In Village 6 (6.45%) families don't have single livestock.

Number of families who	As per wealth index in village there are
own following assets	14 (15.05%) (Low/Poorest)
Two-wheeler 36	27 (29.03%) (Second/Poor)
Television 23	40 (43.01%) (Middle/Medium)
Mobile 76	9 (9.68%) (Fourth/Richer)
Fridge 0	3 (3.23%) (Highest/Richest)
_	Families.



AROGYA SWARAJ

People's Health in

People's Hand

Households with mobile phone: 26

Village Name: Kaneli (117) Total Families: 60

• Census 2024

	Village	Under F	ive Child		
Total	Male	Female	Sex-ratio	Total	Sex-ratio
383	190	193	1016	46	840

Age group	0 to 5	5 to 14	15 to 45	45 to 60	Above 60
No. of individuals	46	77	191	47	22

•	Population	above	14(%):	260(67.89)	Married	(%)	159(61	.15)
		Unmar	ried(%)	73(28.08)				

- Family Planning Operations 1 (0.53%)
- Literacy rate (%): 65.88
 Literacy in Male (%): 73.33
 Literacy in Females (%): 58.72
- In Village 57(95.00%) family's main occupation is farming and 3(5.00%) families having no land or zero agricultural land.

Religion	Hindu	Muslim	Baudh	Other
Families	60	0	0	0
%	100.00	0.00	0.00	0.00

Total families own toilet: 40(66.67%)

Families who use toilet: 8(13.33%)

Education	Male	Female
1 to 4	43	37
5 to 7	28	29
8 to 10	38	28
11 to 12	10	7
Above 12	2	0
Illiterate	44	71
Total	165	172

Caste
ST-NT: 59 (98.33%)
SC: 0 (0.00%)
OBC: 0 (0.00%)
Other: 1 (1.67%)

• 56(93.33%) households have electricity.

Water Source: Households 0 60 56 0	
(multiple correct)	
% 0.00 100.00 93.33 0.00	

- Families who use mosquito net (%): 35(58.33).
- Total mosquito nets in the village: 102
- In village total 185 Khat/Baaj are available and per family average is 3.
- Households who own Gotha/Cattle shed

Total	Inside	Outside
43	12	31

Ration Card	holders
Yellow 28	
Orange 8	
White 0	

38(63.33%) families have Ayushyaman Bharat and

0(0.00%) families have Mahatma Phule scheme card.

• Cooking Fuel

Fuel type Challah/Coal		LPG/Electric
Families 60		1
%	100.00	1.67

(multiple correct)

Livestock

There are total of 183 livestock in Village. (Cow, Buffalo, Chicken, dog, etc)

In Village 0 (0.00%) families don't have single livestock.

Number of families who	As per wealth index in village there are
own following assets	27 (45.00%) (Low/Poorest)
Two-wheeler 33	26 (43.33%) (Second/Poor)
Television 11	7 (11.67%) (Middle/Medium)
Mobile 44	0 (0.00%) (Fourth/Richer)
Fridge 0	0 (0.00%) (Highest/Richest)
, , , , , , , , , , , , , , , , , , ,	Families.



AROGYA SWARAJ

People's Health in

People's Hand

Village Name: Mungner (118) Total Families: 65

• Census 2024

Village Population			Under F	ive Child	
Total	Male	Female	Sex-ratio	Total	Sex-ratio
336	171	165	965	35	1059

Age group	0 to 5	5 to 14	15 to 45	45 to 60	Above 60
No. of individuals	35	67	171	42	21

- Population above 14(%): 234(69.64) Married (%) 158(67.52)
 Unmarried(%) 54(23.08)
- Family Planning Operations 37 (20.56%)
- <u>Literacy rate (%):</u> 74.75
 Literacy in Male (%): 83.33
 Literacy in Females (%): 65.99
- In Village 57(87.69%) family's main occupation is farming and 8(12.31%) families having no land or zero agricultural land.

Religion	Hindu	Muslim	Baudh	Other
Families	65	0	0	0
%	100.00	0.00	0.00	0.00

Total fam	nilies owr	n toilet:	17(26.15%)	

Families who use toilet: 9(13.85%)

Education	Male	Female
1 to 4	35	27
5 to 7	24	28
8 to 10	54	26
11 to 12	8	16
Above 12	4	0
Illiterate	25	50
Total	150	147

Caste		
ST-NT: 63 (96.92%)		
SC: 0 (0.00%)		
OBC: 0 (0.00%)		
Other: 2 (3.08%)		

• 45(69.23%) households have electricity.

• Di	rinking		Well	Handpump	Тар	Reservoir/other
W	ater Source:	Households (multiple correct)	8	31	45	0
		%	12.31	47.69	69.23	0.00

Households with mobile phone: 45

- Families who use mosquito net (%): 49(75.38).
- Total mosquito nets in the village: 114
- In village total 190 Khat/Baaj are available and per family average is 3.
- Households who own Gotha/Cattle shed

Total	Inside	Outside
40	5	35

Ration Card	holders
Yellow 36	
Orange 26	
White 0	

25(38.46%) families have Ayushyaman Bharat and

7(10.77%) families have Mahatma Phule scheme card.

• Cooking Fuel

Fuel type Challah/Coal		LPG/Electric
Families	65	6
%	100.00	9.23

Livestock

There are total of 233 livestock in Village. (Cow, Buffalo, Chicken, dog, etc)

In Village 0 (0.00%) families don't have single livestock.

Number of families who	As per wealth index in village there are		
own following assets	35 (53.85%) (Low/Poorest)		
Two-wheeler 23	19 (29.23%) (Second/Poor)		
Television 10	6 (9.23%) (Middle/Medium)		
Mobile 54	3 (4.62%) (Fourth/Richer)		
Fridge 3	2 (3.08%) (Highest/Richest)		
	Families.		



AROGYA SWARAJ

People's Health in

People's Hand

Village Name: Paydi (119) Total Families: 147

• Census 2024

Village Population				Under F	ive Child
Total	Male	Female	Sex-ratio	Total	Sex-ratio
685	356	329	924	41	708

Age group	0 to 5	5 to 14	15 to 45	45 to 60	Above 60
No. of individuals	41	100	346	117	81

•	Population	above	14(%):	544(79.42)	Married	(%)	332(61.03	3)
		Unmar	ried(%)	164(30.15)				

- Family Planning Operations 70 (18.42%)
- <u>Literacy rate (%):</u> 83.80
 Literacy in Male (%): 91.24
 Literacy in Females (%): 75.88
- In Village 129(87.76%) family's main occupation is farming and 18(12.24%) families having no land or zero agricultural land.

Religion	Hindu	Muslim	Baudh	Other
Families	119	0	28	0
%	80.95	0.00	19.05	0.00

Total families own toilet: 75(51.02%)

Families who use toilet: 63(42.86%)

<u>Caste</u>			
ST-NT: 88 (59.86%)			
SC: 35 (23.81%) OBC: 22 (14.97%)			
OBC: 22 (14.97%)			
Other: 2 (1.36%)			

• 143(97.28%) households have electricity.

•	Drinking		Well	Handpump	Тар	Reservoir/other
Water Source:	Households (multiple correct)	107	22	54	0	
		%	72.79	14.97	36.73	0.00

Households with mobile phone: 73

Education	Male	Female
1 to 4	76	59
5 to 7	43	36
8 to 10	81	64
11 to 12	69	44
Above 12	33	33
Illiterate	29	75
Total	331	311

- Families who use mosquito net (%): 44(29.93).
- Total mosquito nets in the village: 94
- In village total 455 Khat/Baaj are available and per family average is 3.
- Households who own Gotha/Cattle shed

Total	Inside	Outside
60	15	45

Ration (Card	holders
Yellow	117	
Orange	21	
White [·]	1	

129(87.76%) families have Ayushyaman Bharat and

0(0.00%) families have Mahatma Phule scheme card.

• Cooking Fuel

(multiple correct)	Families	-
,		

Fuel type	Challah/Coal	LPG/Electric	
Families	145	70	
%	98.64	47.62	

Livestock

There are total of 263 livestock in Village. (Cow, Buffalo, Chicken, dog, etc)

In Village 6 (4.08%) families don't have single livestock.

Number of families who	As per wealth index in village there are
own following assets	37 (25.17%) (Low/Poorest)
Two-wheeler 86	38 (25.85%) (Second/Poor)
Television 67	34 (23.13%) (Middle/Medium)
Mobile 122	25 (17.01%) (Fourth/Richer)
Fridge 4	13 (8.84%) (Highest/Richest)
Ŭ	Families.



AROGYA SWARAJ

People's Health in

Households with mobile phone: 6

People's Hand

Village Name: Ranwahi (120) Total Families: 7

• Census 2024

Village Population			Under F	ive Child	
Total	Male	Female	Sex-ratio	Total	Sex-ratio
46	26	20	769	3	500

Age group	0 to 5	5 to 14	15 to 45	45 to 60	Above 60
No. of individuals	3	11	25	5	2

- Population above 14(%): 32(69.57) Married (%) 14(43.75)
 Unmarried(%) 16(50.00)
- Family Planning Operations 1 (6.25%)
- <u>Literacy rate (%):</u> 76.19
 Literacy in Male (%): 83.33
 Literacy in Females (%): 66.67
- In Village 5(71.43%) family's main occupation is farming and 2(28.57%) families having no land or zero agricultural land.

Religion	Hindu	Muslim	Baudh	Other
Families	7	0	0	0
%	100.00	0.00	0.00	0.00

Total families own toilet: 2(28.57%)

Families who use toilet: 0(0.00%)

Education	Male	Female
1 to 4	3	3
5 to 7	2	3
8 to 10	6	4
11 to 12	5	2
Above 12	4	0
Illiterate	4	6
Total	24	18

Caste
ST-NT: 6 (85.71%)
SC: 0 (0.00%)
OBC: 1 (14.29%)
Other: 0 (0.00%)

• 2(28.57%) households have electricity.

• Drinking		Well	Handpump	Тар	Reservoir/other
Water Source:	Households (multiple correct)	6	0	0	1
	%	85.71	0.00	0.00	14.29

- Families who use mosquito net (%): 1(14.29).
- Total mosquito nets in the village: 1
- In village total 23 Khat/Baaj are available and per family average is 3.
- Households who own Gotha/Cattle shed

Total	Inside	Outside
4	0	4

Ration Card	holders
Yellow 0	
Orange 6	
White 0	

2(28.57%) families have Ayushyaman Bharat and

0(0.00%) families have Mahatma Phule scheme card.

• Cooking Fuel

(multiple	correct)	

Fuel type	Challah/Coal	LPG/Electric
Families	7	0
%	100.00	0.00

Livestock

There are total of 17 livestock in Village. (Cow, Buffalo, Chicken, dog, etc)

In Village 3 (42.86%) families don't have single livestock.

Number of families who	As per wealth index in village there are
own following assets	2 (28.57%) (Low/Poorest)
Two-wheeler 4	5 (71.43%) (Second/Poor)
Television 0	0 (0.00%) (Middle/Medium)
Mobile 7	0 (0.00%) (Fourth/Richer)
Fridge 0	0 (0.00%) (Highest/Richest)
	Families.



AROGYA SWARAJ

People's Health in

Households with mobile phone: 15

People's Hand

Village Name: Hadapeth (121) Total Families: 31

• Census 2024

Village Population			Under F	ive Child	
Total	Male	Female	Sex-ratio	Total	Sex-ratio
146	78	68	872	14	750

Age group	0 to 5	5 to 14	15 to 45	45 to 60	Above 60
No. of individuals	14	30	71	19	12

•	Population	above	14(%):	102(69.86)	Married	(%)	50(49	.02)
		Unmar	ried(%)	44(43.14)				

- Family Planning Operations 3 (5.17%)
- <u>Literacy rate (%):</u> 75.38
 Literacy in Male (%): 82.61
 Literacy in Females (%): 67.21
- In Village 31(100.00%) family's main occupation is farming and 1(3.23%) families having no land or zero agricultural land.

Religion	Hindu	Muslim	Baudh	Other
Families	31	0	0	0
%	100.00	0.00	0.00	0.00

Total families own toilet: 7(22.58%)

Families who use toilet: 0(0.00%)

Education	Male	Female
1 to 4	11	13
5 to 7	8	10
8 to 10	16	11
11 to 12	17	6
Above 12	5	1
Illiterate	12	20
Total	69	61

Caste
ST-NT: 31 (100.00%)
SC: 0 (0.00%) OBC: 0 (0.00%)
OBC: 0 (0.00%)
Other: 0 (0.00%)

• 9(29.03%) households have electricity.

•	Drinking		Well	Handpump	Тар	Reservoir/other
	Water Source:	Households (multiple correct)	0	0	31	0
		%	0.00	0.00	100.00	0.00

- Families who use mosquito net (%): 5(16.13).
- Total mosquito nets in the village: 13
- In village total 74 Khat/Baaj are available and per family average is 2.
- Households who own Gotha/Cattle shed

Total	Inside	Outside
15	11	4

Ration Card I	nolders
Yellow 7	
Orange 14	
White 0	

4(12.90%) families have Ayushyaman Bharat and

0(0.00%) families have Mahatma Phule scheme card.

. |

• Cooking Fuel

Fuel type	Challan/Coal	LPG/Electric
Families	31	8
%	100.00	25.81

.

(multiple correct)

Livestock

There are total of 81 livestock in Village. (Cow, Buffalo, Chicken, dog, etc)

In Village 2 (6.45%) families don't have single livestock.

_

Number of families who	As per wealth index in village there are		
<u>own following assets</u>	23 (74.19%) (Low/Poorest)		
Two-wheeler 15	6 (19.35%) (Second/Poor)		
Television 4	1 (3.23%) (Middle/Medium)		
Mobile 26	0 (0.00%) (Fourth/Richer)		
Fridge 1	1 (3.23%) (Highest/Richest)		
	Families.		



AROGYA SWARAJ

People's Health in

Households with mobile phone: 30

People's Hand

Village Name: Sawanga Khu (122) Total Families: 40

• Census 2024

	Village Population			Under F	ive Child
Total	Male	Female	Sex-ratio	Total	Sex-ratio
223	112	111	991	17	1429

Age group	0 to 5	5 to 14	15 to 45	45 to 60	Above 60
No. of individuals	17	49	119	31	7

- Population above 14(%): 157(70.40) Married (%) 84(53.50)
 Unmarried(%) 62(39.49)
- Family Planning Operations 9 (9.47%)
- Literacy rate (%): 81.95
 Literacy in Male (%): 88.46
 Literacy in Females (%): 75.25
- In Village 38(95.00%) family's main occupation is farming and 1(2.50%) families having no land or zero agricultural land.

Religion	Hindu	Muslim	Baudh	Other
Families	40	0	0	0
%	100.00	0.00	0.00	0.00

Total	families	own	toilet:	11(27.50%)
i otai	laiiiioo	0.0011	tonot.	11(27.00/0)

Families who use toilet: 2(5.00%)

Education	Male	Female
1 to 4	26	17
5 to 7	20	17
8 to 10	33	28
11 to 12	9	12
Above 12	3	2
Illiterate	12	25
Total	104	101

Caste
ST-NT: 40 (100.00%)
SC: 0 (0.00%)
OBC: 0 (0.00%)
Other: 0 (0.00%)

• 13(32.50%) households have electricity.

Water Source:Households (multiple correct)02400	• Drinking		Well	Handpump	Тар	Reservoir/other
(Water Source:	Households (multiple correct)	0	2	40	0
% 0.00 5.00 100.00 0.00		%	0.00	5.00	100.00	0.00

- Families who use mosquito net (%): 22(55.00).
- Total mosquito nets in the village: 44
- In village total 119 Khat/Baaj are available and per family average is 3.
- Households who own Gotha/Cattle shed

Total	Inside	Outside
36	0	36

Ration Card holders	
Yellow 22	
Orange 10	
White 0	

26(65.00%) families have Ayushyaman Bharat and

0(0.00%) families have Mahatma Phule scheme card.

• Cooking Fuel

(multiple correct)

Fuel type	Challah/Coal	LPG/Electric
Families	40	1
%	100.00	2.50

Livestock

There are total of 143 livestock in Village. (Cow, Buffalo, Chicken, dog, etc)

In Village 0 (0.00%) families don't have single livestock.

Number of families who	As per wealth index in village there are
own following assets	27 (67.50%) (Low/Poorest)
Two-wheeler 20	9 (22.50%) (Second/Poor)
Television 9	1 (2.50%) (Middle/Medium)
Mobile 34	2 (5.00%) (Fourth/Richer)
Fridge 0	1 (2.50%) (Highest/Richest)
	Families.



AROGYA SWARAJ

People's Health in

Households with mobile phone: 46

People's Hand

Village Name: Mangevada (123) Total Families: 74

• Census 2024

Village Population			Under F	ive Child	
Total	Male	Female	Sex-ratio	Total	Sex-ratio
364	196	168	857	27	929

Age group	0 to 5	5 to 14	15 to 45	45 to 60	Above 60
No. of individuals	27	68	199	54	16

•	Population	above	14(%):	269(73.90)	Married	(%)	141(52.4	12)
		Unmar	ried(%)	96(35.69)			— • •	

- Family Planning Operations 26 (15.03%)
- <u>Literacy rate (%):</u> 77.01
 Literacy in Male (%): 86.74
 Literacy in Females (%): 65.58
- In Village 54(72.97%) family's main occupation is farming and 19(25.68%) families having no land or zero agricultural land.

Religion	Hindu	Muslim	Baudh	Other
Families	60	0	0	14
%	81.08	0.00	0.00	18.92

Total families own toilet: 25(33.78%)

Families who use toilet: 16(21.62%)

Education	Male	Female
1 to 4	40	17
5 to 7	29	19
8 to 10	55	48
11 to 12	27	14
Above 12	5	3
Illiterate	24	53
Total	181	154

Caste
ST-NT: 38 (51.35%)
SC: 1 (1.35%)
SC: 1 (1.35%) OBC: 35 (47.30%)
Other: 0 (0.00%)

• 41(55.41%) households have electricity.

Drinking	Well	Handpump	Тар	Reservoir/other
Water Source: Household	36	8	37	0
%	48.65	10.81	50.00	0.00

- Families who use mosquito net (%): 21(28.38).
- Total mosquito nets in the village: 44
- In village total 232 Khat/Baaj are available and per family average is 3.
- Households who own Gotha/Cattle shed

Total	Inside	Outside
41	2	39

Ration Card	holders
Yellow 33	
Orange 19	
White 0	

26(35.14%) families have Ayushyaman Bharat and

0(0.00%) families have Mahatma Phule scheme card.

• Cooking Fuel

Fuel type	Challah/Coal	LPG/Electric
Families	74	5
%	100.00	6.76

(multiple correct)

Livestock

There are total of 184 livestock in Village. (Cow, Buffalo, Chicken, dog, etc)

In Village 3 (4.05%) families don't have single livestock.

Number of families who	As per wealth index in village there are
own following assets	29 (39.19%) (Low/Poorest)
Two-wheeler 38	20 (27.03%) (Second/Poor)
Television 20	13 (17.57%) (Middle/Medium)
Mobile 71	9 (12.16%) (Fourth/Richer)
Fridge 4	3 (4.05%) (Highest/Richest)
	Families.



AROGYA SWARAJ

People's Health in

Households with mobile phone: 37

People's Hand

Village Name: Kamatla (124) Total Families: 62

• Census 2024

Village Population			Under F	ive Child	
Total	Total Male Female Sex-ratio		Total	Sex-ratio	
321	153	168	1098	29	1231

Age group	0 to 5	5 to 14	15 to 45	45 to 60	Above 60
No. of individuals	29	77	151	28	36

•	Population	above	14(%):	215(66.98)	Married	(%)	120(55.81)
		Unmar	ried(%)	73(33.95)				

- Family Planning Operations 8 (5.63%)
- Literacy rate (%): 73.20
 Literacy in Male (%): 79.14
 Literacy in Females (%): 67.76
- In Village 62(100.00%) family's main occupation is farming and 0(0.00%) families having no land or zero agricultural land.

Religion	Hindu	Muslim	Baudh	Other
Families	62	0	0	0
%	100.00	0.00	0.00	0.00

Total families own toilet: 16(25.81%)

Families who use toilet: 1(1.61%)

[
Education	Male	Female
1 to 4	28	36
5 to 7	25	34
8 to 10	34	29
11 to 12	20	3
Above 12	3	1
Illiterate	29	49
Total	139	152

	Caste					
ST-	NT: 62 (100.00%)					
SC:	SC: 0 (0.00%)					
OB	C: 0 (0.00%)					
	er: 0 (0.00%)					

• 28(45.16%) households have electricity.

•	Drinking		Well	Handpump	Тар	Reservoir/other
Water Sourc	Water Source:	Households (multiple correct)	0	0	62	0
		%	0.00	0.00	100.00	0.00
		70	0.00	0.00	100.00	0.00

- Families who use mosquito net (%): 44(70.97).
- Total mosquito nets in the village: 88
- In village total 161 Khat/Baaj are available and per family average is 3.
- Households who own Gotha/Cattle shed

Total	Inside	Outside
20	18	2

Ration Card	holders
Yellow 29	
Orange 19	
White 0	

32(51.61%) families have Ayushyaman Bharat and

0(0.00%) families have Mahatma Phule scheme card.

• Cooking Fuel

Fuel type	Challah/Coal	LPG/Electric
Families	62	2
%	100.00	3.23

(multiple correct)

Livestock

There are total of 175 livestock in Village. (Cow, Buffalo, Chicken, dog, etc)

In Village 8 (12.90%) families don't have single livestock.

Number of families who	As per wealth index in village there are
own following assets	51 (82.26%) (Low/Poorest)
Two-wheeler 30	9 (14.52%) (Second/Poor)
Television 3	2 (3.23%) (Middle/Medium)
Mobile 49	0 (0.00%) (Fourth/Richer)
Fridge 0	0 (0.00%) (Highest/Richest)
	Families.



AROGYA SWARAJ

People's Health in

Households with mobile phone: 7

People's Hand

Village Name: Kesner (125) Total Families: 12

• Census 2024

Village Population			Under F	ive Child	
Total Male Female Sex-ratio		Total	Sex-ratio		
58	28	30	1071	8	600

Age group	0 to 5	5 to 14	15 to 45	45 to 60	Above 60
No. of individuals	8	9	29	10	2

- Population above 14(%): 41(70.69) Married (%) 27(65.85)
 Unmarried(%) 10(24.39)
- Family Planning Operations 4 (12.90%)
- <u>Literacy rate (%):</u> 74.00
 Literacy in Male (%): 78.26
 Literacy in Females (%): 70.37
- In Village 12(100.00%) family's main occupation is farming and 1(8.33%) families having no land or zero agricultural land.

Religion	Hindu	Muslim	Baudh	Other
Families	12	0	0	0
%	100.00	0.00	0.00	0.00

Total families own toilet: 4(33.33%)

Families who use toilet: 0(0.00%)

Education	Male	Female
1 to 4	4	6
5 to 7	5	1
8 to 10	4	10
11 to 12	5	2
Above 12	0	0
Illiterate	5	8
Total	23	27

	<u>Caste</u>
	Γ-NT: 12 (100.00%)
S	C: 0 (0.00%)
OI	BC: 0 (0.00%)
	her: 0 (0.00%)

• 12(100.00%) households have electricity.

• D	Drinking		Well	Handpump	Тар	Reservoir/other
v	Vater Source:	Households (multiple correct)	0	1	12	0
		%	0.00	8.33	100.00	0.00
				1		1

- Families who use mosquito net (%): 11(91.67).
- Total mosquito nets in the village: 19
- In village total 37 Khat/Baaj are available and per family average is 3.
- Households who own Gotha/Cattle shed

Total	Inside	Outside
7	1	6

Ration Card	holders
Yellow 6	
Orange 4	
White 0	

6(50.00%) families have Ayushyaman Bharat and

0(0.00%) families have Mahatma Phule scheme card.

• Cooking Fuel

Fuel type Challah/Coal		LPG/Electric
Families	12	0
%	100.00	0.00

(multiple correct)

Livestock

There are total of 57 livestock in Village. (Cow, Buffalo, Chicken, dog, etc)

In Village 0 (0.00%) families don't have single livestock.

Number of families who	As per wealth index in village there are
own following assets	6 (50.00%) (Low/Poorest)
Two-wheeler 8	3 (25.00%) (Second/Poor)
Television 3	1 (8.33%) (Middle/Medium)
Mobile 12	1 (8.33%) (Fourth/Richer)
Fridge 0	1 (8.33%) (Highest/Richest)
	Families.



AROGYA SWARAJ

People's Health in

Households with mobile phone: 46

People's Hand

Village Name: Ropingatta (126) Total Families: 70

• Census 2024

Village Population				Under Fi	ive Child
Total	Male Female Sex-ratio			Total	Sex-ratio
414	204	210	1029	46	917

Age group	0 to 5	5 to 14	15 to 45	45 to 60	Above 60
No. of individuals	46	80	216	42	30

•	Population	above	14(%):	288(69.57)	Married	(%)	190(65.97)
		Unmar	ried(%)	73(25.35)			_ .

- Family Planning Operations 34 (15.81%)
- <u>Literacy rate (%):</u> 70.11
 Literacy in Male (%): 75.56
 Literacy in Females (%): 64.89
- In Village 45(64.29%) family's main occupation is farming and 25(35.71%) families having no land or zero agricultural land.

Religion	Hindu	Muslim	Baudh	Other
Families	68	0	0	2
%	97.14	0.00	0.00	2.86

Total families own toilet: 37(52.86%)

Families who use toilet: 26(37.14%)

Education	Male	Female
1 to 4	28	38
5 to 7	28	19
8 to 10	60	52
11 to 12	19	9
Above 12	1	4
Illiterate	44	66
Total	180	188

Caste
ST-NT: 38 (54.29%)
SC: 0 (0.00%)
OBC: 31 (44.29%)
Other: 1 (1.43%)

• 68(97.14%) households have electricity.

• Dr	rinking		Well	Handpump	Тар	Reservoir/other
W	ater Source:	Households (multiple correct)	0	26	43	1
		%	0.00	37.14	61.43	1.43

- Families who use mosquito net (%): 41(58.57).
- Total mosquito nets in the village: 81
- In village total 143 Khat/Baaj are available and per family average is 2.
- Households who own Gotha/Cattle shed

Total	Inside	Outside
15	8	7

Ration Card	holders
Yellow 30	
Orange 16	
White 0	

44(62.86%) families have Ayushyaman Bharat and

0(0.00%) families have Mahatma Phule scheme card.

• Cooking Fuel

Fuel type	Challah/Coal	LPG/Electric
Families	70	0
%	100.00	0.00

(multiple correct)

Livestock

There are total of 197 livestock in Village. (Cow, Buffalo, Chicken, dog, etc)

In Village 2 (2.86%) families don't have single livestock.

Number of families who	As per wealth index in village there are
own following assets	14 (20.00%) (Low/Poorest)
Two-wheeler 47	19 (27.14%) (Second/Poor)
Television 32	22 (31.43%) (Middle/Medium)
Mobile 51	12 (17.14%) (Fourth/Richer)
Fridge 4	3 (4.29%) (Highest/Richest)
	Families.



AROGYA SWARAJ

People's Health in

Households with mobile phone: 28

People's Hand

Village Name: Hatzhar (127) Total Families: 49

• Census 2024

Village Population				Under F	ive Child
Total	Male	Female	Sex-ratio	Total	Sex-ratio
217	109	108	991	28	1000

Age group	0 to 5	5 to 14	15 to 45	45 to 60	Above 60
No. of individuals	28	37	112	30	10

•	Population	above	14(%):	152(70.05)	Married	(%)	105(69.0)8)
		Unmar	ried(%)	34(22.37)			_	

- Family Planning Operations 20 (16.95%)
- Literacy rate (%): 69.35
 Literacy in Male (%): 77.42
 Literacy in Females (%): 61.29
- In Village 39(79.59%) family's main occupation is farming and 30(61.22%) families having no land or zero agricultural land.

Religion	Hindu	Muslim	Baudh	Other
Families	49	0	0	0
%	100.00	0.00	0.00	0.00

Total families own toilet: 5(10.20%)

Families who use toilet: 1(2.04%)

Education	Male	Female
1 to 4	20	21
5 to 7	15	10
8 to 10	31	18
11 to 12	6	8
Above 12	0	0
Illiterate	21	36
Total	93	93

Caste	
ST-NT: 47 (95.92%)	
SC: 1 (2.04%)	
OBC: 0 (0.00%)
Other: 1 (2.04	%)

• 47(95.92%) households have electricity.

Drinking Well	Handpump	Тар	Reservoir/other
Water Source: Households (multiple correct)	12	37	0
% 2.04	24.49	75.51	0.00

- Families who use mosquito net (%): 29(59.18).
- Total mosquito nets in the village: 63
- In village total 111 Khat/Baaj are available and per family average is 2.
- Households who own Gotha/Cattle shed

Total	Inside	Outside
20	2	18

Ration Card	holders
Yellow 16	
Orange 9	
White 0	

13(26.53%) families have Ayushyaman Bharat and

0(0.00%) families have Mahatma Phule scheme card.

• Cooking Fuel

Fuel type	Challah/Coal	LPG/Electric
Families	49	0
%	100.00	0.00

(multiple correct)

Livestock

There are total of 131 livestock in Village. (Cow, Buffalo, Chicken, dog, etc)

In Village 2 (4.08%) families don't have single livestock.

Number of families who	As per wealth index in village there are
own following assets	33 (67.35%) (Low/Poorest)
Two-wheeler 14	13 (26.53%) (Second/Poor)
Television 3	2 (4.08%) (Middle/Medium)
Mobile 25	0 (0.00%) (Fourth/Richer)
Fridge 1	1 (2.04%) (Highest/Richest)
_	Families.



AROGYA SWARAJ

People's Health in

People's Hand

Households with mobile phone: 19

Village Name: Alaknar (128) Total Families: 30

• Census 2024

Village Population				Under Fi	ive Child
Total	Total Male Female Sex-ratio		Total	Sex-ratio	
170	85	85	1000	13	300

Age group	0 to 5	5 to 14	15 to 45	45 to 60	Above 60
No. of individuals	13	24	95	21	17

- Population above 14(%): 133(78.24) Married (%) 76(57.14)
 Unmarried(%) 48(36.09)
- Family Planning Operations 2 (2.35%)
- <u>Literacy rate (%):</u> 70.06
 Literacy in Male (%): 76.00
 Literacy in Females (%): 64.63
- In Village 30(100.00%) family's main occupation is farming and 0(0.00%) families having no land or zero agricultural land.

Religion	Hindu	Muslim	Baudh	Other
Families	30	0	0	0
%	100.00	0.00	0.00	0.00

Total families own toilet: 2(6.67%)

Families who use toilet: 0(0.00%)

Education	Male	Female
1 to 4	12	12
5 to 7	7	13
8 to 10	29	20
11 to 12	9	7
Above 12	0	1
Illiterate	18	29
Total	75	82

	Caste
	T: 27 (90.00%)
SC:	0 (0.00%)
OBC:	3 (10.00%)
Other	

• 7(23.33%) households have electricity.

• Drinking			Well	Handpump	Тар	Reservoir/other
Water Sou	rce:	Households (multiple correct)	0	1	29	0
		%	0.00	3.33	96.67	0.00

- Families who use mosquito net (%): 3(10.00).
- Total mosquito nets in the village: 3
- In village total 96 Khat/Baaj are available and per family average is 3.
- Households who own Gotha/Cattle shed

Total	Inside	Outside
23	3	20

Ration Card	holders
Yellow 3	
Orange 8	
White 1	

15(50.00%) families have Ayushyaman Bharat and

0(0.00%) families have Mahatma Phule scheme card.

• Cooking Fuel

Fuel type Challah/Coal		LPG/Electric	
Families	30	0	
%	100.00	0.00	

(multiple correct)

Livestock

There are total of 111 livestock in Village. (Cow, Buffalo, Chicken, dog, etc)

In Village 0 (0.00%) families don't have single livestock.

Number of families who	As per wealth index in village there are
own following assets	18 (60.00%) (Low/Poorest)
Two-wheeler 12	8 (26.67%) (Second/Poor)
Television 1	4 (13.33%) (Middle/Medium)
Mobile 24	0 (0.00%) (Fourth/Richer)
Fridge 0	0 (0.00%) (Highest/Richest)
	Families.



AROGYA SWARAJ

People's Health in

People's Hand

Village Name: Morchul (129) Total Families: 18

• Census 2024

Village Population			Under F	ive Child	
Total	Total Male Female Sex-ratio		Total	Sex-ratio	
99	53	46	868	2	1000

Age group	0 to 5	5 to 14	15 to 45	45 to 60	Above 60
No. of individuals	2	20	57	12	8

- Population above 14(%): 77(77.78) Married (%) 43(55.84)
 Unmarried(%) 27(35.06)
- Family Planning Operations 6 (12.00%)
- Literacy rate (%): 70.83
 Literacy in Male (%): 80.39
 Literacy in Females (%): 60.00
- In Village 18(100.00%) family's main occupation is farming and 0(0.00%) families having no land or zero agricultural land.

Religion	Hindu	Muslim	Baudh	Other
Families	18	0	0	0
%	100.00	0.00	0.00	0.00

Total families own toilet: 10(55.56%)

Families who use toilet: 3(16.67%)

<u>Caste</u>
ST-NT: 16 (88.89%)
SC: 0 (0.00%)
OBC: 2 (11.11%)
Other: 0 (0.00%)

• 18(100.00%) households have electricity.

Г

•	Drinking		Well	Handpump	Тар	Reservoir/other
	Water Source:	Households (multiple correct)	0	18	18	0
		%	0.00	100.00	100.00	0.00

Households with mobile phone: 9

Education	Male	Female
1 to 4	13	10
5 to 7	7	7
8 to 10	10	5
11 to 12	8	3
Above 12	3	2
Illiterate	10	18
Total	51	45

- Families who use mosquito net (%): 5(27.78).
- Total mosquito nets in the village: 22
- In village total 71 Khat/Baaj are available and per family average is 4.
- Households who own Gotha/Cattle shed

Total	Inside	Outside
13	3	10

Ration Card	holders
Yellow 8	
Orange 7	
White 0	

10(55.56%) families have Ayushyaman Bharat and

0(0.00%) families have Mahatma Phule scheme card.

• Cooking Fuel

Fuel type	Challah/Coal	LPG/Electric	
Families	18	0	
%	100.00	0.00	

(multiple correct)

Livestock

There are total of 55 livestock in Village. (Cow, Buffalo, Chicken, dog, etc)

In Village 0 (0.00%) families don't have single livestock.

Number of families who	As per wealth index in village there are		
own following assets	9 (50.00%) (Low/Poorest)		
Two-wheeler 6	6 (33.33%) (Second/Poor)		
Television 3	3 (16.67%) (Middle/Medium)		
Mobile 14	0 (0.00%) (Fourth/Richer)		
Fridge 0	0 (0.00%) (Highest/Richest)		
	Families.		



AROGYA SWARAJ

People's Health in

People's Hand

Village Name: Chutingtola (130) Total Families: 25

• Census 2024

	Village	e Populatio	Under Fi	ive Child	
Total	Male	Female	Sex-ratio	Total	Sex-ratio
138	73	65	890	9	2000

Age group	0 to 5	5 to 14	15 to 45	45 to 60	Above 60
No. of individuals	9	28	79	15	7

- Population above 14(%): 101(73.19) Married (%) 65(64.36)
 Unmarried(%) 30(29.70)
- Family Planning Operations 11 (15.49%)
- <u>Literacy rate (%):</u> 72.44
 Literacy in Male (%): 84.06
 Literacy in Females (%): 58.62
- In Village 24(96.00%) family's main occupation is farming and 1(4.00%) families having no land or zero agricultural land.

Religion	Hindu	Muslim	Baudh	Other
Families	25	0	0	0
%	100.00	0.00	0.00	0.00

0	SC:	0 (0.00%)
.00	OBC:	15 (60.00%)
	Other:	0 (0.00%)

Total families own toilet: 6(24.00%)

Families who use toilet: 3(12.00%)

• 25(100.00%)	households	have
electricity.		

Well Handpump Тар **Reservoir/other** Drinking • Households Water Source: 0 25 20 0 (multiple correct) % 0.00 100.00 80.00 0.00

Households wit	th
mobile phone:	18

Education	Male	Female
1 to 4	15	8
5 to 7	11	5
8 to 10	8	11
11 to 12	20	7
Above 12	4	3
Illiterate	11	24
Total	69	58

Caste

ST-NT: 10 (40.00%)

- Families who use mosquito net (%): 19(76.00).
- Total mosquito nets in the village: 59
- In village total 85 Khat/Baaj are available and per family average is 3.
- Households who own Gotha/Cattle shed

Total	Inside	Outside
13	6	7

Ration Card	holders
Yellow 16	
Orange 8	
White 0	

22(88.00%) families have Ayushyaman Bharat and

0(0.00%) families have Mahatma Phule scheme card.

• Cooking Fuel

Fuel type	Challah/Coal	LPG/Electric	
Families	25	2	
%	100.00	8.00	

(multiple correct)

Livestock

There are total of 61 livestock in Village. (Cow, Buffalo, Chicken, dog, etc)

In Village 0 (0.00%) families don't have single livestock.

Number of families who	As per wealth index in village there are
own following assets	7 (28.00%) (Low/Poorest)
Two-wheeler 20	6 (24.00%) (Second/Poor)
Television 9	9 (36.00%) (Middle/Medium)
Mobile 22	3 (12.00%) (Fourth/Richer)
Fridge 0	0 (0.00%) (Highest/Richest)
	Families.



AROGYA SWARAJ

People's Health in

People's Hand

Village Name: Powerwel (131) Total Families: 28

• Census 2024

Village Population			Under F	ive Child	
Total	TotalMaleFemaleSex-ratioTotalSet		Sex-ratio		
156	74	82	1108	20	1000

Age group	0 to 5	5 to 14	15 to 45	45 to 60	Above 60
No. of individuals	20	34	77	14	11

- Population above 14(%): 102(65.38) Married (%) 65(63.73)
 Unmarried(%) 28(27.45)
- Family Planning Operations 0 (0.00%)
- <u>Literacy rate (%):</u> 70.37
 Literacy in Male (%): 77.78
 Literacy in Females (%): 63.89
- In Village 28(100.00%) family's main occupation is farming and 3(10.71%) families having no land or zero agricultural land.

Religion	Hindu	Muslim	Baudh	Other
Families	28	0	0	0
%	100.00	0.00	0.00	0.00

Total families own toilet: 16(57.14%)

Families who use toilet: 0(0.00%)

ST-NT	: 28 (100.00%)
SC:	0 (0.00%)
OBC:	0 (0.00%)
Other:	0 (0.00%)

• 26(92.86%) households have electricity.

Water Source: Households	voir/other
Water Source: Households 5 0 26 (multiple correct) 5 0 26	0
% 17.86 0.00 92.86 0	0.00

Households with mobile phone: 16

Education	Male	Female		
1 to 4	12	17		
5 to 7	10	14		
8 to 10	19	11		
11 to 12	6	4		
Above 12	1	0		
Illiterate	14	26		
Total	63	72		

Caste

- Families who use mosquito net (%): 22(78.57).
- Total mosquito nets in the village: 62
- In village total 95 Khat/Baaj are available and per family average is 3.
- Households who own Gotha/Cattle shed

Total	Inside	Outside
23	0	23

Ration	Card	holders
Yellow	12	
Orange	6	
White	0	

4(14.29%) families have Ayushyaman Bharat and

0(0.00%) families have Mahatma Phule scheme card.

• Cooking Fuel

Fuel type	Challah/Coal	LPG/Electric
Families	28	1
%	100.00	3.57

(multiple correct)

Livestock

There are total of 114 livestock in Village. (Cow, Buffalo, Chicken, dog, etc)

In Village 2 (7.14%) families don't have single livestock.

Number of families who	As per wealth index in village there are
own following assets	6 (21.43%) (Low/Poorest)
Two-wheeler 19	11 (39.29%) (Second/Poor)
Television 3	7 (25.00%) (Middle/Medium)
Mobile 22	4 (14.29%) (Fourth/Richer)
Fridge 0	0 (0.00%) (Highest/Richest)
Ŭ	Families.



AROGYA SWARAJ

People's Health in

Households with mobile phone: 49

People's Hand

Village Name: Tumdikasa (132) Total Families: 61

• Census 2024

	Village	Under F	ive Child		
Total Male Female Sex-ratio		Total Sex-ratio			
302	144	158	1097	26	444

Age group	0 to 5	5 to 14	15 to 45	45 to 60	Above 60
No. of individuals	26	45	146	41	44

•	Population	above	14(%):	231(76.49)	Married	(%)	151(65.37)
		Unmar	ried(%)	57(24.68)			

- Family Planning Operations 38 (21.84%)
- <u>Literacy rate (%):</u> 76.73
 Literacy in Male (%): 86.51
 Literacy in Females (%): 68.46
- In Village 31(50.82%) family's main occupation is farming and 30(49.18%) families having no land or zero agricultural land.

Religion	Hindu	Muslim	Baudh	Other
Families	61	0	0	0
%	100.00	0.00	0.00	0.00

Total families own toilet: 17(27.87%)

Families who use toilet: 13(21.31%)

Education	Male	Female
Euucation	Widle	Feiliale
1 to 4	23	26
5 to 7	11	21
8 to 10	44	31
11 to 12	23	10
Above 12	8	14
Illiterate	17	47
Total	126	149

Caste					
ST-NT: 61 (100.00%)					
SC: 0 (0.00%) OBC: 0 (0.00%)					
OBC: 0 (0.00%)					
Other: 0 (0.00%)					

^{• 57(93.44%)} households have electricity.

•	Drinking		Well	Handpump	Тар	Reservoir/other
	Water Source:	Households (multiple correct)	5	58	3	0
		%	8.20	95.08	4.92	0.00

- Families who use mosquito net (%): 59(96.72).
- Total mosquito nets in the village: 165
- In village total 189 Khat/Baaj are available and per family average is 3.
- Households who own Gotha/Cattle shed

Total	Inside	Outside
23	5	18

Ration Card holders
Yellow 42
Orange 15
White 0

44(72.13%) families have Ayushyaman Bharat and

0(0.00%) families have Mahatma Phule scheme card.

• Cooking Fuel

Fuel type		Challah/Coal	LPG/Electric		
	Families	59	14		
%		96.72	22.95		

(multiple correct)

Livestock

There are total of 108 livestock in Village. (Cow, Buffalo, Chicken, dog, etc)

In Village 14 (22.95%) families don't have single livestock.

Number of families who	As per wealth index in village there are		
own following assets	11 (18.03%) (Low/Poorest)		
Two-wheeler 38	20 (32.79%) (Second/Poor)		
Television 21	16 (26.23%) (Middle/Medium)		
Mobile 53	11 (18.03%) (Fourth/Richer)		
Fridge 1	3 (4.92%) (Highest/Richest)		
	Families.		



AROGYA SWARAJ

People's Health in

Households with mobile phone: 51

People's Hand

Village Name: Khedegav (133) Total Families: 76

• Census 2024

	Villag	e Populatio	Under Five Child		
Total	Male	Female	Sex-ratio	Total	Sex-ratio
369	184	185	1005	28	1333

Age group	0 to 5	5 to 14	15 to 45	45 to 60	Above 60
No. of individuals	28	47	198	60	36

•	Population	above	14(%):	294(79.67)	Married	(%)	199(67.69)
		Unmar	ried(%)	68(23.13)			

- Family Planning Operations 109 (48.23%)
- Literacy rate (%): 81.12
 Literacy in Male (%): 88.82
 Literacy in Females (%): 73.37
- In Village 65(85.53%) family's main occupation is farming and 11(14.47%) families having no land or zero agricultural land.

Religion	Hindu	Muslim	Baudh	Other
Families	76	0	0	0
%	100.00	0.00	0.00	0.00

Total families own toilet: 41(53.95%)

Families who use toilet: 40(52.63%)

Education	Male	Female
1 to 4	26	22
5 to 7	25	22
8 to 10	46	38
11 to 12	28	20
Above 12	26	22
Illiterate	19	45
Total	170	169

<u>Caste</u>			
ST-NT: 76 (100.00%)			
SC: 0 (0.00%) OBC: 0 (0.00%)			
OBC: 0 (0.00%)			
Other: 0 (0.00%)			

^{• 63(82.89%)} households have electricity.

• Drinking		Well	Handpump	Тар	Reservoir/other
Water Source:	Households (multiple correct)	38	2	47	0
	%	50.00	2.63	61.84	0.00
	<u> </u>				1

- Families who use mosquito net (%): 57(75.00).
- Total mosquito nets in the village: 168
- In village total 265 Khat/Baaj are available and per family average is 3.
- Households who own Gotha/Cattle shed

Total	Inside	Outside
42	21	21

Ration Card	holders
Yellow 68	
Orange 1	
White 1	

71(93.42%) families have Ayushyaman Bharat and

0(0.00%) families have Mahatma Phule scheme card.

• Cooking Fuel

(multiple correct)

Fuel type	Challah/Coal	LPG/Electric
Families	76	27
%	100.00	35.53

Livestock

There are total of 201 livestock in Village. (Cow, Buffalo, Chicken, dog, etc)

In Village 7 (9.21%) families don't have single livestock.

Number of families who	As per wealth index in village there are
own following assets	11 (14.47%) (Low/Poorest)
Two-wheeler 46	6 (7.89%) (Second/Poor)
Television 31	24 (31.58%) (Middle/Medium)
Mobile 71	20 (26.32%) (Fourth/Richer)
Fridge 6	15 (19.74%) (Highest/Richest)
Ŭ	Families.



AROGYA SWARAJ

People's Health in

People's Hand

Households with mobile phone: 19

Village Name: Phulkodo (134) Total Families: 37

• Census 2024

Village Population		Under F	ive Child		
Total	Male	Female	Sex-ratio	Total	Sex-ratio
163	99	64	646	15	250

Age group	0 to 5	5 to 14	15 to 45	45 to 60	Above 60
No. of individuals	15	30	79	26	13

- Population above 14(%): 118(72.39) Married (%) 76(64.41)
 Unmarried(%) 32(27.12)
- Family Planning Operations 30 (34.88%)
- <u>Literacy rate (%):</u> 75.00
 Literacy in Male (%): 81.61
 Literacy in Females (%): 65.57
- In Village 23(62.16%) family's main occupation is farming and 14(37.84%) families having no land or zero agricultural land.

Religion	Hindu	Muslim	Baudh	Other
Families	37	0	0	0
%	100.00	0.00	0.00	0.00

Total families own toilet: 2(5.41%)

Families who use toilet: 2(5.41%)

Education	Male	Female
1 to 4	16	12
5 to 7	18	11
8 to 10	20	13
11 to 12	13	1
Above 12	4	3
Illiterate	16	21
Total	87	61

Caste
ST-NT: 37 (100.00%)
SC: 0 (0.00%)
OBC: 0 (0.00%)
Other: 0 (0.00%)

• 5(13.51%) households have electricity.

Water Source:Households (multiple correct)22360	• Drinking		Well	Handpump	Тар	Reservoir/other
	Water Sourc	·e.	2	2	36	0
% 5.41 5.41 97.30 0.00		%	5.41	5.41	97.30	0.00

- Families who use mosquito net (%): 3(8.11).
- Total mosquito nets in the village: 7
- In village total 99 Khat/Baaj are available and per family average is 3.
- Households who own Gotha/Cattle shed

Total	Inside	Outside
20	9	11

Ration Card	holders
Yellow 25	
Orange 1	
White 0	

14(37.84%) families have Ayushyaman Bharat and

0(0.00%) families have Mahatma Phule scheme card.

• Cooking Fuel

(multiple correct)

Fuel type	Challah/Coal	LPG/Electric
Families	37	5
%	100.00	13.51

Livestock

There are total of 150 livestock in Village. (Cow, Buffalo, Chicken, dog, etc)

In Village 0 (0.00%) families don't have single livestock.

Number of families who	As per wealth index in village there are
own following assets	22 (59.46%) (Low/Poorest)
Two-wheeler 14	8 (21.62%) (Second/Poor)
Television 3	4 (10.81%) (Middle/Medium)
Mobile 28	3 (8.11%) (Fourth/Richer)
Fridge 0	0 (0.00%) (Highest/Richest)
	Families.



AROGYA SWARAJ

People's Health in

Households with mobile phone: 3

People's Hand

Village Name: Kehkawahi (135) Total Families: 55

• Census 2024

	Village	e Populatio	n	Under F	ive Child
Total	Male	Female	Sex-ratio	Total	Sex-ratio
289	151	138	914	28	1154

Age group	0 to 5	5 to 14	15 to 45	45 to 60	Above 60
No. of individuals	28	70	140	24	27

- Population above 14(%): 191(66.09) Married (%) 129(67.54)
 Unmarried(%) 45(23.56)
- Family Planning Operations 16 (10.96%)
- <u>Literacy rate (%):</u> 77.78
 Literacy in Male (%): 80.43
 Literacy in Females (%): 74.80
- In Village 54(98.18%) family's main occupation is farming and 0(0.00%) families having no land or zero agricultural land.

Religion	Hindu	Muslim	Baudh	Other
Families	55	0	0	0
%	100.00	0.00	0.00	0.00

Total families own toilet: 4	45(81.82%)
------------------------------	------------

Families who use toilet: 44(80.00%)

Education	Male	Female
1 to 4	25	38
5 to 7	33	32
8 to 10	52	20
11 to 12	1	2
Above 12	0	0
Illiterate	27	31
Total	138	123

Caste	
ST-NT: 55 (100.0)%)
SC: 0 (0.00%)	
OBC: 0 (0.00%)	
Other: 0 (0.009	

• 40(72.73%) households have electricity.

Water Source: Households 0 0 55 0	Drinking		Well	Handpump	Тар	Reservoir/other
	Water Source:	Households (multiple correct)	0	0	55	0
% 0.00 0.00 100.00 0.00		%	0.00	0.00	100.00	0.00

- Families who use mosquito net (%): 55(100.00).
- Total mosquito nets in the village: 170
- In village total 217 Khat/Baaj are available and per family average is 4.
- Households who own Gotha/Cattle shed

Total	Inside	Outside
55	0	55

Ration Card	holders
Yellow 47	
Orange 8	
White 0	

55(100.00%) families have Ayushyaman Bharat and

0(0.00%) families have Mahatma Phule scheme card.

• Cooking Fuel

Fuel type	Challah/Coal	LPG/Electric	
Families	55	1	
%	100.00	1.82	

(multiple correct)

Livestock

There are total of 180 livestock in Village. (Cow, Buffalo, Chicken, dog, etc)

In Village 0 (0.00%) families don't have single livestock.

Number of families who	As per wealth index in village there are
own following assets	14 (25.45%) (Low/Poorest)
Two-wheeler 0	39 (70.91%) (Second/Poor)
Television 0	2 (3.64%) (Middle/Medium)
Mobile 0	0 (0.00%) (Fourth/Richer)
Fridge 0	0 (0.00%) (Highest/Richest)
	Families.



AROGYA SWARAJ

People's Health in

People's Hand

Village Name: Rampur (136) Total Families: 37

• Census 2024

Village Population			Under F	ive Child	
Total Male Female Sex-ratio		Total	Sex-ratio		
195	101	94	931	17	545

Age group	0 to 5	5 to 14	15 to 45	45 to 60	Above 60
No. of individuals	17	34	104	29	11

- Population above 14(%): 144(73.85) Married (%) 91(63.19)
 Unmarried(%) 43(29.86)
- Family Planning Operations 26 (25.74%)
- <u>Literacy rate (%):</u> 76.97
 Literacy in Male (%): 83.33
 Literacy in Females (%): 70.45
- In Village 8(21.62%) family's main occupation is farming and 29(78.38%) families having no land or zero agricultural land.

Religion	Hindu	Muslim	Baudh	Other
Families	37	0	0	0
%	100.00	0.00	0.00	0.00

Total families own toilet: 16(43.24%)

Families who use toilet: 13(35.14%)

<u>Caste</u>
ST-NT: 30 (81.08%)
SC: 0 (0.00%)
OBC: 7 (18.92%)
Other: 0 (0.00%)

• 31(83.78%) households have electricity.

• L	Drinking		Well	Handpump	Тар	Reservoir/other
V	Water Source:	Households (multiple correct)	2	0	37	0
		%	5.41	0.00	100.00	0.00

mobile phone: 30

Households with

Education	Male	Female
1 to 4	17	20
5 to 7	9	10
8 to 10	30	17
11 to 12	14	12
Above 12	5	3
Illiterate	15	26
Total	90	88

- Families who use mosquito net (%): 16(43.24).
- Total mosquito nets in the village: 32
- In village total 107 Khat/Baaj are available and per family average is 3.
- Households who own Gotha/Cattle shed

Total	Inside	Outside
18	3	15

Ration	Card	holders
Yellow	30	
Orange	1	
White	0	

8(21.62%) families have Ayushyaman Bharat and

0(0.00%) families have Mahatma Phule scheme card.

• Cooking Fuel

(multiple	correct)	

Fuel type	Challah/Coal	LPG/Electric	
Families	37	7	
%	100.00	18.92	

Livestock

There are total of 104 livestock in Village. (Cow, Buffalo, Chicken, dog, etc)

In Village 3 (8.11%) families don't have single livestock.

Number of families who	As per wealth index in village there are		
own following assets	15 (40.54%) (Low/Poorest)		
Two-wheeler 13	10 (27.03%) (Second/Poor)		
Television 5	9 (24.32%) (Middle/Medium)		
Mobile 37	0 (0.00%) (Fourth/Richer)		
Fridge 2	3 (8.11%) (Highest/Richest)		
	Families.		



AROGYA SWARAJ

People's Health in

People's Hand

Households with mobile phone: 19

Village Name: Devsur (137) Total Families: 28

• Census 2024

Village Population			Under F	ive Child	
Total	Total Male Female Sex-ratio		Total	Sex-ratio	
161	81	80	988	19	1111

Age group	0 to 5	5 to 14	15 to 45	45 to 60	Above 60
No. of individuals	19	31	81	21	9

- Population above 14(%): 111(68.94) Married (%) 65 ٠ Unmarried(%) 40(36.04) Ec
- Family Planning Operations 6 (8.45%) ٠
- Literacy rate (%): 85.21 Literacy in Male (%): 88.89 Literacy in Females (%): 81.43
- In Village 28(100.00%) family's main occupation is farming and 0(0.00%) families having no land or zero agricultural land.

Religion	Hindu	Muslim	Baudh	Other
Families	28	0	0	0
%	100.00	0.00	0.00	0.00

Total families own toilet: 14(50.00%)

Families who use toilet: 4(14.29%)

ST-NT	28 (100.00%)
SC:	0 (0.00%)
OBC:	0 (0.00%)
Other:	0 (0.00%)

• 28(100.00%) households have electricity.

•	Drinking		Well	Handpump	Тар	Reservoir/other
Water Sourc	Water Source:	Households (multiple correct)	18	0	10	0
		%	64.29	0.00	35.71	0.00
		70	01120	0.00	00171	0.00

5(58.56)		
ducation	Male	Female
to 4	11	16

10

19

14

5

8

72

8

19

7

0

13

70

1

5 to 7

8 to 10

11 to 12

Above 12

Illiterate

Total

- Families who use mosquito net (%): 4(14.29).
- Total mosquito nets in the village: 10
- In village total 93 Khat/Baaj are available and per family average is 3.
- Households who own Gotha/Cattle shed

Total	Inside	Outside
19	0	19

Ration Card holders	
Yellow 8	
Orange 16	
White 0	

16(57.14%) families have Ayushyaman Bharat and

0(0.00%) families have Mahatma Phule scheme card.

• Cooking Fuel

Fuel type Challah/Coal		LPG/Electric
Families	25	3
%	89.29	10.71

(multiple correct)

Livestock

There are total of 92 livestock in Village. (Cow, Buffalo, Chicken, dog, etc)

In Village 2 (7.14%) families don't have single livestock.

Number of families who	As per wealth index in village there are
own following assets	8 (28.57%) (Low/Poorest)
Two-wheeler 14	10 (35.71%) (Second/Poor)
Television 4	9 (32.14%) (Middle/Medium)
Mobile 27	0 (0.00%) (Fourth/Richer)
Fridge 0	1 (3.57%) (Highest/Richest)
	Families.



AROGYA SWARAJ

People's Health in

People's Hand

Households with mobile phone: 57

Village Name: Vadgaon (Kosmi) (138) Total Families: 86

• Census 2024

Village Population			Under F	ive Child	
Total	Male	Male Female Sex-ratio		Total	Sex-ratio
513	275	238	865	57	676

Age group	0 to 5	5 to 14	15 to 45	45 to 60	Above 60
No. of individuals	57	112	249	53	42

•	Population	above	14(%):	344(67.06)	Married	(%)	197(57	.27)
		Unmar	ried(%)	119(34.59)				

- Family Planning Operations 19 (8.44%)
- Literacy rate (%): 70.48
 Literacy in Male (%): 79.17
 Literacy in Females (%): 60.75
- In Village 85(98.84%) family's main occupation is farming and 2(2.33%) families having no land or zero agricultural land.

Religion	Hindu	Muslim	Baudh	Other
Families	83	0	0	3
%	96.51	0.00	0.00	3.49

ST-NT: 82 (95.35%)	
ST-NT: 82 (95.35%) SC: 0 (0.00%)	
OBC: 3 (3.49%)	
Other: 1 (1.16%)	

Total families own toilet: 30(34.88%)

Families who use toilet: 1(1.16%)

• 84(97.67%) households have electricity.

•	Drinking		Well	Handpump	Тар	Reservoir/other
	Water Source:	Households (multiple correct)	41	0	44	2
		%	47.67	0.00	51.16	2.33

53	4	-2
(57.27)		
cation	Male	Female
4	62	48

Education	Male	Female
1 to 4	62	48
5 to 7	41	18
8 to 10	56	36
11 to 12	23	17
Above 12	4	4
Illiterate	50	84
Total	240	214

Caste

- Families who use mosquito net (%): 2(2.33).
- Total mosquito nets in the village: 5
- In village total 326 Khat/Baaj are available and per family average is 4.
- Households who own Gotha/Cattle shed

Total	Inside	Outside
77	1	76

Ration Card	holders
Yellow 18	
Orange 50	
White 0	

37(43.02%) families have Ayushyaman Bharat and

0(0.00%) families have Mahatma Phule scheme card.

• Cooking Fuel

(multiple correct)

Fuel type Challah/Coal		LPG/Electric	
Families	85	1	
%	98.84	1.16	

• Livestock

There are total of 344 livestock in Village. (Cow, Buffalo, Chicken, dog, etc)

In Village 2 (2.33%) families don't have single livestock.

Number of families who	As per wealth index in village there are
own following assets	59 (68.60%) (Low/Poorest)
Two-wheeler 22	22 (25.58%) (Second/Poor)
Television 2	5 (5.81%) (Middle/Medium)
Mobile 74	0 (0.00%) (Fourth/Richer)
Fridge 0	0 (0.00%) (Highest/Richest)
	Families.



AROGYA SWARAJ

People's Health in

People's Hand

Village Name: Kisneli (139) Total Families: 60

• Census 2024

	Village	Under F	ive Child		
Total Male		Female Sex-ratio		Total	Sex-ratio
348	167	181	1084	42	826

Age group	0 to 5	5 to 14	15 to 45	45 to 60	Above 60
No. of individuals	42	83	158	33	32

•	Population	above	14(%):	223(64.08)	Married	(%)	145(65.02)
		Unmar	ried(%)	60(26.91)			

- Family Planning Operations 17 (10.43%) ٠
- Literacy rate (%): 77.12 Literacy in Male (%): 83.33 Literacy in Females (%): 71.60
- In Village 56(93.33%) family's main occupation is farming and 4(6.67%) families having no land or zero agricultural land.

Religion	Hindu	Muslim	Baudh	Other
Families	60	0	0	0
%	100.00	0.00	0.00	0.00

Total families own toilet: 32(53.33%)

Families who use toilet: 14(23.33%)

<u>Caste</u>							
ST-NT: 60 (100.00%)							
SC: 0 (0.00%)							
OBC: 0 (0.00%)							
Other: 0 (0.00%)							

• 56(93.33%) households have electricity.

Water Source:Households (multiple correct)115440	• Drinking		Well	Handpump	Тар	Reservoir/other
	Water Source:	σ.	11	5	44	0
% 18.33 8.33 73.33 0.00		%	18.33	8.33	73.33	0.00

Households with mobile phone: 46

Education Male Female 1 to 4 30 34 5 to 7 28 30 8 to 10 38 29 11 to 12 14 10 Above 12 8 8 Illiterate 24 46 Total 144 162

- Families who use mosquito net (%): 13(21.67).
- Total mosquito nets in the village: 29
- In village total 206 Khat/Baaj are available and per family average is 3.
- Households who own Gotha/Cattle shed

Total	Inside	Outside	
42	0	42	

Ration Card	holders
Yellow 18	
Orange 25	
White 0	

14(23.33%) families have Ayushyaman Bharat and

0(0.00%) families have Mahatma Phule scheme card.

• Cooking Fuel

(multiple correct)

Fuel type	Challah/Coal	LPG/Electric	
Families	59	1	
%	98.33	1.67	

Livestock

There are total of 185 livestock in Village. (Cow, Buffalo, Chicken, dog, etc)

In Village 13 (21.67%) families don't have single livestock.

Number of families who	As per wealth index in village there are
own following assets	25 (41.67%) (Low/Poorest)
Two-wheeler 31	28 (46.67%) (Second/Poor)
Television 5	2 (3.33%) (Middle/Medium)
Mobile 56	3 (5.00%) (Fourth/Richer)
Fridge 1	2 (3.33%) (Highest/Richest)
	Families.



AROGYA SWARAJ

People's Health in

People's Hand

Households with mobile phone: 22

Village Name: Gurekasa (140) Total Families: 42

• Census 2024

	Village	Under F	ive Child		
Total	Male	Female	Sex-ratio	Total	Sex-ratio
232	117	115	983	19	1714

Age group	0 to 5	5 to 14	15 to 45	45 to 60	Above 60
No. of individuals	19	39	126	29	19

•	Population	above	14(%):	174(75.00)	Married	(%)	106(60.9	92)
		Unmar	ried(%)	54(31.03)				

- Family Planning Operations 14 (11.67%)
- Literacy rate (%): 77.93
 Literacy in Male (%): 85.45
 Literacy in Females (%): 69.90
- In Village 38(90.48%) family's main occupation is farming and 2(4.76%) families having no land or zero agricultural land.

Religion	Hindu	Muslim	Baudh	Other
Families	38	0	3	1
%	90.48	0.00	7.14	2.38

Total	families	own	toilet:	15(35.71%)	
		• • • • • •		10(0017170)	

Families who use toilet: 6(14.29%)

Education	Male	Female
1 to 4	25	25
5 to 7	15	10
8 to 10	43	31
11 to 12	6	6
Above 12	1	0
Illiterate	16	31
Total	110	103

Caste
ST-NT: 34 (80.95%)
SC: 3 (7.14%)
OBC: 5 (11.90%)
Other: 0 (0.00%)

• 17(40.48%) households have electricity.

Drinking		Well	Handpump	Тар	Reservoir/other
Water Source:	Households (multiple correct)	2	0	41	0
	%	4.76	0.00	97.62	0.00
					•

- Families who use mosquito net (%): 6(14.29).
- Total mosquito nets in the village: 10
- In village total 108 Khat/Baaj are available and per family average is 3.
- Households who own Gotha/Cattle shed

Total	Inside	Outside
10	0	10

Ration Card	holders
Yellow 28	
Orange 3	
White 0	

12(28.57%) families have Ayushyaman Bharat and

0(0.00%) families have Mahatma Phule scheme card.

• Cooking Fuel

Fuel type Challah/Coal		LPG/Electric
Families	42	0
%	100.00	0.00

(multiple correct)

Livestock

There are total of 147 livestock in Village. (Cow, Buffalo, Chicken, dog, etc)

In Village 1 (2.38%) families don't have single livestock.

Number of families who	As per wealth index in village there are
own following assets	23 (54.76%) (Low/Poorest)
Two-wheeler 21	12 (28.57%) (Second/Poor)
Television 13	5 (11.90%) (Middle/Medium)
Mobile 31	2 (4.76%) (Fourth/Richer)
Fridge 0	0 (0.00%) (Highest/Richest)
	Families.



AROGYA SWARAJ

People's Health in

People's Hand

Village Name: Marma (141) Total Families: 26

• Census 2024

Village Population				Under F	ive Child
Total	Male	Female	Sex-ratio	Total	Sex-ratio
151	79	72	911	11	833

Age group	0 to 5	5 to 14	15 to 45	45 to 60	Above 60
No. of individuals	11	40	78	13	9

•	Population	above	14(%):	100(66.23)	Married	(%)	64(64	.00)
		Unmai	ried(%)	31(31.00)				

- Family Planning Operations 3 (4.35%)
- Literacy rate (%): 74.64
 Literacy in Male (%): 83.10
 Literacy in Females (%): 65.67
- In Village 19(73.08%) family's main occupation is farming and 7(26.92%) families having no land or zero agricultural land.

Religion	Hindu	Muslim	Baudh	Other
Families	26	0	0	0
%	100.00	0.00	0.00	0.00

Total families own toilet: 1(3.85%)

Families who use toilet: 0(0.00%)

Education	Male	Female
1 to 4	13	12
5 to 7	15	14
8 to 10	12	13
11 to 12	18	4
Above 12	1	1
Illiterate	12	23
Total	71	67

Caste
ST-NT: 26 (100.00%)
SC: 0 (0.00%)
OBC: 0 (0.00%)
Other: 0 (0.00%)

• 26(100.00%) households have electricity.

Water Source:Households (multiple correct)21	24	0	0
% 80.77	92.31	0.00	0.00

Households with mobile phone: 16

Above 60

- Families who use mosquito net (%): 2(7.69).
- Total mosquito nets in the village: 3
- In village total 81 Khat/Baaj are available and per family average is 3.
- Households who own Gotha/Cattle shed

Total	Inside	Outside
26	0	26

Ration Card	holders
Yellow 26	
Orange 0	
White 0	

2(7.69%) families have Ayushyaman Bharat and

0(0.00%) families have Mahatma Phule scheme card.

• Cooking Fuel

Fuel type	Challah/Coal	LPG/Electric	
Families	26	0	
%	100.00	0.00	

(multiple correct)

Livestock

There are total of 115 livestock in Village. (Cow, Buffalo, Chicken, dog, etc)

In Village 0 (0.00%) families don't have single livestock.

Number of families who	As per wealth index in village there are
own following assets	19 (73.08%) (Low/Poorest)
Two-wheeler 16	7 (26.92%) (Second/Poor)
Television 0	0 (0.00%) (Middle/Medium)
Mobile 14	0 (0.00%) (Fourth/Richer)
Fridge 0	0 (0.00%) (Highest/Richest)
	Families.



AROGYA SWARAJ

Village Name: Sindesur (Yerkad) (142) Total Families: 29

People's Health in

Households with mobile phone: 23

People's Hand

• Census 2024

Village Population				Under F	ive Child
Total	Male	Female	Sex-ratio	Total	Sex-ratio
133	70	63	900	9	800

Age group	0 to 5	5 to 14	15 to 45	45 to 60	Above 60
No. of individuals	9	17	71	15	21

•	Population	above	14(%):	107(80.45)	Married	(%)	54(50.	.47)
		Unmai	ried(%)	38(35.51)				-

- Family Planning Operations 5 (7.25%)
- Literacy rate (%): 77.42
 Literacy in Male (%): 87.69
 Literacy in Females (%): 66.10
- In Village 27(93.10%) family's main occupation is farming and 2(6.90%) families having no land or zero agricultural land.

Religion	Hindu	Muslim	Baudh	Other
Families	29	0	0	0
%	100.00	0.00	0.00	0.00

Total families own toilet: 21(72.41%)

Families who use toilet: 17(58.62%)

Education	Male	Female
1 to 4	8	5
5 to 7	10	7
8 to 10	14	9
11 to 12	18	13
Above 12	7	5
Illiterate	8	20
Total	65	59

Caste
ST-NT: 29 (100.00%)
SC: 0 (0.00%)
OBC: 0 (0.00%)
Other: 0 (0.00%)

• 27(93.10%) households have electricity.

Water Source: Households 2 13 16 0	
(multiple correct)	
% 6.90 44.83 55.17 0.00	

- Families who use mosquito net (%): 27(93.10).
- Total mosquito nets in the village: 80
- In village total 96 Khat/Baaj are available and per family average is 3.
- Households who own Gotha/Cattle shed

Total	Inside	Outside
16	9	7

Ration Card	holders
Yellow 10	
Orange 14	Ļ
White 0	

1(3.45%) families have Ayushyaman Bharat and

0(0.00%) families have Mahatma Phule scheme card.

• Cooking Fuel

Fuel type	Challah/Coal	LPG/Electric
Families	29	2
%	100.00	6.90

(multiple correct)

Livestock

There are total of 75 livestock in Village. (Cow, Buffalo, Chicken, dog, etc)

In Village 2 (6.90%) families don't have single livestock.

Number of families who	As per wealth index in village there are
own following assets	4 (13.79%) (Low/Poorest)
Two-wheeler 15	5 (17.24%) (Second/Poor)
Television 10	9 (31.03%) (Middle/Medium)
Mobile 24	8 (27.59%) (Fourth/Richer)
Fridge 4	3 (10.34%) (Highest/Richest)
	Families.



AROGYA SWARAJ

People's Health in

Households with mobile phone: 54

People's Hand

Village Name: Erpdhodri (143) Total Families: 79

• Census 2024

Village Population			Under F	ive Child	
Total	Male	Female	Sex-ratio	Total	Sex-ratio
373	188	185	984	22	1200

Age group	0 to 5	5 to 14	15 to 45	45 to 60	Above 60
No. of individuals	22	77	180	57	37

•	Population	above	14(%):	274(73.46)	Married	(%)	157(57.30	0)
		Unmar	ried(%)	92(33.58)				

- Family Planning Operations 23 (12.64%)
- Literacy rate (%): 82.23
 Literacy in Male (%): 89.20
 Literacy in Females (%): 75.14
- In Village 63(79.75%) family's main occupation is farming and 16(20.25%) families having no land or zero agricultural land.

Religion	Hindu	Muslim	Baudh	Other
Families	78	0	1	0
%	98.73	0.00	1.27	0.00

Total families own toilet: 23(29.11%)

Families who use toilet: 22(27.85%)

Education	Male	Female
1 to 4	39	32
5 to 7	27	21
8 to 10	52	48
11 to 12	23	19
Above 12	16	10
Illiterate	19	43
Total	176	173

	<u>Caste</u>
ST-NT	: 78 (98.73%)
SC:	1 (1.27%)
OBC:	0 (0.00%)
Other:	

• 57(72.15%) households have electricity.

•	Drinking		Well	Handpump	Тар	Reservoir/other
	Water Source:	Households (multiple correct)	63	0	20	0
		%	79.75	0.00	25.32	0.00
						1

- Families who use mosquito net (%): 42(53.16).
- Total mosquito nets in the village: 82
- In village total 234 Khat/Baaj are available and per family average is 3.
- Households who own Gotha/Cattle shed

Total	Inside	Outside
47	0	47

Ration Card	holders
Yellow 51	
Orange 15	
White 0	

34(43.04%) families have Ayushyaman Bharat and

0(0.00%) families have Mahatma Phule scheme card.

• Cooking Fuel

Fuel type	Challah/Coal	LPG/Electric
Families	79	4
% 100.00		5.06

(multiple correct)

Livestock

There are total of 230 livestock in Village. (Cow, Buffalo, Chicken, dog, etc)

In Village 6 (7.59%) families don't have single livestock.

Number of families who	As per wealth index in village there are
own following assets	32 (40.51%) (Low/Poorest)
Two-wheeler 30	14 (17.72%) (Second/Poor)
Television 18	20 (25.32%) (Middle/Medium)
Mobile 64	8 (10.13%) (Fourth/Richer)
Fridge 2	5 (6.33%) (Highest/Richest)
	Families.



AROGYA SWARAJ

People's Health in

Households with mobile phone: 27

People's Hand

Village Name: Kavadikasa (144) Total Families: 33

• Census 2024

	Village	e Populatio	Under F	ive Child	
Total	Male	Female	Sex-ratio	Total	Sex-ratio
178	79	99	1253	13	857

Age group	0 to 5	5 to 14	15 to 45	45 to 60	Above 60
No. of individuals	13	30	96	20	19

- Population above 14(%): 135(75.84) Married (%) 72(53.33)
 Unmarried(%) 54(40.00)
- Family Planning Operations 2 (2.47%)
- Literacy rate (%): 80.61
 Literacy in Male (%): 84.72
 Literacy in Females (%): 77.42
- In Village 29(87.88%) family's main occupation is farming and 4(12.12%) families having no land or zero agricultural land.

Religion Hindu M		Muslim	Baudh	Other
Families	33	0	0	0
%	100.00	0.00	0.00	0.00

Total families own toilet: 7(21.21%)

Families who use toilet: 3(9.09%)

Education	Male	Female
1 to 4	11	15
5 to 7	7	13
8 to 10	25	21
11 to 12	16	20
Above 12	2	3
Illiterate	11	21
Total	72	93

<u>Caste</u>		
ST-NT: 33 (100.00%)		
SC: 0 (0.00%)		
OBC: 0 (0.00%)		
Other: 0 (0.00%)		

• 27(81.82%) households have electricity.

Drinking		Well	Handpump	Тар	Reservoir/other
Water Source:	Households (multiple correct)	0	0	33	0
	%	0.00	0.00	100.00	0.00

- Families who use mosquito net (%): 11(33.33).
- Total mosquito nets in the village: 20
- In village total 107 Khat/Baaj are available and per family average is 3.
- Households who own Gotha/Cattle shed

Total	Inside	Outside
25	2	23

Ration Card	holders
Yellow 17	
Orange 4	
White 0	

24(72.73%) families have Ayushyaman Bharat and

0(0.00%) families have Mahatma Phule scheme card.

• Cooking Fuel

Fuel type	Challah/Coal	LPG/Electric
Families	32	1
%	96.97	3.03

(multiple correct)

Livestock

There are total of 134 livestock in Village. (Cow, Buffalo, Chicken, dog, etc)

In Village 0 (0.00%) families don't have single livestock.

Number of families who	As per wealth index in village there are
own following assets	5 (15.15%) (Low/Poorest)
Two-wheeler 12	12 (36.36%) (Second/Poor)
Television 7	9 (27.27%) (Middle/Medium)
Mobile 30	6 (18.18%) (Fourth/Richer)
Fridge 2	1 (3.03%) (Highest/Richest)
	Families.



AROGYA SWARAJ

People's Health in

Households with mobile phone: 25

People's Hand

Village Name: Karem-Yan (145) Total Families: 31

• Census 2024

Village Population			Under F	ive Child	
Total	Male	Female	Sex-ratio	Total	Sex-ratio
171	93	78	839	8	600

Age group	0 to 5	5 to 14	15 to 45	45 to 60	Above 60
No. of individuals	8	29	95	24	15

- Population above 14(%): 134(78.36) Married (%) 77(57.46)
 Unmarried(%) 52(38.81)
 Education
- Family Planning Operations 1 (1.22%)
- <u>Literacy rate (%):</u> 71.78
 Literacy in Male (%): 77.27
 Literacy in Females (%): 65.33
- In Village 19(61.29%) family's main occupation is farming and 12(38.71%) families having no land or zero agricultural land.

5 to 7	15	7
8 to 10	12	10
11 to 12	20	13
Above 12	7	7
Illiterate	20	26
Total	88	75

Caste

Male

14

1 to 4

Female

12

Religion	Hindu	Muslim	Baudh	Other
Families	31	0	0	0
%	100.00	0.00	0.00	0.00

ST-NT:	31 (100.00%)
SC: 0	0.00%)
OBC:	0 (0.00%)
Other:	0 (0.00%)

Total families own toilet: 18(58.06%)

Families who use toilet: 18(58.06%)

• 18(58.06%)	households	have
electricity.		

• Drinking		Well	Handpump	Тар	Reservoir/other
Water Source:	Households (multiple correct)	5	0	27	0
	%	16.13	0.00	87.10	0.00
					I

- Families who use mosquito net (%): 13(41.94).
- Total mosquito nets in the village: 28
- In village total 96 Khat/Baaj are available and per family average is 3.
- Households who own Gotha/Cattle shed

Total	Inside	Outside
24	1	23

Ration Card	holders
Yellow 16	
Orange 8	
White 0	

14(45.16%) families have Ayushyaman Bharat and

0(0.00%) families have Mahatma Phule scheme card.

• Cooking Fuel

Fuel type	Challah/Coal	LPG/Electric
Families	31	0
%	100.00	0.00

(multiple correct)

Livestock

There are total of 108 livestock in Village. (Cow, Buffalo, Chicken, dog, etc)

In Village 1 (3.23%) families don't have single livestock.

Number of families who	As per wealth index in village there are
own following assets	7 (22.58%) (Low/Poorest)
Two-wheeler 15	11 (35.48%) (Second/Poor)
Television 5	6 (19.35%) (Middle/Medium)
Mobile 25	5 (16.13%) (Fourth/Richer)
Fridge 1	2 (6.45%) (Highest/Richest)
	Families.



AROGYA SWARAJ

People's Health in

People's Hand

Households with mobile phone: 0

Village Name: Bhojgatta (146) Total Families: 20

• Census 2024

Village Population			Under F	ive Child	
Total	tal Male Female Sex-ratio		Total	Sex-ratio	
141	77	64	831	15	1143

Age group	0 to 5	5 to 14	15 to 45	45 to 60	Above 60
No. of individuals	15	27	57	21	21

- Population above 14(%): 99(70.21) Married (%) 61(61.62)
 Unmarried(%) 36(36.36)
- Family Planning Operations 0 (0.00%)
- <u>Literacy rate (%):</u> 58.73
 Literacy in Male (%): 65.71
 Literacy in Females (%): 50.00
- In Village 20(100.00%) family's main occupation is farming and 0(0.00%) families having no land or zero agricultural land.

Religion	Hindu	Muslim	Baudh	Other
Families	20	0	0	0
%	100.00	0.00	0.00	0.00

Total families own toilet: 9(45.00%)

Families who use toilet: 9(45.00%)

Education	Male	Female
1 to 4	13	10
5 to 7	9	10
8 to 10	11	5
11 to 12	7	3
Above 12	6	0
Illiterate	24	28
Total	70	56

Caste
ST-NT: 20 (100.00%)
SC: 0 (0.00%)
OBC: 0 (0.00%)
Other: 0 (0.00%)

• 20(100.00%) households have electricity.

•	Drinking		Well	Handpump	Тар	Reservoir/other
	Water Source:	Households (multiple correct)	4	4	20	0
		%	20.00	20.00	100.00	0.00

- Families who use mosquito net (%): 20(100.00).
- Total mosquito nets in the village: 47
- In village total 54 Khat/Baaj are available and per family average is 3.
- Households who own Gotha/Cattle shed

Total	Inside	Outside
20	0	20

Ration	Card	holders
Yellow	20	
Orange	0	
White	0	

0(0.00%) families have Ayushyaman Bharat and

0(0.00%) families have Mahatma Phule scheme card.

• Cooking Fuel

Fuel type Challah/Coal		LPG/Electric	
Families	20	4	
%	100.00	20.00	

(multiple correct)

Livestock

There are total of 113 livestock in Village. (Cow, Buffalo, Chicken, dog, etc)

In Village 0 (0.00%) families don't have single livestock.

Number of families who	As per wealth index in village there are
own following assets	7 (35.00%) (Low/Poorest)
Two-wheeler 18	9 (45.00%) (Second/Poor)
Television 0	4 (20.00%) (Middle/Medium)
Mobile 9	0 (0.00%) (Fourth/Richer)
Fridge 0	0 (0.00%) (Highest/Richest)
	Families.



AROGYA SWARAJ

People's Health in

People's Hand

Households with mobile phone: 0

Village Name: Ambezari (147) Total Families: 44

• Census 2024

Village Population			Under Fi	ive Child	
Total	tal Male Female Sex-ratio		Total	Sex-ratio	
324	167	157	940	44	833

Age group	0 to 5	5 to 14	15 to 45	45 to 60	Above 60
No. of individuals	44	81	161	30	8

•	Population	above	14(%):	199(61.42)	Married	(%)	127(63.8	2)
		Unmar	ried(%)	61(30.65)				

- Family Planning Operations 15 (10.87%)
- Literacy rate (%): 77.42
 Literacy in Male (%): 85.31
 Literacy in Females (%): 69.12
- In Village 44(100.00%) family's main occupation is farming and 0(0.00%) families having no land or zero agricultural land.

Religion	Hindu	Muslim	Baudh	Other
Families	44	0	0	0
%	100.00	0.00	0.00	0.00

Total families own toilet: 4(9.09%)

Families who use toilet: 2(4.55%)

Education	Male	Female
1 to 4	22	26
5 to 7	20	15
8 to 10	61	40
11 to 12	14	13
Above 12	5	0
Illiterate	21	42
Total	143	136

	<u>Caste</u>
ST-N	NT: 43 (97.73%)
SC:	0 (0.00%)
OBC	C: 1 (2.27%)
Othe	er: 0 (0.00%)

• 42(95.45%) households have electricity.

•	Drinking		Well	Handpump	Тар	Reservoir/other
	Water Source:	Households (multiple correct)	0	15	38	4
		%	0.00	34.09	86.36	9.09

- Families who use mosquito net (%): 44(100.00).
- Total mosquito nets in the village: 101
- In village total 181 Khat/Baaj are available and per family average is 4.
- Households who own Gotha/Cattle shed

Total	Inside	Outside
35	1	34

Ration Card	holders
Yellow 39	
Orange 0	
White 0	

15(34.09%) families have Ayushyaman Bharat and

0(0.00%) families have Mahatma Phule scheme card.

• Cooking Fuel

Fuel type	Challah/Coal	LPG/Electric
Families	44	7
%	100.00	15.91

(multiple correct)

Livestock

There are total of 216 livestock in Village. (Cow, Buffalo, Chicken, dog, etc)

In Village 0 (0.00%) families don't have single livestock.

Number of families who	As per wealth index in village there are
own following assets	16 (36.36%) (Low/Poorest)
Two-wheeler 25	14 (31.82%) (Second/Poor)
Television 5	8 (18.18%) (Middle/Medium)
Mobile 33	3 (6.82%) (Fourth/Richer)
Fridge 3	3 (6.82%) (Highest/Richest)
	Families.



AROGYA SWARAJ

People's Health in

People's Hand

Households with mobile phone: 67

Village Name: Belgav (148) Total Families: 100

• Census 2024

Village Population				Under F	ive Child
Total	Male	Female	Total	Sex-ratio	
462	232	230	991	30	765

Age group	0 to 5	5 to 14	15 to 45	45 to 60	Above 60
No. of individuals	30	67	233	76	56

•	Population	above	14(%):	365(79.00)	Married	(%)	246(67.	40)
		Unmar	ried(%)	90(24.66)			_	

- Family Planning Operations 147 (53.45%)
- Literacy rate (%): 84.65
 Literacy in Male (%): 92.96
 Literacy in Females (%): 76.50
- In Village 90(90.00%) family's main occupation is farming and 9(9.00%) families having no land or zero agricultural land.

Religion	Hindu	Muslim	Baudh	Other
Families	100	0	0	0
%	100.00	0.00	0.00	0.00

Total families own toilet: 55(55.00%)

Families who use toilet: 54(54.00%)

Education	Male	Female
1 to 4	42	41
5 to 7	22	30
8 to 10	63	49
11 to 12	38	32
Above 12	33	14
Illiterate	15	51
Total	213	217

ſ	Caste
	ST-NT: 97 (97.00%)
	SC: 0 (0.00%)
	OBC: 3 (3.00%)
	Other: 0 (0.00%)

• 95(95.00%) households have electricity.

Water Source:Households (multiple correct)5810750	• Drinking		Well	Handpump	Тар	Reservoir/other
	Water Source:	Households (multiple correct)	58	10	75	0
% 58.00 10.00 75.00 0.00		%	58.00	10.00	75.00	0.00

- Families who use mosquito net (%): 67(67.00).
- Total mosquito nets in the village: 171
- In village total 327 Khat/Baaj are available and per family average is 3.
- Households who own Gotha/Cattle shed

Total	Inside	Outside
72	37	35

Ration Card	holders
Yellow 64	
Orange 29	
White 2	

81(81.00%) families have Ayushyaman Bharat and

1(1.00%) families have Mahatma Phule scheme card.

• Cooking Fuel

Fuel type	Challah/Coal	LPG/Electric
Families	99	35
%	99.00	35.00

(multiple correct)

Livestock

There are total of 237 livestock in Village. (Cow, Buffalo, Chicken, dog, etc)

In Village 5 (5.00%) families don't have single livestock.

Number of families who	As per wealth index in village there are
own following assets	10 (10.00%) (Low/Poorest)
Two-wheeler 52	16 (16.00%) (Second/Poor)
Television 38	28 (28.00%) (Middle/Medium)
Mobile 83	29 (29.00%) (Fourth/Richer)
Fridge 7	17 (17.00%) (Highest/Richest)
Ŭ	Families.



AROGYA SWARAJ

People's Health in

Households with mobile phone: 22

People's Hand

Village Name: Ampayli (149) Total Families: 42

• Census 2024

	Village	Under Fi	ive Child		
Total	Male	Female	Sex-ratio	Total	Sex-ratio
192	84	108	1286	15	2000

Age group	0 to 5	5 to 14	15 to 45	45 to 60	Above 60
No. of individuals	15	54	91	14	18

•	Population	above	14(%):	123(64.06)	Married	(%)	85(69.	.11)
		Unmai	ried(%)	25(20.33)				

- Family Planning Operations 22 (22.45%)
- Literacy rate (%): 79.55
 Literacy in Male (%): 86.08
 Literacy in Females (%): 74.23
- In Village 32(76.19%) family's main occupation is farming and 9(21.43%) families having no land or zero agricultural land.

Religion	Hindu	Muslim	Baudh	Other
Families	42	0	0	0
%	100.00	0.00	0.00	0.00

Total families own toilet: 13(30.95%)

Families who use toilet: 6(14.29%)

Education	Male	Female
1 to 4	23	25
5 to 7	17	12
8 to 10	17	26
11 to 12	8	7
Above 12	3	2
Illiterate	11	25
Total	79	97

Caste
ST-NT: 42 (100.00%)
SC: 0 (0.00%) OBC: 0 (0.00%)
OBC: 0 (0.00%)
Other: 0 (0.00%)

^{• 24(57.14%)} households have electricity.

•	Drinking		Well	Handpump	Тар	Reservoir/other
,	Water Source:	Households (multiple correct)	14	6	29	1
		%	33.33	14.29	69.05	2.38

- Families who use mosquito net (%): 22(52.38).
- Total mosquito nets in the village: 41
- In village total 117 Khat/Baaj are available and per family average is 3.
- Households who own Gotha/Cattle shed

Total	Inside	Outside
32	16	16

Ration Card	holders
Yellow 41	
Orange 1	
White 0	

20(47.62%) families have Ayushyaman Bharat and

0(0.00%) families have Mahatma Phule scheme card.

• Cooking Fuel

Fuel type	Challah/Coal	LPG/Electric
Families	42	5
%	100.00	11.90

Livestock

There are total of 122 livestock in Village. (Cow, Buffalo, Chicken, dog, etc)

In Village 2 (4.76%) families don't have single livestock.

Number of families who	As per wealth index in village there are
own following assets	9 (21.43%) (Low/Poorest)
Two-wheeler 16	14 (33.33%) (Second/Poor)
Television 8	11 (26.19%) (Middle/Medium)
Mobile 28	6 (14.29%) (Fourth/Richer)
Fridge 2	2 (4.76%) (Highest/Richest)
	Families.



AROGYA SWARAJ

People's Health in

People's Hand

Village Name: Umalpal (150) Total Families: 60

• Census 2024

Village Population				Under F	ive Child
Total Male Female Sex-ratio		Total	Sex-ratio		
278	145	133	917	30	875

Age group	0 to 5	5 to 14	15 to 45	45 to 60	Above 60
No. of individuals	30	36	152	35	25

•	Population	above	14(%):	212(76.26)	Married	(%)	125(58.96))
		Unmar	ried(%)	67(31.60)				

- Family Planning Operations 36 (24.83%)
- Literacy rate (%): 75.40
 Literacy in Male (%): 81.40
 Literacy in Females (%): 68.91
- In Village 59(98.33%) family's main occupation is farming and 0(0.00%) families having no land or zero agricultural land.

Total families own toilet: 24(40.00%)

Families who use toilet: 23(38.33%)

Religion	Hindu	Muslim	Baudh	Other
Families	60	0	0	0
%	100.00	0.00	0.00	0.00

ST-NT:	60 (100.00%)
SC: (0.00%)
OBC:	0 (0.00%)
Other:	0 (0.00%)

• 46(76.67%) households have electricity.

•	Drinking		Well	Handpump	Тар	Reservoir/other
	Water Source:	Households (multiple correct)	0	0	59	1
		%	0.00	0.00	98.33	1.67

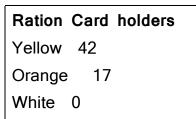
Households with mobile phone: 44

Education	Male	Female
1 to 4	18	16
5 to 7	15	14
8 to 10	44	35
11 to 12	22	13
Above 12	6	4
Illiterate	24	37
Total	129	119

Caste

- Families who use mosquito net (%): 54(90.00).
- Total mosquito nets in the village: 134
- In village total 191 Khat/Baaj are available and per family average is 3.
- Households who own Gotha/Cattle shed

Total	Inside	Outside
46	0	46



57(95.00%) families have Ayushyaman Bharat and

0(0.00%) families have Mahatma Phule scheme card.

• Cooking Fuel

Fuel type Challah/Coal		LPG/Electric
Families	59	4
%	98.33	6.67

(multiple correct)

Livestock

There are total of 146 livestock in Village. (Cow, Buffalo, Chicken, dog, etc)

In Village 7 (11.67%) families don't have single livestock.

Number of families who	As per wealth index in village there are
own following assets	18 (30.00%) (Low/Poorest)
Two-wheeler 9	26 (43.33%) (Second/Poor)
Television 3	14 (23.33%) (Middle/Medium)
Mobile 39	2 (3.33%) (Fourth/Richer)
Fridge 0	0 (0.00%) (Highest/Richest)
Ŭ	Families.



AROGYA SWARAJ

People's Health in

People's Hand

Village Name: Kulbhatti (151) Total Families: 209

• Census 2024

	Village Population				ive Child
Total	Male	Female	Sex-ratio	Total	Sex-ratio
1176	615	561	912	106	1120

Age group	0 to 5	5 to 14	15 to 45	45 to 60	Above 60
No. of individuals	106	199	593	160	118

- Family Planning Operations 138 (22.37%) ٠
- Literacy rate (%): 78.15 Literacy in Male (%): 84.62 Literacy in Females (%): 70.97
- In Village 130(62.20%) family's main occupation is farming and 80(38.28%) families having no land or zero agricultural land.

Religion	Hindu	Muslim	Baudh	Other
Families	188	0	21	0
%	89.95	0.00	10.05	0.00

Total families own toilet: 103(49.28%)

Families who use toilet: 99(47.37%)

Above 12		36	23
Illiterate		86	146
Total		559	503
		<u>Caste</u>	
	ST-NT: 186 (89.00%)		
	SC: 21	(10.05%)	

OBC:	0 (0.00%)
Other:	2 (0.96%)

• 183(87.56%) households have electricity.

•	Drinking		Well	Handpump	Тар	Reservoir/other
	Water Source:	Households (multiple correct)	24	69	123	0
		%	11.48	33.01	58.85	0.00

Households with mobile phone: 158

Female

77

73

129

55

Male

113

95

164

65

1 to 4

5 to 7

8 to 10

11 to 12

- Families who use mosquito net (%): 171(81.82).
- Total mosquito nets in the village: 393
- In village total 607 Khat/Baaj are available and per family average is 3.
- Households who own Gotha/Cattle shed

Total	Inside	Outside
111	12	99

Ration Card	holders
Yellow 126	
Orange 74	
White 3	

156(74.64%) families have Ayushyaman Bharat and

0(0.00%) families have Mahatma Phule scheme card.

• Cooking Fuel

	-
(multiple	correct)

Fuel type	Challah/Coal	LPG/Electric
Families	202	34
%	96.65	16.27

Livestock

There are total of 486 livestock in Village. (Cow, Buffalo, Chicken, dog, etc)

In Village 22 (10.53%) families don't have single livestock.

Number of families who	As per wealth index in village there are
own following assets	59 (28.23%) (Low/Poorest)
Two-wheeler 75	52 (24.88%) (Second/Poor)
Television 53	42 (20.10%) (Middle/Medium)
Mobile 193	30 (14.35%) (Fourth/Richer)
Fridge 18	26 (12.44%) (Highest/Richest)
Ŭ	Families.



AROGYA SWARAJ

People's Health in

People's Hand

Village Name: Sawargaon (152) Total Families: 141

• Census 2024

	Village	Under F	ive Child		
Total Male Fe		Female	Sex-ratio	Total	Sex-ratio
673	340	333	979	45	1143

Age group	0 to 5	5 to 14	15 to 45	45 to 60	Above 60
No. of individuals	45	105	362	94	67

•	Population	above	14(%):	523(77.71)	Married	(%)	297(56	.79)
		Unmar	ried(%)	163(31.17)				

- Family Planning Operations 154 (42.78%)
- Literacy rate (%): 75.84
 Literacy in Male (%): 83.96
 Literacy in Females (%): 67.43
- In Village 109(77.30%) family's main occupation is farming and 27(19.15%) families having no land or zero agricultural land.

Religion	Hindu	Muslim	Baudh	Other
Families	140	0	1	0
%	99.29	0.00	0.71	0.00

<u>Caste</u>						
ST-NT: 129 (91.49%)						
SC: 2 (1.42%)						
OBC: 5 (3.55%)						
Other: 5 (3.55%)						

Total families own toilet: 77(54.61%)

Families who use toilet: 67(47.52%)

• 139(98.58%) households have electricity.

Total

•	Drinking		Well	Handpump	Тар	Reservoir/other
,	Water Source:	Households (multiple correct)	53	92	7	0
		%	37.59	65.25	4.96	0.00

Households with mobile phone: 98

.79) tion Male Fem 51 23

Education Female 1 to 4 51 23 5 to 7 39 32 8 to 10 101 67 11 to 12 47 59 Above 12 24 31 Illiterate 51 100

318

307

- Families who use mosquito net (%): 63(44.68).
- Total mosquito nets in the village: 151
- In village total 344 Khat/Baaj are available and per family average is 3.
- Households who own Gotha/Cattle shed

Total	Inside	Outside
52	8	44

Ration Card ho	lders
Yellow 85	
Orange 43	
White 0	

62(43.97%) families have Ayushyaman Bharat and

0(0.00%) families have Mahatma Phule scheme card.

• Cooking Fuel

	-	
(multiple	correct)

Fuel type	Challah/Coal	LPG/Electric
Families	134	49
%	95.04	34.75

Livestock

There are total of 197 livestock in Village. (Cow, Buffalo, Chicken, dog, etc)

In Village 44 (31.21%) families don't have single livestock.

Number of families who	As per wealth index in village there are
own following assets	31 (21.99%) (Low/Poorest)
Two-wheeler 61	36 (25.53%) (Second/Poor)
Television 50	26 (18.44%) (Middle/Medium)
Mobile 111	29 (20.57%) (Fourth/Richer)
Fridge 8	19 (13.48%) (Highest/Richest)
	Families.



AROGYA SWARAJ

People's Health in

Households with mobile phone: 114

People's Hand

Village Name: Kosmi No.1 (153) Total Families: 134

• Census 2024

Village Population			Under F	ive Child	
Total	Male	Female	Sex-ratio	Total	Sex-ratio
756	400	356	890	70	795

Age group	0 to 5	5 to 14	15 to 45	45 to 60	Above 60
No. of individuals	70	113	395	97	81

•	Population	above	14(%):	573(75.79)	Married	(%)	320(55.8	5)
		Unmar	ried(%)	193(33.68)			_	

- Family Planning Operations 43 (11.32%)
- <u>Literacy rate (%):</u> 80.09
 Literacy in Male (%): 91.39
 Literacy in Females (%): 67.49
- In Village 119(88.81%) family's main occupation is farming and 15(11.19%) families having no land or zero agricultural land.

Religion	Hindu	Muslim	Baudh	Other
Families	122	0	12	0
%	91.04	0.00	8.96	0.00

Total families own toilet: 105(78.36%)

Families who use toilet: 61(45.52%)

<u>Caste</u>					
ST-NT: 117 (87.31%)					
SC: 12 (8.96%)					
OBC: 5 (3.73%)					
Other: 0 (0.00%)					

• 28(20.90%) households have electricity.

Above 12

Illiterate

Total

•	Drinking		Well	Handpump	Тар	Reservoir/other
	Water Source:	Households (multiple correct)	70	49	112	0
		%	52.24	36.57	83.58	0.00

320(55.85)							
Education	Male	Female					
1 to 4	91	48					
5 to 7	54	41					
8 to 10	102	71					
11 to 12	52	41					

30

31

360

17

105

323

- Families who use mosquito net (%): 21(15.67).
- Total mosquito nets in the village: 31
- In village total 401 Khat/Baaj are available and per family average is 3.
- Households who own Gotha/Cattle shed

Total	Inside	Outside
90	8	82

Ration Card	holders
Yellow 82	
Orange 41	
White 0	

55(41.04%) families have Ayushyaman Bharat and

0(0.00%) families have Mahatma Phule scheme card.

• Cooking Fuel

Fuel type	Challah/Coal	LPG/Electric
Families	133	22
%	99.25	16.42

(multiple correct)

Livestock

There are total of 401 livestock in Village. (Cow, Buffalo, Chicken, dog, etc)

In Village 11 (8.21%) families don't have single livestock.

Number of families who	As per wealth index in village there are
own following assets	61 (45.52%) (Low/Poorest)
Two-wheeler 53	42 (31.34%) (Second/Poor)
Television 18	15 (11.19%) (Middle/Medium)
Mobile 113	11 (8.21%) (Fourth/Richer)
Fridge 3	5 (3.73%) (Highest/Richest)
	Families.



AROGYA SWARAJ

People's Health in

People's Hand

Village Name: Katezhari (154) Total Families: 83

• Census 2024

	Village	Under F	ive Child		
Total	Male	Female	Sex-ratio	Total	Sex-ratio
483	239	244	1021	45	800

Age group	0 to 5	5 to 14	15 to 45	45 to 60	Above 60
No. of individuals	45	73	286	44	35

•	Population	above	14(%):	365(75.57)	Married	(%)	205(56.16)
		Unmar	ried(%)	127(34.79)			—	_

- Family Planning Operations 25 (10.50%)
- <u>Literacy rate (%):</u> 81.29
 Literacy in Male (%): 89.10
 Literacy in Females (%): 73.87
- In Village 63(75.90%) family's main occupation is farming and 16(19.28%) families having no land or zero agricultural land.

Total families own toilet: 18(21.69%)

Families who use toilet: 11(13.25%)

land of zero agricultural land.					
Religion	Hindu	Muslim	Baudh	Other	
Families	77	0	6	0	
%	92.77	0.00	7.23	0.00	

<u>Caste</u>		
ST-NT: 67 (80.72%)		
SC: 6 (7.23%)		
OBC: 10 (12.05%)		
Other: 0 (0.00%)		

• 39(46.99%) households have electricity.

Water Source: Households	
Water Source: Households 0 8 82 (multiple correct) 0 0 0 0	0
% 0.00 9.64 98.80	0.00

Households with mobile phone: 46

Education Male Female 1 to 4 46 50 5 to 7 27 28 8 to 10 69 45 11 to 12 31 38 Above 12 8 10 Illiterate 23 58 Total 222 211

- Families who use mosquito net (%): 17(20.48). ٠
- Total mosquito nets in the village: 34
- In village total 233 Khat/Baaj are available and per family average is 3. ٠
- Households who own Gotha/Cattle shed ٠

Total	Inside	Outside
57	0	57

Ration Card	holders
Yellow 61	
Orange 0	
White 0	

28(33.73%) families have Ayushyaman Bharat and

0(0.00%) families have Mahatma Phule scheme card.

Cooking Fuel •

	Fuel type	Challah/Coal	LPG/Electric
Families		82	4
	%	98.80	4.82

(multiple correct)

Livestock

There are total of 244 livestock in Village. (Cow, Buffalo, Chicken, dog, etc)

In Village 5 (6.02%) families don't have single livestock.

Number of families who	As per wealth index in village there are
own following assets	58 (69.88%) (Low/Poorest)
Two-wheeler 45	13 (15.66%) (Second/Poor)
Television 12	8 (9.64%) (Middle/Medium)
Mobile 51	2 (2.41%) (Fourth/Richer)
Fridge 2	2 (2.41%) (Highest/Richest)
	Families.



AROGYA SWARAJ

People's Health in

People's Hand

Village Name: Pannemara (155) Total Families: 266

• Census 2024

	Village	Under F	ive Child		
Total	Male	Female	Sex-ratio	Total	Sex-ratio
1328	679	649	956	108	964

Age group	0 to 5	5 to 14	15 to 45	45 to 60	Above 60
No. of individuals	108	236	678	183	123

•	Population	above	14(%):	984(74.10)	Married	(%)	617(62.70)
		Unmar	ried(%)	276(28.05)		

- Family Planning Operations 204 (28.81%)
- Literacy rate (%): 77.85
 Literacy in Male (%): 87.00
 Literacy in Females (%): 68.29
- In Village 187(70.30%) family's main occupation is farming and 78(29.32%) families having no land or zero agricultural land.

Religion	Hindu	Muslim	Baudh	Other
Families	266	0	0	0
%	100.00	0.00	0.00	0.00

	<u>Caste</u>				
S	T-NT: 261 (98.12%)				
S	C: 3 (1.13%)				
0	BC: 1 (0.38%)				
0	ther: 1 (0.38%)				

Total families own toilet: 39(14.66%)

Families who use toilet: 17(6.39%)

• 159(59.77%) households have electricity.

• Drin	king		Well	Handpump	Тар	Reservoir/other
Wat	er Source:	Households (multiple correct)	173	33	90	13
		%	65.04	12.41	33.83	4.89

Households with mobile phone: 196

Male Fem

Education	Male	Female
1 to 4	136	87
5 to 7	102	92
8 to 10	169	142
11 to 12	92	58
Above 12	43	28
Illiterate	81	189
Total	623	596

- Families who use mosquito net (%): 153(57.52).
- Total mosquito nets in the village: 383
- In village total 771 Khat/Baaj are available and per family average is 3.
- Households who own Gotha/Cattle shed

Total	Inside	Outside
170	39	131

Ration Card	holders
Yellow 147	
Orange 58	
White 0	

137(51.50%) families have Ayushyaman Bharat and

0(0.00%) families have Mahatma Phule scheme card.

• Cooking Fuel

	Fuel type Challah/Coa		LPG/Electric
	Families	262	50
% 98.50		98.50	18.80

(multiple correct)

Livestock

There are total of 814 livestock in Village. (Cow, Buffalo, Chicken, dog, etc)

In Village 25 (9.40%) families don't have single livestock.

Number of families who	As per wealth index in village there are
own following assets	112 (42.11%) (Low/Poorest)
Two-wheeler 112	56 (21.05%) (Second/Poor)
Television 73	46 (17.29%) (Middle/Medium)
Mobile 219	39 (14.66%) (Fourth/Richer)
Fridge 8	13 (4.89%) (Highest/Richest)
	Families.



AROGYA SWARAJ

People's Health in

People's Hand

Village Name: Khambala (156) Total Families: 202

• Census 2024

Village Population			Under Fi	ive Child	
Total	Male	Female	Sex-ratio	Total	Sex-ratio
819	428	391	914	50	667

Age group	0 to 5	5 to 14	15 to 45	45 to 60	Above 60
No. of individuals	50	119	422	115	113

		Unmar	ried(%)	161(24.77)			Education	
			• 1/0/)	404/04 77)				
•	Population	above	14(%):	650(79.37)	Married	(%)	437(67.23))

- Family Planning Operations 182 (37.22%) ٠
- Literacy rate (%): 83.81 Literacy in Male (%): 91.71 Literacy in Females (%): 75.27
- In Village 173(85.64%) family's main occupation is farming and 28(13.86%) families having no land or zero agricultural land.

Religion	Hindu	Muslim	Baudh	Other
Families	201	1	0	0
%	99.50	0.50	0.00	0.00

Total families own toilet: 117(57.92%)

Families who use toilet: 112(55.45%)

1 to 4	92	47
5 to 7	49	42
8 to 10	97	101
11 to 12	86	62
Above 12	41	25
Illiterate	33	91
Total	398	368
		-

Male

Caste		
ST-NT: 85 (42.08%)		
SC: 6 (2.97%)		
OBC: 109 (53.96%)		
Other: 2 (0.99%)		

• 193(95.54%) households have electricity.

Drinking		Well	Handpump	Тар	Reservoir/other
	useholds	59	149	1	0
	%	29.21	73.76	0.50	0.00

Households with mobile phone: 166

Female

- Families who use mosquito net (%): 99(49.01).
- Total mosquito nets in the village: 198
- In village total 585 Khat/Baaj are available and per family average is 3.
- Households who own Gotha/Cattle shed

Total	Inside	Outside
83	1	82

Ration Card holders	
Yellow 143	
Orange 49	
White 1	

182(90.10%) families have Ayushyaman Bharat and

0(0.00%) families have Mahatma Phule scheme card.

• Cooking Fuel

Fuel type	Challah/Coal	LPG/Electric
Families	192	164
%	95.05	81.19

(multiple correct)

Livestock

There are total of 244 livestock in Village. (Cow, Buffalo, Chicken, dog, etc)

In Village 73 (36.14%) families don't have single livestock.

Number of families who	As per wealth index in village there are
own following assets	6 (2.97%) (Low/Poorest)
Two-wheeler 94	17 (8.42%) (Second/Poor)
Television 102	38 (18.81%) (Middle/Medium)
Mobile 187	78 (38.61%) (Fourth/Richer)
Fridge 15	63 (31.19%) (Highest/Richest)
	Families.



AROGYA SWARAJ

People's Health in

People's Hand

Households with mobile phone: 13

Village Name: Gotatola (157) Total Families: 25

• Census 2024

Village Population			Under F	ive Child	
Total	Total Male Female Sex-ratio		Total	Sex-ratio	
110	58	52	897	13	1167

Age group	0 to 5	5 to 14	15 to 45	45 to 60	Above 60
No. of individuals	13	27	55	7	8

- Population above 14(%): 70(63.64) Married (%) 42(60.00)
 Unmarried(%) 20(28.57)
- Family Planning Operations 5 (10.00%)
- Literacy rate (%): 86.46
 Literacy in Male (%): 90.20
 Literacy in Females (%): 82.22
- In Village 8(32.00%) family's main occupation is farming and 17(68.00%) families having no land or zero agricultural land.

Religion	Hindu	Muslim	Baudh	Other
Families	24	0	0	1
%	96.00	0.00	0.00	4.00

Total families own toilet: 6(24.00%)

Families who use toilet: 4(16.00%)

Education	Male	Female
1 to 4	15	12
5 to 7	7	6
8 to 10	18	17
11 to 12	5	2
Above 12	1	0
Illiterate	5	8
Total	51	45

Caste	
ST-NT: 24 (96.00%)	
SC: 0 (0.00%)	
OBC: 1 (4.00%)	
Other: 0 (0.00%)	

• 25(100.00%) households have electricity.

•	Drinking		Well	Handpump	Тар	Reservoir/other
	Water Source:	Households (multiple correct)	0	0	25	0
		%	0.00	0.00	100.00	0.00
		,0	0.00	0.00	100.00	0.00

- Families who use mosquito net (%): 16(64.00).
- Total mosquito nets in the village: 41
- In village total 66 Khat/Baaj are available and per family average is 3.
- Households who own Gotha/Cattle shed

Total	Inside	Outside
9	0	9

Ration Card	holders
Yellow 9	
Orange 5	
White 0	

10(40.00%) families have Ayushyaman Bharat and

0(0.00%) families have Mahatma Phule scheme card.

• Cooking Fuel

(multiple correct)

Fuel type	Challah/Coal	LPG/Electric	
Families	25	1	
%	100.00	4.00	

Livestock

There are total of 54 livestock in Village. (Cow, Buffalo, Chicken, dog, etc)

In Village 9 (36.00%) families don't have single livestock.

Number of families who	As per wealth index in village there are
own following assets	17 (68.00%) (Low/Poorest)
Two-wheeler 15	6 (24.00%) (Second/Poor)
Television 3	1 (4.00%) (Middle/Medium)
Mobile 13	1 (4.00%) (Fourth/Richer)
Fridge 0	0 (0.00%) (Highest/Richest)
	Families.



AROGYA SWARAJ

People's Health in

People's Hand

Households with mobile phone: 65

Village Name: Bodhanakheda (158) Total Families: 81

• Census 2024

Village Population			Under F	ive Child	
Total	Male Female Sex-ratio		Total	Sex-ratio	
408	197	211	1071	47	1350

Age group	0 to 5	5 to 14	15 to 45	45 to 60	Above 60
No. of individuals	47	74	205	55	27

•	Population	above	14(%):	287(70.34)	Married	(%)	197(68.	64)
		Unmar	ried(%)	70(24.39)			_	

- Family Planning Operations 48 (22.12%)
- <u>Literacy rate (%):</u> 79.22
 Literacy in Male (%): 86.44
 Literacy in Females (%): 72.28
- In Village 67(82.72%) family's main occupation is farming and 14(17.28%) families having no land or zero agricultural land.

Religion	Hindu	Muslim	Baudh	Other
Families	81	0	0	0
%	100.00	0.00	0.00	0.00

Total families own toilet: 13(16.05%)

Families who use toilet: 5(6.17%)

Education	Male	Female
1 to 4	39	34
5 to 7	35	29
8 to 10	57	47
11 to 12	13	18
Above 12	9	5
Illiterate	24	51
Total	177	184

Caste	
ST-NT: 76 (93.83%)	
SC: 0 (0.00%)	
OBC: 5 (6.17%)	
Other: 0 (0.00%)	

• 79(97.53%) households have electricity.

• Drinking	J		Well	Handpump	Тар	Reservoir/other
Water S	Source:	Households (multiple correct)	7	17	57	1
		%	8.64	20.99	70.37	1.23

- Families who use mosquito net (%): 51(62.96).
- Total mosquito nets in the village: 81
- In village total 191 Khat/Baaj are available and per family average is 2.
- Households who own Gotha/Cattle shed

Total	Inside	Outside
60	0	60

Ration Card	holders
Yellow 48	
Orange 24	
White 0	

62(76.54%) families have Ayushyaman Bharat and

0(0.00%) families have Mahatma Phule scheme card.

• Cooking Fuel

Fuel type	Challah/Coal	LPG/Electric
Families	81	3
%	100.00	3.70

(multiple correct)

Livestock

There are total of 180 livestock in Village. (Cow, Buffalo, Chicken, dog, etc)

In Village 7 (8.64%) families don't have single livestock.

Number of families who	As per wealth index in village there are
own following assets	32 (39.51%) (Low/Poorest)
Two-wheeler 37	26 (32.10%) (Second/Poor)
Television 11	9 (11.11%) (Middle/Medium)
Mobile 74	14 (17.28%) (Fourth/Richer)
Fridge 1	0 (0.00%) (Highest/Richest)
	Families.



AROGYA SWARAJ

People's Health in

People's Hand

Village Name: Hirange (159) Total Families: 66

• Census 2024

	Village	Under Fi	ive Child		
Total	Male	Female	Total	Sex-ratio	
357	168	189	1125	33	1538

Age group	0 to 5	5 to 14	15 to 45	45 to 60	Above 60
No. of individuals	33	52	173	60	39

•	Population	above	14(%):	272(76.19)	Married	(%)	152(55.8	38)
		Unmar	ried(%)	92(33.82)			_	

- Family Planning Operations 40 (22.22%)
- <u>Literacy rate (%):</u> 79.63
 Literacy in Male (%): 85.16
 Literacy in Females (%): 74.56
- In Village 30(45.45%) family's main occupation is farming and 35(53.03%) families having no land or zero agricultural land.

Religion	Hindu	Muslim	Baudh	Other
Families	61	0	0	5
%	92.42	0.00	0.00	7.58

Total families own toilet: 42(63.64%)

Families who use toilet: 41(62.12%)

<u>Caste</u>
ST-NT: 58 (87.88%)
SC: 0 (0.00%)
OBC: 7 (10.61%)
Other: 1 (1.52%)

• 43(65.15%) households have electricity.

•	Drinking		Well	Handpump	Тар	Reservoir/other
	Water Source:	Households (multiple correct)	2	35	34	0
		%	3.03	53.03	51.52	0.00

Households with mobile phone: 54

Education Male Female 1 to 4 28 32 5 to 7 22 22 8 to 10 38 41 11 to 12 17 37 Above 12 7 14 Illiterate 23 43 Total 169 155

- Families who use mosquito net (%): 51(77.27).
- Total mosquito nets in the village: 132
- In village total 211 Khat/Baaj are available and per family average is 3.
- Households who own Gotha/Cattle shed

Total	Inside	Outside
45	0	45

Ration Card holders
Yellow 54
Orange 12
White 0

31(46.97%) families have Ayushyaman Bharat and

0(0.00%) families have Mahatma Phule scheme card.

• Cooking Fuel

Fuel type	Challah/Coal	LPG/Electric
Families	64	19
%	96.97	28.79

(multiple correct)

Livestock

There are total of 192 livestock in Village. (Cow, Buffalo, Chicken, dog, etc)

In Village 3 (4.55%) families don't have single livestock.

Number of families who	As per wealth index in village there are
own following assets	17 (25.76%) (Low/Poorest)
Two-wheeler 43	19 (28.79%) (Second/Poor)
Television 25	12 (18.18%) (Middle/Medium)
Mobile 56	13 (19.70%) (Fourth/Richer)
Fridge 3	5 (7.58%) (Highest/Richest)
	Families.



AROGYA SWARAJ

People's Health in

People's Hand

Households with mobile phone: 26

Village Name: Bandhur (160) Total Families: 35

• Census 2024

Village Population				Under F	ive Child
Total	Male	Female	Sex-ratio	Total	Sex-ratio
173	86	87	1012	7	750

Age group	0 to 5	5 to 14	15 to 45	45 to 60	Above 60
No. of individuals	7	47	82	23	14

•	Population	above	14(%):	119(68.79)	Married	(%)	69(57	.98)
		Unmai	rried(%)	41(34.45)				

- Family Planning Operations 18 (23.08%)
- Literacy rate (%): 78.18
 Literacy in Male (%): 84.15
 Literacy in Females (%): 72.29
- In Village 27(77.14%) family's main occupation is farming and 9(25.71%) families having no land or zero agricultural land.

Religion	Hindu	Muslim	Baudh	Other
Families	16	0	0	19
%	45.71	0.00	0.00	54.29

Total families own toilet: 17(48.57%)

Families who use toilet: 6(17.14%)

[
Education	Male	Female
1 to 4	21	13
5 to 7	13	17
8 to 10	23	22
11 to 12	10	7
Above 12	2	1
Illiterate	13	23
Total	82	83

	Caste
S	Γ-NT: 16 (45.71%)
S	C: 0 (0.00%)
O	C: 0 (0.00%) BC: 19 (54.29%)
O	ther: 0 (0.00%)

• 28(80.00%) households have electricity.

•	Drinking		Well	Handpump	Тар	Reservoir/other
	Water Source:	Households (multiple correct)	0	3	32	0
		%	0.00	8.57	91.43	0.00
						·

- Families who use mosquito net (%): 13(37.14).
- Total mosquito nets in the village: 26
- In village total 81 Khat/Baaj are available and per family average is 2.
- Households who own Gotha/Cattle shed

Total	Inside	Outside
13	5	8

Ration Card	holders
Yellow 29	
Orange 1	
White 0	

24(68.57%) families have Ayushyaman Bharat and

0(0.00%) families have Mahatma Phule scheme card.

• Cooking Fuel

Fuel type Challah/Coa		LPG/Electric		
Families	35	2		
%	100.00	5.71		

(multiple correct)

Livestock

There are total of 106 livestock in Village. (Cow, Buffalo, Chicken, dog, etc)

In Village 1 (2.86%) families don't have single livestock.

Number of families who	As per wealth index in village there are
own following assets	12 (34.29%) (Low/Poorest)
Two-wheeler 25	13 (37.14%) (Second/Poor)
Television 9	7 (20.00%) (Middle/Medium)
Mobile 28	3 (8.57%) (Fourth/Richer)
Fridge 0	0 (0.00%) (Highest/Richest)
	Families.



Village Name: Darachi (Sursundi) (161) Total Families: 29

AROGYA SWARAJ

People's Health in

People's Hand

Households with mobile phone: 0

• Census 2024

	Village	e Populatio	Under F	ive Child	
Total	Male	Female	Sex-ratio	Total	Sex-ratio
250	127	123	969	22	1750

Age group	0 to 5	5 to 14	15 to 45	45 to 60	Above 60
No. of individuals	22	66	137	17	8

•	Population	above	14(%):	162(64.80)	Married	(%)	109(67	7.28)
		Unmai	ried(%)	47(29.01)				_

- Family Planning Operations 0 (0.00%)
- Literacy rate (%): 71.93
 Literacy in Male (%): 75.63
 Literacy in Females (%): 67.89
- In Village 29(100.00%) family's main occupation is farming and 0(0.00%) families having no land or zero agricultural land.

Religion	Hindu	Muslim	Baudh	Other
Families	29	0	0	0
%	100.00	0.00	0.00	0.00

Total families own toilet: 12(41.38%)

Families who use toilet: 1(3.45%)

Education	Male	Female
1 to 4	23	20
5 to 7	14	16
8 to 10	45	35
11 to 12	6	3
Above 12	2	0
Illiterate	29	35
Total	119	109

	Caste			
S	Γ-NT: 29 (100.00%)			
S	C: 0 (0.00%)			
0	BC: 0 (0.00%)			
	ther: 0 (0.00%)			

• 16(55.17%) households have electricity.

• Drinking			Well	Handpump	Тар	Reservoir/other
Water So	urce:	Households (multiple correct)	3	4	28	0
		%	10.34	13.79	96.55	0.00

- Families who use mosquito net (%): 29(100.00).
- Total mosquito nets in the village: 87
- In village total 126 Khat/Baaj are available and per family average is 4.
- Households who own Gotha/Cattle shed

Total	Inside	Outside
27	0	27

Ration Ca	ard	holders
Yellow 2	6	
Orange	2	
White 0		

15(51.72%) families have Ayushyaman Bharat and

0(0.00%) families have Mahatma Phule scheme card.

• Cooking Fuel

Fuel type	Challah/Coal	LPG/Electric
Families	29	0
%	100.00	0.00

(multiple correct)

Livestock

There are total of 140 livestock in Village. (Cow, Buffalo, Chicken, dog, etc)

In Village 0 (0.00%) families don't have single livestock.

Number of families who	As per wealth index in village there are
own following assets	10 (34.48%) (Low/Poorest)
Two-wheeler 29	14 (48.28%) (Second/Poor)
Television 5	3 (10.34%) (Middle/Medium)
Mobile 13	2 (6.90%) (Fourth/Richer)
Fridge 0	0 (0.00%) (Highest/Richest)
Ĵ	Families.



AROGYA SWARAJ

People's Health in

People's Hand

Village Name: Ridwahi (162) Total Families: 61

• Census 2024

	Village	e Populatio	Under F	ive Child	
Total	Male	Female	Sex-ratio	Total	Sex-ratio
281	138	143	1036	19	1375

Age group	0 to 5	5 to 14	15 to 45	45 to 60	Above 60
No. of individuals	19	59	131	40	32

•	Population	above	14(%):	203(72.24)	Married	(%)	140(68.97)
		Unmar	ried(%)	42(20.69)			

- Family Planning Operations 36 (22.36%) ٠
- Literacy rate (%): 79.01 Literacy in Male (%): 85.38 Literacy in Females (%): 72.73
- In Village 61(100.00%) family's main occupation is farming and 1(1.64%) families having no land or zero agricultural land.

Religion	Hindu	Muslim	Baudh	Other
Families	55	0	6	0
%	90.16	0.00	9.84	0.00

Total families own toilet: 40(65.57%)

Families who use toilet: 37(60.66%)

<u>Caste</u>					
ST-NT: 53 (86.89%)					
SC: 6 (9.84%)					
OBC: 2 (3.28%)					
Other: 0 (0.00%)					

• 47(77.05%) households have electricity.

•	Drinking		Well	Handpump	Тар	Reservoir/other
	Water Source:	Households (multiple correct)	0	7	54	0
		%	0.00	11.48	88.52	0.00

Households with mobile phone: 44

Education	Male	Female
1 to 4	26	19
5 to 7	24	22
8 to 10	39	26
11 to 12	15	21
Above 12	7	8
Illiterate	19	36
Total	130	132

- Families who use mosquito net (%): 60(98.36).
- Total mosquito nets in the village: 144
- In village total 174 Khat/Baaj are available and per family average is 3.
- Households who own Gotha/Cattle shed

Total	Inside	Outside
42	1	41

Ration Card	holders				
Yellow 34					
Orange 26					
White 0					

61(100.00%) families have Ayushyaman Bharat and

0(0.00%) families have Mahatma Phule scheme card.

• Cooking Fuel

Fuel type	Challah/Coal	LPG/Electric
Families	60	1
%	98.36	1.64

(multiple correct)

Livestock

There are total of 119 livestock in Village. (Cow, Buffalo, Chicken, dog, etc)

In Village 3 (4.92%) families don't have single livestock.

Number of families who	As per wealth index in village there are
own following assets	9 (14.75%) (Low/Poorest)
Two-wheeler 25	24 (39.34%) (Second/Poor)
Television 13	25 (40.98%) (Middle/Medium)
Mobile 44	3 (4.92%) (Fourth/Richer)
Fridge 0	0 (0.00%) (Highest/Richest)
	Families.



AROGYA SWARAJ

People's Health in

Households with mobile phone: 18

People's Hand

Village Name: Dhavali (163) Total Families: 22

• Census 2024

	Village Population			Under F	ive Child
Total	Male	Female	Sex-ratio	Total	Sex-ratio
114	62	52	839	13	300

Age group	0 to 5	5 to 14	15 to 45	45 to 60	Above 60
No. of individuals	13	12	58	22	9

- Population above 14(%): 89(78.07) Married (%) 67(75.28)
 Unmarried(%) 20(22.47)
- Family Planning Operations 13 (18.84%)
- <u>Literacy rate (%):</u> 70.30
 Literacy in Male (%): 75.00
 Literacy in Females (%): 65.31
- In Village 16(72.73%) family's main occupation is farming and 6(27.27%) families having no land or zero agricultural land.

Religion	Hindu	Muslim	Baudh	Other
Families	21	1	0	0
%	95.45	4.55	0.00	0.00

Total far	nilies ow	n toilet:	10(45.45%)	

Families who use toilet: 7(31.82%)

Education	Male	Female
1 to 4	8	6
5 to 7	5	4
8 to 10	11	7
11 to 12	11	14
Above 12	4	1
Illiterate	13	17
Total	52	49

Caste
ST-NT: 20 (90.91%)
SC: 0 (0.00%)
OBC: 0 (0.00%)
Other: 2 (9.09%)

• 19(86.36%) households have electricity.

Water Source:Households (multiple correct)51780	• Drinking		Well	Handpump	Тар	Reservoir/other
	Water Source:		5	17	8	0
% 22.73 77.27 36.36 0.00		%	22.73	77.27	36.36	0.00

- Families who use mosquito net (%): 21(95.45).
- Total mosquito nets in the village: 54
- In village total 75 Khat/Baaj are available and per family average is 3.
- Households who own Gotha/Cattle shed

Total	Inside	Outside
15	2	13

Ration Card	holders
Yellow 7	
Orange 10	
White 0	

6(27.27%) families have Ayushyaman Bharat and

0(0.00%) families have Mahatma Phule scheme card.

• Cooking Fuel

Fuel type	Challah/Coal	LPG/Electric
Families	21	1
%	95.45	4.55

(multiple correct)

Livestock

There are total of 67 livestock in Village. (Cow, Buffalo, Chicken, dog, etc)

In Village 1 (4.55%) families don't have single livestock.

Number of families who	As per wealth index in village there are
own following assets	6 (27.27%) (Low/Poorest)
Two-wheeler 14	4 (18.18%) (Second/Poor)
Television 5	7 (31.82%) (Middle/Medium)
Mobile 17	4 (18.18%) (Fourth/Richer)
Fridge 1	1 (4.55%) (Highest/Richest)
	Families.



AROGYA SWARAJ

People's Health in

Households with mobile phone: 24

People's Hand

Village Name: Khedi (Mowad) (164) Total Families: 40

• Census 2024

	Village	Under F	ive Child		
Total	Male	Female	Sex-ratio	Total	Sex-ratio
202	98	104	1061	12	714

Age group	0 to 5	5 to 14	15 to 45	45 to 60	Above 60
No. of individuals	12	28	95	36	31

- Population above 14(%): 162(80.20) Married (%) 107(66.05)
 Unmarried(%) 36(22.22)
- Family Planning Operations 29 (23.02%)
- Literacy rate (%): 73.68
 Literacy in Male (%): 84.62
 Literacy in Females (%): 63.64
- In Village 27(67.50%) family's main occupation is farming and 13(32.50%) families having no land or zero agricultural land.

Religion	Hindu	Muslim	Baudh	Other
Families	39	0	1	0
%	97.50	0.00	2.50	0.00

Total families own toilet: 19(47.50%)

Families who use toilet: 10(25.00%)

Education	Male	Female
1 to 4	19	12
5 to 7	13	15
8 to 10	28	22
11 to 12	15	10
Above 12	2	4
Illiterate	14	36
Total	91	99

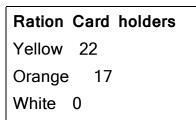
Caste
ST-NT: 39 (97.50%)
SC: 1 (2.50%)
OBC: 0 (0.00%)
Other: 0 (0.00%)

• 32(80.00%) households have electricity.

Water Source:Households (multiple correct)136180	other	Reservoir/oth	Тар	Handpump	Well		Drinking
(0	18	36	1	Households (multiple correct)	Water Source:
% 2.50 90.00 45.00 0.00		0.00	45.00	90.00	2.50	%	

- Families who use mosquito net (%): 38(95.00).
- Total mosquito nets in the village: 133
- In village total 163 Khat/Baaj are available and per family average is 4.
- Households who own Gotha/Cattle shed

Total	Inside	Outside
34	0	34



37(92.50%) families have Ayushyaman Bharat and

0(0.00%) families have Mahatma Phule scheme card.

• Cooking Fuel

Fuel type	Challah/Coal	LPG/Electric		
Families	40	29		
%	100.00	72.50		

(multiple correct)

Livestock

There are total of 127 livestock in Village. (Cow, Buffalo, Chicken, dog, etc)

In Village 1 (2.50%) families don't have single livestock.

Number of families who	As per wealth index in village there are
own following assets	9 (22.50%) (Low/Poorest)
Two-wheeler 18	4 (10.00%) (Second/Poor)
Television 13	9 (22.50%) (Middle/Medium)
Mobile 29	8 (20.00%) (Fourth/Richer)
Fridge 5	10 (25.00%) (Highest/Richest)
	Families.



AROGYA SWARAJ

People's Health in

Households with mobile phone: 62

People's Hand

Village Name: Chudiyal (165) Total Families: 81

• Census 2024

	Village	Under F	ive Child		
Total	Male	Female	Sex-ratio	Total	Sex-ratio
370	177	193	1090	16	1286

Age group	0 to 5	5 to 14	15 to 45	45 to 60	Above 60
No. of individuals	16	53	218	44	39

•	Population	above	14(%):	301(81.35)	Married	(%)	161(53.4	19)
		Unmar	ried(%)	114(37.87)			

- Family Planning Operations 40 (21.39%)
- Literacy rate (%): 78.92
 Literacy in Male (%): 86.47
 Literacy in Females (%): 71.82
- In Village 62(76.54%) family's main occupation is farming and 19(23.46%) families having no land or zero agricultural land.

Religion	Hindu	Muslim	Baudh	Other
Families	81	0	0	0
%	100.00	0.00	0.00	0.00

Total families own toilet: 46(56.79%)

Families who use toilet: 30(37.04%)

Education	Male	Female
1 to 4	25	12
5 to 7	21	30
8 to 10	69	49
11 to 12	23	26
Above 12	9	13
Illiterate	23	51
Total	170	181

Caste
ST-NT: 81 (100.00%)
SC: 0 (0.00%)
OBC: 0 (0.00%)
Other: 0 (0.00%)

• 57(70.37%) households have electricity.

Water Source:Households (multiple correct)3029420	•	Drinking		Well	Handpump	Тар	Reservoir/other
		Water Source:		30	29	42	0
% 37.04 35.80 51.85 0.00			%	37.04	35.80	51.85	0.00

- Families who use mosquito net (%): 55(67.90).
- Total mosquito nets in the village: 143
- In village total 288 Khat/Baaj are available and per family average is 4.
- Households who own Gotha/Cattle shed

Total	Inside	Outside
64	0	64

Ration Card	holders
Yellow 46	
Orange 23	
White 0	

67(82.72%) families have Ayushyaman Bharat and

0(0.00%) families have Mahatma Phule scheme card.

• Cooking Fuel

Fuel type	Challah/Coal	LPG/Electric
Families	81	54
%	100.00	66.67

(multiple correct)

Livestock

There are total of 258 livestock in Village. (Cow, Buffalo, Chicken, dog, etc)

In Village 4 (4.94%) families don't have single livestock.

Number of families who	As per wealth index in village there are
own following assets	16 (19.75%) (Low/Poorest)
Two-wheeler 40	19 (23.46%) (Second/Poor)
Television 13	15 (18.52%) (Middle/Medium)
Mobile 65	17 (20.99%) (Fourth/Richer)
Fridge 4	14 (17.28%) (Highest/Richest)
	Families.



Village Name: Salebhatti (Muska) (166) Total Families: 91

AROGYA SWARAJ

People's Health in

People's Hand

Households with mobile phone: 70

• Census 2024

	Village	Under Fi	ive Child		
Total	Male	Female	Sex-ratio	Total	Sex-ratio
444	212	232	1094	45	1250

Age group	0 to 5	5 to 14	15 to 45	45 to 60	Above 60
No. of individuals	45	42	222	85	50

•	Population	above	14(%):	357(80.41)	Married	(%)	224(62.75))
		Unmar	ried(%)	99(27.73)			—	Т

- Family Planning Operations 52 (20.16%)
- <u>Literacy rate (%):</u> 71.43
 Literacy in Male (%): 76.56
 Literacy in Females (%): 66.67
- In Village 86(94.51%) family's main occupation is farming and 5(5.49%) families having no land or zero agricultural land.

Religion	Hindu	Muslim	Baudh	Other
Families	90	0	1	0
%	98.90	0.00	1.10	0.00

Total families own toilet: 26(28.57%)

Families who use toilet: 23(25.27%)

		SC:	1 (1.10%)	
0		OBC:	0 (0.00%)	
	1	Other:	0 (0.00%)

• 68(74.73%) households have electricity.

•	Drinking		Well	Handpump	Тар	Reservoir/other
	Water Source:	Households (multiple correct)	19	40	44	0
		%	20.88	43.96	48.35	0.00

Education	Male	Female
1 to 4	30	22
5 to 7	14	16
8 to 10	50	44
11 to 12	39	41
Above 12	14	15
Illiterate	45	69
Total	192	207

Caste

ST-NT: 90 (98.90%)

- Families who use mosquito net (%): 10(10.99).
- Total mosquito nets in the village: 19
- In village total 294 Khat/Baaj are available and per family average is 3.
- Households who own Gotha/Cattle shed

Total	Inside	Outside
78	0	78

Ration Card	holders
Yellow 72	
Orange 15	
White 0	

60(65.93%) families have Ayushyaman Bharat and

0(0.00%) families have Mahatma Phule scheme card.

• Cooking Fuel

Fuel type Challah/Coal		LPG/Electric
Families	88	16
%	96.70	17.58

(multiple correct)

Livestock

There are total of 325 livestock in Village. (Cow, Buffalo, Chicken, dog, etc)

In Village 4 (4.40%) families don't have single livestock.

Number of families who	As per wealth index in village there are
own following assets	20 (21.98%) (Low/Poorest)
Two-wheeler 54	16 (17.58%) (Second/Poor)
Television 35	16 (17.58%) (Middle/Medium)
Mobile 76	17 (18.68%) (Fourth/Richer)
Fridge 1	22 (24.18%) (Highest/Richest)
Ŭ	Families.



AROGYA SWARAJ

People's Health in

People's Hand

Village Name: Bandhona (167) Total Families: 96

• Census 2024

	Village	Under F	ive Child		
Total	Male	Female	Sex-ratio	Total	Sex-ratio
359	182	177	973	16	1667

Age group	0 to 5	5 to 14	15 to 45	45 to 60	Above 60
No. of individuals	16	47	186	70	40

•	Population	above	14(%):	296(82.45)	Married	(%)	170(57.4	43)
		Unmar	ried(%)	90(30.41)			_	

- Family Planning Operations 58 (28.16%)
- Literacy rate (%): 84.55
 Literacy in Male (%): 93.75
 Literacy in Females (%): 74.85
- In Village 87(90.63%) family's main occupation is farming and 5(5.21%) families having no land or zero agricultural land.

Religion	Hindu	Muslim	Baudh	Other
Families	73	0	23	0
%	76.04	0.00	23.96	0.00

Total families own toilet: 40(41.67%)

Families who use toilet: 40(41.67%)

<u>Caste</u>				
ST-NT: 67 (69.79%)				
SC: 23 (23.96%)				
OBC: 6 (6.25%)				
Other: 0 (0.00%)				

 68(70.83%) households have electricity.

• Drinking			Well	Handpump	Тар	Reservoir/other
Water Source:	Households (multiple correct)	88	16	64	0	
		%	91.67	16.67	66.67	0.00

Households with mobile phone: 80

Education	Male	Female
1 to 4	30	18
5 to 7	21	30
8 to 10	46	47
11 to 12	44	16
Above 12	24	14
Illiterate	11	42
Total	176	167

- Families who use mosquito net (%): 86(89.58).
- Total mosquito nets in the village: 146
- In village total 266 Khat/Baaj are available and per family average is 3.
- Households who own Gotha/Cattle shed

Total	Inside	Outside
38	1	37

Ration Card	holders
Yellow 81	
Orange 11	
White 1	

86(89.58%) families have Ayushyaman Bharat and

1(1.04%) families have Mahatma Phule scheme card.

• Cooking Fuel

(multiple	correct)
(intuitipic	concety

Fuel type	Challah/Coal	LPG/Electric
Families	84	49
%	87.50	51.04

Livestock

There are total of 171 livestock in Village. (Cow, Buffalo, Chicken, dog, etc)

In Village 13 (13.54%) families don't have single livestock.

Number of families who	As per wealth index in village there are
own following assets	21 (21.88%) (Low/Poorest)
Two-wheeler 41	14 (14.58%) (Second/Poor)
Television 41	9 (9.38%) (Middle/Medium)
Mobile 79	28 (29.17%) (Fourth/Richer)
Fridge 4	24 (25.00%) (Highest/Richest)
	Families.



Village Name: Mahawada (Chingli) (168) Total Families: 122

AROGYA SWARAJ

People's Health in

People's Hand

Households with mobile phone: 103

• Census 2024

Village Population			Under F	ive Child	
Total	Male	Female	Sex-ratio	Total	Sex-ratio
452	232	220	948	24	1000

Age group	0 to 5	5 to 14	15 to 45	45 to 60	Above 60
No. of individuals	24	45	216	71	96

•	Population	above	14(%):	383(84.73)	Married	(%)	250(65.2	27)
		Unmar	ried(%)	96(25.07)			_ .	

- Family Planning Operations 94 (32.75%)
- Literacy rate (%): 83.41
 Literacy in Male (%): 92.27
 Literacy in Females (%): 74.04
- In Village 95(77.87%) family's main occupation is farming and 27(22.13%) families having no land or zero agricultural land.

Religion	Hindu	Muslim	Baudh	Other
Families	69	0	53	0
%	56.56	0.00	43.44	0.00

Total families own toilet: 82(67.21%)

Families who use toilet: 80(65.57%)

Education	Male	Female
1 to 4	42	29
5 to 7	19	20
8 to 10	36	42
11 to 12	55	39
Above 12	51	24
Illiterate	17	54
Total	220	208

<u>Caste</u>
ST-NT: 68 (55.74%)
SC: 52 (42.62%)
OBC: 2 (1.64%)
Other: 0 (0.00%)

• 113(92.62%) households have electricity.

Drinking		Well	Handpump	Тар	Reservoir/other
Water Source:	Households (multiple correct)	10	5	109	0
	%	8.20	4.10	89.34	0.00
			1		

- Families who use mosquito net (%): 67(54.92).
- Total mosquito nets in the village: 169
- In village total 328 Khat/Baaj are available and per family average is 3.
- Households who own Gotha/Cattle shed

Total	Inside	Outside
44	3	41

LPG/Electric

95

77.87

• Government schemes beneficiaries:

Ration Card	holders
Yellow 64	
Orange 46	
White 1	

76(62.30%) families have Ayushyaman Bharat and

0(0.00%) families have Mahatma Phule scheme card.

• Cooking Fuel

(multiple correct)

Families	119
%	97.54

Fuel type Challah/Coal

Livestock

There are total of 140 livestock in Village. (Cow, Buffalo, Chicken, dog, etc)

In Village 41 (33.61%) families don't have single livestock.

As per wealth index in village there are
5 (4.10%) (Low/Poorest)
14 (11.48%) (Second/Poor)
23 (18.85%) (Middle/Medium)
43 (35.25%) (Fourth/Richer)
37 (30.33%) (Highest/Richest)
Families.



AROGYA SWARAJ

People's Health in

Households with mobile phone: 39

People's Hand

Village Name: Aswalpar (169) Total Families: 44

• Census 2024

	Village	Under Fi	ive Child		
Total	Male	Female	Sex-ratio	Total	Sex-ratio
216	109	107	982	19	900

Age group	0 to 5	5 to 14	15 to 45	45 to 60	Above 60
No. of individuals	19	31	113	40	13

•	Population	above	14(%):	166(76.85)	Married	(%)	103(62.05)
		Unmar	ried(%)	48(28.92)			_ .

- Family Planning Operations 24 (20.34%)
- Literacy rate (%): 77.66
 Literacy in Male (%): 84.85
 Literacy in Females (%): 70.41
- In Village 37(84.09%) family's main occupation is farming and 7(15.91%) families having no land or zero agricultural land.

Religion	Hindu	Muslim	Baudh	Other
Families	44	0	0	0
%	100.00	0.00	0.00	0.00

Total families own toilet: 4(9.09%)

Families who use toilet: 3(6.82%)

Education	Male	Female
1 to 4	19	12
5 to 7	12	12
8 to 10	31	22
11 to 12	17	15
Above 12	5	8
Illiterate	15	29
Total	99	98

<u>Caste</u>				
ST-NT: 44 (100.00%)				
SC: 0 (0.00%)				
OBC: 0 (0.00%)				
Other: 0 (0.00%)				

• 34(77.27%) households have electricity.

Drinking		Well	Handpump	Тар	Reservoir/other
	ouseholds	44	0	0	0
	%	100.00	0.00	0.00	0.00

- Families who use mosquito net (%): 35(79.55).
- Total mosquito nets in the village: 94
- In village total 138 Khat/Baaj are available and per family average is 3.
- Households who own Gotha/Cattle shed

Total	Inside	Outside
33	0	33

Ration Card	holders
Yellow 26	
Orange 10	
White 0	

17(38.64%) families have Ayushyaman Bharat and

0(0.00%) families have Mahatma Phule scheme card.

• Cooking Fuel

(multiple	correct	

Fuel type	Challah/Coal	LPG/Electric
Families	44	10
%	100.00	22.73

Livestock

There are total of 136 livestock in Village. (Cow, Buffalo, Chicken, dog, etc)

In Village 0 (0.00%) families don't have single livestock.

Number of families who	As per wealth index in village there are
own following assets	10 (22.73%) (Low/Poorest)
Two-wheeler 30	9 (20.45%) (Second/Poor)
Television 19	6 (13.64%) (Middle/Medium)
Mobile 44	10 (22.73%) (Fourth/Richer)
Fridge 5	9 (20.45%) (Highest/Richest)
	Families.



AROGYA SWARAJ

People's Health in

People's Hand

Village Name: Sinsur Mohli (170) Total Families: 40

• Census 2024

Religion

Families

%

	Village	e Populatio	n	Under F	ive Child
Total	Male	Female	Sex-ratio	Total	Sex-ratio
156	89	67	753	16	455

Age group	0 to 5	5 to 14	15 to 45	45 to 60	Above 60
No. of individuals	16	26	75	22	17

- Population above 14(%): 114(73.08) Married (%) 79(69.30)
 Unmarried(%) 25(21.93)
- Family Planning Operations 31 (34.83%)
- Literacy rate (%): 73.57
 Literacy in Male (%): 78.21
 Literacy in Females (%): 67.74
- In Village 33(82.50%) family's main occupation is farming and 5(12.50%) families having no land or zero agricultural land.

Total families own toilet: 10(25.00%)

Families who use toilet: 10(25.00%)

ero agric	cultural la	nd.		
Hindu	Muslim	Baudh	Other	ST-N1
39	0	1	0	SC:
97.50	0.00	2.50	0.00	OBC:

 Caste

 ST-NT: 40 (100.00%)

 SC: 0 (0.00%)

 OBC: 0 (0.00%)

 Other: 0 (0.00%)

• 28(70.00%) households have electricity.

Water Source:Households (multiple correct)222160	• Dr	rinking		Well	Handpump	Тар	Reservoir/other
	Wa	ater Source:		22	2	16	0
% 55.00 5.00 40.00 0.00			%	55.00	5.00	40.00	0.00

Households with mobile phone: 33

Education	Male	Female
1 to 4	17	8
5 to 7	18	13
8 to 10	19	15
11 to 12	6	5
Above 12	1	1
Illiterate	17	20
Total	78	62

- Families who use mosquito net (%): 27(67.50).
- Total mosquito nets in the village: 51
- In village total 103 Khat/Baaj are available and per family average is 3.
- Households who own Gotha/Cattle shed

Total	Inside	Outside
29	0	29

Ration Card	holders
Yellow 34	
Orange 3	
White 0	

25(62.50%) families have Ayushyaman Bharat and

0(0.00%) families have Mahatma Phule scheme card.

• Cooking Fuel

Fuel type	Challah/Coal	LPG/Electric
Families	40	5
%	100.00	12.50

(multiple correct)

Livestock

There are total of 130 livestock in Village. (Cow, Buffalo, Chicken, dog, etc)

In Village 3 (7.50%) families don't have single livestock.

Number of families who	As per wealth index in village there are
own following assets	10 (25.00%) (Low/Poorest)
Two-wheeler 16	8 (20.00%) (Second/Poor)
Television 7	13 (32.50%) (Middle/Medium)
Mobile 38	8 (20.00%) (Fourth/Richer)
Fridge 0	1 (2.50%) (Highest/Richest)
	Families.



AROGYA SWARAJ

People's Health in

Village Name: Metejangda (171) Total Families: 48 People's Hand

• Census 2024

Village Population			Under F	ive Child	
Total	Male	Female	Sex-ratio	Total	Sex-ratio
256	125	131	1048	21	909

Age group	0 to 5	5 to 14	15 to 45	45 to 60	Above 60
No. of individuals	21	39	134	31	31

•	Population	above	14(%):	196(76.56)	Married	(%)	127(64	.80)
		Unmar	ried(%)	51(26.02)			_ .	

- Family Planning Operations 44 (30.34%)
- <u>Literacy rate (%):</u> 80.77
 Literacy in Male (%): 89.47
 Literacy in Females (%): 72.50
- In Village 46(95.83%) family's main occupation is farming and 1(2.08%) families having no land or zero agricultural land.

Religion	Hindu	Muslim	Baudh	Other
Families	47	0	0	1
%	97.92	0.00	0.00	2.08

Total families own toilet: 20(41.67%)

Families who use toilet: 16(33.33%)

	48 (100.00%)
SC:	0 (0.00%)
OBC:	0 (0.00%)
Other:	0 (0.00%)

• 44(91.67%) households have electricity.

• Dri	nking		Well	Handpump	Тар	Reservoir/other
Wa	ater Source:	Households (multiple correct)	45	4	4	0
		%	93.75	8.33	8.33	0.00

Households with mobile phone: 38

Education	Male	Female
1 to 4	28	16
5 to 7	17	17
8 to 10	25	32
11 to 12	23	14
Above 12	9	8
Illiterate	12	33
Total	114	120

Caste

- Families who use mosquito net (%): 6(12.50).
- Total mosquito nets in the village: 12
- In village total 188 Khat/Baaj are available and per family average is 4.
- Households who own Gotha/Cattle shed

Total	Inside	Outside
36	35	1

Ration Card	holders
Yellow 18	
Orange 26	
White 0	

34(70.83%) families have Ayushyaman Bharat and

0(0.00%) families have Mahatma Phule scheme card.

• Cooking Fuel

Fuel type	Challah/Coal	LPG/Electric	
Families	45	16	
%	93.75	33.33	

(multiple correct)

Livestock

There are total of 137 livestock in Village. (Cow, Buffalo, Chicken, dog, etc)

In Village 8 (16.67%) families don't have single livestock.

Number of families who	As per wealth index in village there are
own following assets	5 (10.42%) (Low/Poorest)
Two-wheeler 26	9 (18.75%) (Second/Poor)
Television 16	15 (31.25%) (Middle/Medium)
Mobile 40	10 (20.83%) (Fourth/Richer)
Fridge 3	9 (18.75%) (Highest/Richest)
Ŭ	Families.



Village Name: Sitatola (Modebhatti) (172) Total Families: 46

AROGYA SWARAJ

People's Health in

People's Hand

Households with mobile phone: 41

• Census 2024

	Village	e Populatio	n	Under Fi	ive Child
Total	Male	Female	Sex-ratio	Total	Sex-ratio
244	118	126	1068	20	1500

Age group	0 to 5	5 to 14	15 to 45	45 to 60	Above 60
No. of individuals	20	37	125	23	39

•	Population	above	14(%):	187(76.64)	Married	(%)	119(63.6	64)
		Unmar	ried(%)	49(26.20)			_ .	

- Family Planning Operations 35 (25.36%)
- Literacy rate (%): 83.48
 Literacy in Male (%): 89.09
 Literacy in Females (%): 78.07
- In Village 40(86.96%) family's main occupation is farming and 7(15.22%) families having no land or zero agricultural land.

Religion	Hindu	Muslim	Baudh	Other
Families	46	0	0	0
%	100.00	0.00	0.00	0.00

Total	families	own	toilet:	37((80.43%)	

Families who use toilet: 31(67.39%)

Education	Male	Female
1 to 4	28	17
5 to 7	23	20
8 to 10	29	32
11 to 12	15	14
Above 12	3	6
Illiterate	12	25
Total	110	114

	Caste
S	ST-NT: 37 (80.43%)
S	SC: 0 (0.00%)
C	DBC: 0 (0.00%)
C	Other: 9 (19.57%)

• 20(43.48%) households have electricity.

Water Source: Households 36 14 0 0	• Drinkin	ng		Well	Handpump	Тар	Reservoir/other
(multiple correct)	Water	Source:	Households (multiple correct)	36	14	0	0
% 78.26 30.43 0.00 0.00			%	78.26	30.43	0.00	0.00

- Families who use mosquito net (%): 21(45.65).
- Total mosquito nets in the village: 33
- In village total 159 Khat/Baaj are available and per family average is 3.
- Households who own Gotha/Cattle shed

Total	Inside	Outside
35	0	35

Ration Card	holders
Yellow 28	
Orange 12	
White 0	

38(82.61%) families have Ayushyaman Bharat and

0(0.00%) families have Mahatma Phule scheme card.

• Cooking Fuel

Fuel type	Challah/Coal	LPG/Electric
Families	46	5
%	100.00	10.87

(multiple correct)

Livestock

There are total of 156 livestock in Village. (Cow, Buffalo, Chicken, dog, etc)

In Village 1 (2.17%) families don't have single livestock.

Number of families who	As per wealth index in village there are
own following assets	8 (17.39%) (Low/Poorest)
Two-wheeler 27	10 (21.74%) (Second/Poor)
Television 12	13 (28.26%) (Middle/Medium)
Mobile 43	10 (21.74%) (Fourth/Richer)
Fridge 2	5 (10.87%) (Highest/Richest)
	Families.



AROGYA SWARAJ

People's Health in

People's Hand

Village Name: Toyagondi (173) Total Families: 29

• Census 2024

	Village	Under F	ive Child		
Total	Male	Female	Sex-ratio	Total	Sex-ratio
146	67	79	1179	15	1143

Age group	0 to 5	5 to 14	15 to 45	45 to 60	Above 60
No. of individuals	15	21	74	16	20

•	Population	above	14(%):	110(75.34)	Married	(%)	72(65.	45)
		Unmai	ried(%)	28(25.45)				

- Family Planning Operations 16 (19.51%) ٠
- Literacy rate (%): 79.39 Literacy in Male (%): 86.67 Literacy in Females (%): 73.24
- In Village 29(100.00%) family's main occupation is farming and 0(0.00%) families having no land or zero agricultural land.

Religion	Hindu	Muslim	Baudh	Other
Families	29	0	0	0
%	100.00	0.00	0.00	0.00

Total families own toilet: 18(62.07%)

Families who use toilet: 14(48.28%)

ST-NT:	29 (100.00%)
SC: 0	(0.00%)
OBC:	0 (0.00%)
Other:	0 (0.00%)

• 12(41.38%) households have electricity.

Water Source: Households (multiple correct) 7 0 22 0	•	Drinking		Well	Handpump	Тар	Reservoir/other
		Water Source:		7	0	22	0
% 24.14 0.00 /5.86 0.00			%	24.14	0.00	75.86	0.00

Households with mobile phone: 22

Education	Male	Female
1 to 4	9	12
5 to 7	10	7
8 to 10	25	24
11 to 12	5	7
Above 12	3	2
Illiterate	8	19
Total	60	71

Caste

- Families who use mosquito net (%): 28(96.55).
- Total mosquito nets in the village: 75
- In village total 97 Khat/Baaj are available and per family average is 3.
- Households who own Gotha/Cattle shed

Total	Inside	Outside
20	0	20

Ration Card	holders
Yellow 15	
Orange 11	
White 0	

25(86.21%) families have Ayushyaman Bharat and

0(0.00%) families have Mahatma Phule scheme card.

• Cooking Fuel

	_
ultiple	correct)

Fuel type	Challah/Coal	LPG/Electric
Families	29	1
%	100.00	3.45

Livestock

(m

There are total of 98 livestock in Village. (Cow, Buffalo, Chicken, dog, etc)

In Village 1 (3.45%) families don't have single livestock.

Number of families who	As per wealth index in village there are
own following assets	10 (34.48%) (Low/Poorest)
Two-wheeler 19	7 (24.14%) (Second/Poor)
Television 6	9 (31.03%) (Middle/Medium)
Mobile 22	1 (3.45%) (Fourth/Richer)
Fridge 2	2 (6.90%) (Highest/Richest)
	Families.



AROGYA SWARAJ

People's Health in

People's Hand

Households with mobile phone: 9

Village Name: Bhuspappudo (174) Total Families: 12

• Census 2024

	Village	e Populatio	n	Under F	ive Child
Total	Male	Female	Sex-ratio	Total	Sex-ratio
53	28	25	893	2	0

Age group	0 to 5	5 to 14	15 to 45	45 to 60	Above 60
No. of individuals	2	2	36	7	6

- Population above 14(%): 49(92.45) Married (%) 31(63.27)
 Unmarried(%) 15(30.61)
- Family Planning Operations 6 (17.65%)
- Literacy rate (%): 80.39
 Literacy in Male (%): 88.46
 Literacy in Females (%): 72.00
- In Village 9(75.00%) family's main occupation is farming and 3(25.00%) families having no land or zero agricultural land.

Religion	Hindu	Muslim	Baudh	Other
Families	12	0	0	0
%	100.00	0.00	0.00	0.00

Total families own toilet: 7(58.33%)

Families who use toilet: 7(58.33%)

Education	Male	Female
1 to 4	2	2
5 to 7	4	4
8 to 10	10	4
11 to 12	7	6
Above 12	0	2
Illiterate	3	7
Total	26	25

Caste
ST-NT: 11 (91.67%)
SC: 0 (0.00%)
OBC: 0 (0.00%)
Other: 1 (8.33%)

• 11(91.67%) households have electricity.

Water Source: Households (multiple correct) 12 0 0 0	• Drinking		Well	Handpump	Тар	Reservoir/other
% 100.00 0.00 0.00 0.00	Water Source:		12	0	0	0
% 100.00 0.00 0.00 0.00		%	100.00	0.00	0.00	0.00

- Families who use mosquito net (%): 4(33.33).
- Total mosquito nets in the village: 8
- In village total 43 Khat/Baaj are available and per family average is 4.
- Households who own Gotha/Cattle shed

Total	Inside	Outside
9	0	9

Ration Card	holders
Yellow 11	
Orange 1	
White 0	

10(83.33%) families have Ayushyaman Bharat and

0(0.00%) families have Mahatma Phule scheme card.

• Cooking Fuel

Fuel type	Challah/Coal	LPG/Electric
Families	12	6
%	100.00	50.00

(multiple correct)

Livestock

There are total of 37 livestock in Village. (Cow, Buffalo, Chicken, dog, etc)

In Village 0 (0.00%) families don't have single livestock.

Number of families who	As per wealth index in village there are
own following assets	1 (8.33%) (Low/Poorest)
Two-wheeler 5	0 (0.00%) (Second/Poor)
Television 6	5 (41.67%) (Middle/Medium)
Mobile 11	3 (25.00%) (Fourth/Richer)
Fridge 1	3 (25.00%) (Highest/Richest)
	Families.



AROGYA SWARAJ

People's Health in

Village Name: Pusawandi (175) Total Families: 37

• Census 2024

Village Population			Under Fi	ive Child	
Total Male Female Sex-ratio		Total	Sex-ratio		
172	87	85	977	11	833

Age group	0 to 5	5 to 14	15 to 45	45 to 60	Above 60
No. of individuals	11	20	82	31	28

•	Population	above	14(%):	141(81.98)	Married	(%)	88(62.	41)
		Unmai	ried(%)	41(29.08)				

- Family Planning Operations 27 (27.00%)
- <u>Literacy rate (%):</u> 75.78
 Literacy in Male (%): 82.72
 Literacy in Females (%): 68.75
- In Village 33(89.19%) family's main occupation is farming and 4(10.81%) families having no land or zero agricultural land.

Religion	Hindu	Muslim	Baudh	Other
Families	37	0	0	0
%	100.00	0.00	0.00	0.00

Total families own toilet: 9(24.32%)

Families who use toilet: 7(18.92%)

Education	Male	Female
1 to 4	9	11
5 to 7	8	6
8 to 10	23	17
11 to 12	18	17
Above 12	9	4
Illiterate	14	25
Total	81	80

Caste
ST-NT: 37 (100.00%)
SC: 0 (0.00%)
OBC: 0 (0.00%)
Other: 0 (0.00%)

^{• 36(97.30%)} households have electricity.

• Drinking		Well	Handpump	Тар	Reservoir/other
Water Source:	Households (multiple correct)	3	0	34	0
	%	8.11	0.00	91.89	0.00

Households with mobile phone: 21

People's Hand

- Families who use mosquito net (%): 9(24.32).
- Total mosquito nets in the village: 22
- In village total 124 Khat/Baaj are available and per family average is 3.
- Households who own Gotha/Cattle shed

Total	Inside	Outside
28	1	27

Ration Card	holders
Yellow 22	
Orange 15	
White 0	

29(78.38%) families have Ayushyaman Bharat and

0(0.00%) families have Mahatma Phule scheme card.

• Cooking Fuel

Fuel type	Challah/Coal	LPG/Electric
Families	37	14
%	100.00	37.84

(multiple correct)

Livestock

There are total of 103 livestock in Village. (Cow, Buffalo, Chicken, dog, etc)

In Village 6 (16.22%) families don't have single livestock.

Number of families who	As per wealth index in village there are
own following assets	5 (13.51%) (Low/Poorest)
Two-wheeler 15	8 (21.62%) (Second/Poor)
Television 15	10 (27.03%) (Middle/Medium)
Mobile 31	9 (24.32%) (Fourth/Richer)
Fridge 1	5 (13.51%) (Highest/Richest)
	Families.



AROGYA SWARAJ

People's Health in

Households with mobile phone: 32

People's Hand

Village Name: Karangami Tola (176) Total Families: 49

• Census 2024

Village Population			Under F	ive Child	
Total Male Female Sex-ratio		Total	Sex-ratio		
218	109	109	1000	21	909

Age group	0 to 5	5 to 14	15 to 45	45 to 60	Above 60
No. of individuals	21	35	103	32	27

•	Population	above	14(%):	162(74.31)	Married	(%)	108(66.6	67)
		Unmar	ried(%)	38(23.46)			_	

- Family Planning Operations 24 (19.35%)
- <u>Literacy rate (%):</u> 71.07
 Literacy in Male (%): 79.59
 Literacy in Females (%): 62.63
- In Village 42(85.71%) family's main occupation is farming and 9(18.37%) families having no land or zero agricultural land.

Religion	Hindu	Muslim	Baudh	Other
Families	49	0	0	0
%	100.00	0.00	0.00	0.00

Total families own toilet: 31(63.27%)

Families who use toilet: 21(42.86%)

Education	Male	Female
1 to 4	16	12
5 to 7	13	9
8 to 10	31	25
11 to 12	12	13
Above 12	6	3
Illiterate	20	37
Total	98	99

Caste
ST-NT: 49 (100.00%)
SC: 0 (0.00%) OBC: 0 (0.00%)
OBC: 0 (0.00%)
Other: 0 (0.00%)

^{• 28(57.14%)} households have electricity.

Drinking		Well	Handpump	Тар	Reservoir/other
Water Source:	Households (multiple correct)	11	43	1	0
	%	22.45	87.76	2.04	0.00

- Families who use mosquito net (%): 46(93.88).
- Total mosquito nets in the village: 117
- In village total 147 Khat/Baaj are available and per family average is 3.
- Households who own Gotha/Cattle shed

Total	Inside	Outside
34	0	34

Ration Card	holders
Yellow 24	
Orange 16	
White 0	

39(79.59%) families have Ayushyaman Bharat and

0(0.00%) families have Mahatma Phule scheme card.

• Cooking Fuel

Fuel type	Challah/Coal	LPG/Electric
Families	49	21
%	100.00	42.86

(multiple correct)

Livestock

There are total of 125 livestock in Village. (Cow, Buffalo, Chicken, dog, etc)

In Village 6 (12.24%) families don't have single livestock.

Number of families who	As per wealth index in village there are
own following assets	17 (34.69%) (Low/Poorest)
Two-wheeler 14	6 (12.24%) (Second/Poor)
Television 11	9 (18.37%) (Middle/Medium)
Mobile 32	7 (14.29%) (Fourth/Richer)
Fridge 5	10 (20.41%) (Highest/Richest)
	Families.



Village Name: Sinsur (Pannemara) (177) Total Families: 68

AROGYA SWARAJ

People's Health in

People's Hand

Households with mobile phone: 50

• Census 2024

	Village	Under Fi	ive Child		
Total Male Female Sex-ratio		Total	Sex-ratio		
363	181	182	1006	51	1318

Age group	0 to 5	5 to 14	15 to 45	45 to 60	Above 60
No. of individuals	51	89	162	32	29

•	Population	above	14(%):	223(61.43)	Married	(%)	156(69	.96)
		Unmar	ried(%)	49(21.97)				

- Family Planning Operations 42 (24.14%)
- Literacy rate (%): 75.96
 Literacy in Male (%): 80.50
 Literacy in Females (%): 71.24
- In Village 67(98.53%) family's main occupation is farming and 37(54.41%) families having no land or zero agricultural land.

Religion	Hindu	Muslim	Baudh	Other
Families	68	0	0	0
%	100.00	0.00	0.00	0.00

Families who use toilet: 8(11.76%)

Education	Male	Female
1 to 4	27	29
5 to 7	25	22
8 to 10	59	39
11 to 12	15	18
Above 12	2	1
Illiterate	31	44
Total	159	153

<u>Caste</u>				
ST-NT: 17 (25.00%)				
SC: 0 (0.00%)				
OBC: 51 (75.00%)				
Other: 0 (0.00%)				

• 46(67.65%) households have electricity.

•	Drinking		Well	Handpump	Тар	Reservoir/other
•	Water Source:	Households (multiple correct)	6	29	47	0
		%	8.82	42.65	69.12	0.00

- Families who use mosquito net (%): 4(5.88).
- Total mosquito nets in the village: 8
- In village total 112 Khat/Baaj are available and per family average is 2.
- Households who own Gotha/Cattle shed

Total	Inside	Outside
22	5	17

Ration Card	holders
Yellow 21	
Orange 25	
White 0	

11(16.18%) families have Ayushyaman Bharat and

0(0.00%) families have Mahatma Phule scheme card.

• Cooking Fuel

(multiple correct)

Fuel type	Challah/Coal	LPG/Electric
Families	68	7
%	100.00	10.29

Livestock

There are total of 191 livestock in Village. (Cow, Buffalo, Chicken, dog, etc)

In Village 9 (13.24%) families don't have single livestock.

Number of families who	As per wealth index in village there are
own following assets	34 (50.00%) (Low/Poorest)
Two-wheeler 32	13 (19.12%) (Second/Poor)
Television 18	11 (16.18%) (Middle/Medium)
Mobile 51	9 (13.24%) (Fourth/Richer)
Fridge 3	1 (1.47%) (Highest/Richest)
	Families.



AROGYA SWARAJ

People's Health in

Households with mobile phone: 42

People's Hand

Village Name: Kelarabodi (178) Total Families: 53

• Census 2024

	Village	Under F	ive Child		
Total Male Femal		Female	Sex-ratio	Total	Sex-ratio
246	121	125	1033	24	1182

Age group	0 to 5	5 to 14	15 to 45	45 to 60	Above 60
No. of individuals	24	27	117	44	34

•	Population	above	14(%):	195(79.27)	Married	(%)	116(59	.49)
		Unmai	ried(%)	55(28.21)				

- Family Planning Operations 33 (23.57%)
- <u>Literacy rate (%):</u> 76.36
 Literacy in Male (%): 84.40
 Literacy in Females (%): 68.47
- In Village 38(71.70%) family's main occupation is farming and 15(28.30%) families having no land or zero agricultural land.

Religion	Hindu	Muslim	Baudh	Other
Families	53	0	0	0
%	100.00	0.00	0.00	0.00

Total	families	own	toilet [.]	25(47.17%)
ισιαι	101111169	UWII	ισποι.	ZJ(47.1770)

Families who use toilet: 24(45.28%)

[1
Education	Male	Female
1 to 4	20	16
5 to 7	18	10
8 to 10	12	25
11 to 12	27	13
Above 12	15	12
Illiterate	17	35
Total	109	111

Caste							
ST-NT: 45 (84.91%)							
SC: 0 (0.00%) OBC: 4 (7.55%)							
OBC: 4 (7.55%)							
Other: 4 (7.55%)							

• 50(94.34%) households have electricity.

• Drinking		Well	Handpump	Тар	Reservoir/other
Water Source:	Households (multiple correct)	0	0	53	0
	%	0.00	0.00	100.00	0.00

- Families who use mosquito net (%): 10(18.87).
- Total mosquito nets in the village: 28
- In village total 166 Khat/Baaj are available and per family average is 3.
- Households who own Gotha/Cattle shed

Total	Inside	Outside	
28	0	28	

Ration Card	holders
Yellow 22	
Orange 25	
White 1	

35(66.04%) families have Ayushyaman Bharat and

0(0.00%) families have Mahatma Phule scheme card.

• Cooking Fuel

Fuel type	Challah/Coal	LPG/Electric	
Families	51	16	
%	96.23	30.19	

(multiple correct)

Livestock

There are total of 93 livestock in Village. (Cow, Buffalo, Chicken, dog, etc)

In Village 5 (9.43%) families don't have single livestock.

Number of families who	As per wealth index in village there are
own following assets	4 (7.55%) (Low/Poorest)
Two-wheeler 25	10 (18.87%) (Second/Poor)
Television 17	12 (22.64%) (Middle/Medium)
Mobile 47	11 (20.75%) (Fourth/Richer)
Fridge 6	16 (30.19%) (Highest/Richest)
	Families.



Village Name: Nimgaon (Muska) (179) Total Families: 75

AROGYA SWARAJ

People's Health in

People's Hand

Households with mobile phone: 53

• Census 2024

	Village	Under Fi	ive Child		
Total	Total Male Female Sex-ratio			Total	Sex-ratio
345	177	168	949	25	1500

Age group	0 to 5	5 to 14	15 to 45	45 to 60	Above 60
No. of individuals	25	43	192	47	38

- Population above 14(%): 277(80.29) Married (%) 175(63.18)
 Unmarried(%) 81(29.24)
- Family Planning Operations 48 (24.49%)
- Literacy rate (%): 80.31
 Literacy in Male (%): 83.23
 Literacy in Females (%): 77.12
- In Village 73(97.33%) family's main occupation is farming and 1(1.33%) families having no land or zero agricultural land.

Religion	Hindu	Muslim	Baudh	Other
Families	75	0	0	0
%	100.00	0.00	0.00	0.00

Total families own toilet: 25(33.33%)

Families who use toilet: 24(32.00%)

Education	Male	Female
1 to 4	26	15
5 to 7	19	19
8 to 10	42	45
11 to 12	34	27
Above 12	18	12
Illiterate	28	35
Total	167	153

Caste	
ST-NT: 75 (100.00%)	
SC: 0 (0.00%)	
OBC: 0 (0.00%)	
Other: 0 (0.00%)	

• 61(81.33%) households have electricity.

	Well	Handpump	Тар	Reservoir/other
	correct)	0	74	0
9	6 56.00	0.00	98.67	0.00

- Families who use mosquito net (%): 61(81.33).
- Total mosquito nets in the village: 129
- In village total 222 Khat/Baaj are available and per family average is 3.
- Households who own Gotha/Cattle shed

Total	Inside	Outside
67	1	66

Ration Card	holders
Yellow 60	
Orange 6	
White 1	

33(44.00%) families have Ayushyaman Bharat and

5(6.67%) families have Mahatma Phule scheme card.

• Cooking Fuel

Fuel type	Challah/Coal	LPG/Electric	
Families	74	19	
%	98.67	25.33	

(multiple correct)

Livestock

There are total of 230 livestock in Village. (Cow, Buffalo, Chicken, dog, etc)

In Village 2 (2.67%) families don't have single livestock.

Number of families who	As per wealth index in village there are
own following assets	17 (22.67%) (Low/Poorest)
Two-wheeler 48	11 (14.67%) (Second/Poor)
Television 43	17 (22.67%) (Middle/Medium)
Mobile 61	20 (26.67%) (Fourth/Richer)
Fridge 3	10 (13.33%) (Highest/Richest)
	Families.



AROGYA SWARAJ

People's Health in

Households with mobile phone: 30

People's Hand

Village Name: Mowad (180) Total Families: 40

• Census 2024

Village Population			Under F	ive Child	
Total	Male	Female	Sex-ratio	Total	Sex-ratio
186	96	90	938	18	500

Age group	0 to 5	5 to 14	15 to 45	45 to 60	Above 60
No. of individuals	18	20	98	28	22

- Population above 14(%): 148(79.57) Married (%) 96(64.86)
 Unmarried(%) 36(24.32)
- Family Planning Operations 27 (24.11%)
- <u>Literacy rate (%):</u> 87.50
 Literacy in Male (%): 95.24
 Literacy in Females (%): 79.76
- In Village 35(87.50%) family's main occupation is farming and 5(12.50%) families having no land or zero agricultural land.

Religion	Hindu	Muslim	Baudh	Other
Families	40	0	0	0
%	100.00	0.00	0.00	0.00

Total families own toilet: 27(67.50%)

Families who use toilet: 27(67.50%)

Education	Male	Female
1 to 4	15	14
5 to 7	9	7
8 to 10	27	23
11 to 12	23	18
Above 12	6	5
Illiterate	4	17
Total	84	84

Caste
ST-NT: 40 (100.00%)
SC: 0 (0.00%) OBC: 0 (0.00%)
OBC: 0 (0.00%)
Other: 0 (0.00%)

• 36(90.00%) households have electricity.

Water Source:Households (multiple correct)162510	•	Drinking		Well	Handpump	Тар	Reservoir/other
	Wa	Water Source:	Households (multiple correct)	16	25	1	0
% 40.00 62.50 2.50 0.00			%	40.00	62.50	2.50	0.00

- Families who use mosquito net (%): 38(95.00).
- Total mosquito nets in the village: 104
- In village total 142 Khat/Baaj are available and per family average is 4.
- Households who own Gotha/Cattle shed

Total	Inside	Outside
18	0	18

Ration Card	holders
Yellow 9	
Orange 24	
White 0	

20(50.00%) families have Ayushyaman Bharat and

0(0.00%) families have Mahatma Phule scheme card.

• Cooking Fuel

(multiple correct)

Fuel type Challah/Coal		LPG/Electric
Families	39	30
%	97.50	75.00

Livestock

There are total of 100 livestock in Village. (Cow, Buffalo, Chicken, dog, etc)

In Village 2 (5.00%) families don't have single livestock.

Number of families who	As per wealth index in village there are
own following assets	1 (2.50%) (Low/Poorest)
Two-wheeler 20	3 (7.50%) (Second/Poor)
Television 25	6 (15.00%) (Middle/Medium)
Mobile 36	7 (17.50%) (Fourth/Richer)
Fridge 14	23 (57.50%) (Highest/Richest)
.	Families.



AROGYA SWARAJ

People's Health in

People's Hand

Village Name: Chicholi (181) Total Families: 162

• Census 2024

	Village	Under F	ive Child		
Total	Male	Female	Sex-ratio	Total	Sex-ratio
688	341	347	1018	47	1136

Age group	0 to 5	5 to 14	15 to 45	45 to 60	Above 60
No. of individuals	47	115	328	90	108

		Unmar	ried(%)	109(20.72)			Education	
			• 1/0/)	100/00 70)				
•	Population	above	14(%):	526(76.45)	Married	(%)	358(68.06)	

- Family Planning Operations 111 (26.62%)
- <u>Literacy rate (%):</u> 77.19
 Literacy in Male (%): 85.85
 Literacy in Females (%): 68.63
- In Village 140(86.42%) family's main occupation is farming and 22(13.58%) families having no land or zero agricultural land.

Religion	Hindu	Muslim	Baudh	Other
Families	162	0	0	0
%	100.00	0.00	0.00	0.00

Total families own toilet: 109(67.28%)

Families who use toilet: 87(53.70%)

8 to 10	79	74		
11 to 12	52	56		
Above 12	16	16		
Illiterate	45	101		
Total	318	322		
<u>Caste</u>				
OT NT. FF (22.0F%)				

Male

64

62

1 to 4

5 to 7

Female

41

34

<u>Caste</u>					
ST-NT: 55 (33.95%)					
SC: 0 (0.00%)					
OBC: 105 (64.81%)					
Other: 2 (1.23%)					

• 159(98.15%) households have electricity.

•	Drinking		Well	Handpump	Тар	Reservoir/other
	Water Source:	Households (multiple correct)	161	1	0	0
		%	99.38	0.62	0.00	0.00

Households with mobile phone: 85

- Families who use mosquito net (%): 62(38.27).
- Total mosquito nets in the village: 129
- In village total 546 Khat/Baaj are available and per family average is 3.
- Households who own Gotha/Cattle shed

Total	Inside	Outside	
107	0	107	

Ration Card	holders
Yellow 106	
Orange 34	
White 0	

120(74.07%) families have Ayushyaman Bharat and

1(0.62%) families have Mahatma Phule scheme card.

• Cooking Fuel

Fuel type	Challah/Coal	LPG/Electric
Families	161	60
%	99.38	37.04

(multiple correct)

Livestock

There are total of 280 livestock in Village. (Cow, Buffalo, Chicken, dog, etc)

In Village 42 (25.93%) families don't have single livestock.

Number of families who	As per wealth index in village there are
own following assets	5 (3.09%) (Low/Poorest)
Two-wheeler 82	27 (16.67%) (Second/Poor)
Television 108	40 (24.69%) (Middle/Medium)
Mobile 128	52 (32.10%) (Fourth/Richer)
Fridge 2	38 (23.46%) (Highest/Richest)
	Families.



AROGYA SWARAJ

People's Health in

People's Hand

Village Name: Japtalai (182) Total Families: 124

• Census 2024

Village Population			Under F	ive Child	
Total	Male	Female	Sex-ratio	Total	Sex-ratio
555	257	298	1160	39	1438

Age group	0 to 5	5 to 14	15 to 45	45 to 60	Above 60
No. of individuals	39	72	281	100	63

•	Population	above	14(%):	444(80.00)	Married	(%)	277(62.39)
		Unmar	ried(%)	123(27.70)			

- Family Planning Operations 95 (29.60%)
- <u>Literacy rate (%):</u> 82.91
 Literacy in Male (%): 90.46
 Literacy in Females (%): 76.28
- In Village 107(86.29%) family's main occupation is farming and 19(15.32%) families having no land or zero agricultural land.

Religion	Hindu	Muslim	Baudh	Other
Families	121	0	3	0
%	97.58	0.00	2.42	0.00

Total families own toilet: 85(68.55%)

Families who use toilet: 84(67.74%)

ST-NT	: 110 (88.71%)
SC:	3 (2.42%)
OBC:	4 (3.23%)
Other:	7 (5.65%)

• 95(76.61%) households have electricity.

Drinking		Well	Handpump	Тар	Reservoir/other
Water Source:	Households (multiple correct)	30	68	111	0
	%	24.19	54.84	89.52	0.00

Households with mobile phone: 105

Education	Male	Female
1 to 4	32	32
5 to 7	35	30
8 to 10	88	79
11 to 12	40	41
Above 12	23	27
Illiterate	23	65
Total	241	274

Caste

- Families who use mosquito net (%): 8(6.45).
- Total mosquito nets in the village: 26
- In village total 394 Khat/Baaj are available and per family average is 3.
- Households who own Gotha/Cattle shed

Total	Inside	Outside
60	2	58

Ration Card	holders
Yellow 68	
Orange 39)
White 1	

77(62.10%) families have Ayushyaman Bharat and

2(1.61%) families have Mahatma Phule scheme card.

• Cooking Fuel

(multiple correct)

Fuel type	Challah/Coal	LPG/Electric
Families	124	96
%	100.00	77.42

Livestock

There are total of 287 livestock in Village. (Cow, Buffalo, Chicken, dog, etc)

In Village 10 (8.06%) families don't have single livestock.

Number of families who	As per wealth index in village there are
own following assets	6 (4.84%) (Low/Poorest)
Two-wheeler 49	11 (8.87%) (Second/Poor)
Television 65	28 (22.58%) (Middle/Medium)
Mobile 110	27 (21.77%) (Fourth/Richer)
Fridge 16	52 (41.94%) (Highest/Richest)
	Families.



AROGYA SWARAJ

People's Health in

People's Hand

Village Name: Yerkad (183) Total Families: 276

• Census 2024

Village Population			Under F	ive Child	
Total	Male	Female	Sex-ratio	Total	Sex-ratio
1084	560	524	936	56	647

Age group	0 to 5	5 to 14	15 to 45	45 to 60	Above 60
No. of individuals	56	128	563	180	157

		Unmar	ried(%)	265(29.44)			Education
				005/00 44			
• Po	opulation	above	14(%):	900(83.03)	Married	(%)	547(60.78)

- Family Planning Operations 252 (39.69%)
- Literacy rate (%): 79.80
 Literacy in Male (%): 87.43
 Literacy in Females (%): 71.80
- In Village 155(56.16%) family's main occupation is farming and 126(45.65%) families having no land or zero agricultural land.

Religion	Hindu	Muslim	Baudh	Other
Families	185	1	89	1
%	67.03	0.36	32.25	0.36

Total families own toilet: 148(53.62%)

Families who use toilet: 138(50.00%)

<u>Caste</u>			
ST-NT: 179 (64.86%)			
SC: 91 (32.97%)			
OBC: 5 (1.81%)			
Other: 1 (0.36%)			

• 219(79.35%) households have electricity.

• Drinking		Well	Handpump	Тар	Reservoir/other
Water Source:	Households (multiple correct)	197	13	78	1
	%	71.38	4.71	28.26	0.36

Households with mobile phone: 203

Education	Male	Female
1 to 4	77	47
5 to 7	44	50
8 to 10	138	113
11 to 12	143	111
Above 12	57	38
Illiterate	66	141
Total	525	500

- Families who use mosquito net (%): 56(20.29).
- Total mosquito nets in the village: 85
- In village total 723 Khat/Baaj are available and per family average is 3.
- Households who own Gotha/Cattle shed

Total	Inside	Outside	
63	9	54	

Ration Card holders
Yellow 86
Orange 150
White 5

128(46.38%) families have Ayushyaman Bharat and

3(1.09%) families have Mahatma Phule scheme card.

• Cooking Fuel

(multiple	correct)
-----------	----------

Fuel type	Challah/Coal	LPG/Electric
Families	249	105
%	90.22	38.04

Livestock

There are total of 222 livestock in Village. (Cow, Buffalo, Chicken, dog, etc)

In Village 131 (47.46%) families don't have single livestock.

Number of families who	As per wealth index in village there are
own following assets	69 (25.00%) (Low/Poorest)
Two-wheeler 50	69 (25.00%) (Second/Poor)
Television 87	64 (23.19%) (Middle/Medium)
Mobile 213	59 (21.38%) (Fourth/Richer)
Fridge 13	15 (5.43%) (Highest/Richest)
	Families.



AROGYA SWARAJ

People's Health in

People's Hand

Village Name: Sursundi (184) Total Families: 166

• Census 2024

Village Population			Under Fi	ive Child	
Total Male Female Sex-ratio		Total	Sex-ratio		
718	368	350	951	45	875

Age group	0 to 5	5 to 14	15 to 45	45 to 60	Above 60
No. of individuals	45	82	374	123	94

•	Population	above	14(%):	591(82.31)	Married	(%)	338(57	.19)
		Unmar	ried(%)	201(34.01)			— •	.

- Family Planning Operations 103 (26.41%)
- Literacy rate (%): 81.32
 Literacy in Male (%): 88.34
 Literacy in Females (%): 73.93
- In Village 116(69.88%) family's main occupation is farming and 49(29.52%) families having no land or zero agricultural land.

Religion	Hindu	Muslim	Baudh	Other
Families	157	2	7	0
%	94.58	1.20	4.22	0.00

Total families own toilet: 117(70.48%)

Families who use toilet: 105(63.25%)

<u>Caste</u>
ST-NT: 122 (73.49%)
SC: 8 (4.82%)
OBC: 32 (19.28%)
Other: 4 (2.41%)

• 141(84.94%) households have electricity.

Well Handpump Тар **Reservoir/other** Drinking • Households Water Source: 95 18 58 0 (multiple correct) % 57.23 10.84 34.94 0.00

Households wit	h
mobile phone:	137

Education	Male	Female
1 to 4	57	42
5 to 7	33	26
8 to 10	80	77
11 to 12	84	63
Above 12	49	33
Illiterate	40	85
Total	343	326

- Families who use mosquito net (%): 92(55.42).
- Total mosquito nets in the village: 181
- In village total 488 Khat/Baaj are available and per family average is 3.
- Households who own Gotha/Cattle shed

Total	Inside	Outside
95	0	95

Ration Card	holders
Yellow 70	
Orange 58	
White 2	

90(54.22%) families have Ayushyaman Bharat and

0(0.00%) families have Mahatma Phule scheme card.

• Cooking Fuel

Fuel type	Challah/Coal	LPG/Electric	
Families	135	72	
%	81.33	43.37	

(multiple correct)

Livestock

There are total of 378 livestock in Village. (Cow, Buffalo, Chicken, dog, etc)

In Village 16 (9.64%) families don't have single livestock.

Number of families who	As per wealth index in village there are			
own following assets	18 (10.84%) (Low/Poorest)			
Two-wheeler 85	21 (12.65%) (Second/Poor)			
Television 79	35 (21.08%) (Middle/Medium)			
Mobile 151	38 (22.89%) (Fourth/Richer)			
Fridge 22	54 (32.53%) (Highest/Richest)			
	Families.			



AROGYA SWARAJ

People's Health in

People's Hand

Households with mobile phone: 201

Female

56

Village Name: Chingli (185) Total Families: 241

• Census 2024

Village Population			Under F	ive Child	
Total Male Female Sex-ratio		Total	Sex-ratio		
963	477	486	1019	43	955

Age group	0 to 5	5 to 14	15 to 45	45 to 60	Above 60
No. of individuals	43	133	488	154	145

		Unmar	ried(%)	203(25.79)			Educatio	n
			• 1/0/)					
•	Population	above	14(%):	787(81.72)	Married	(%)	479(60.86	6)

- Family Planning Operations 137 (23.46%) ٠
- Literacy rate (%): 78.71 Literacy in Male (%): 89.85 Literacy in Females (%): 67.82
- In Village 193(80.08%) family's main occupation is farming and 47(19.50%) families having no land or zero agricultural land.

Religion	Hindu	Muslim	Baudh	Other
Families	241	0	0	0
%	100.00	0.00	0.00	0.00

Total families own toilet: 109(45.23%)

Families who use toilet: 104(43.15%)

5 to 7	46	54
8 to 10	129	96
11 to 12	87	83
Above 12	49	25
Illiterate	46	149
Total	453	463
		1
	• •	

Male

96

1 to 4

<u>Caste</u>						
ST-NT: 135 (56.02%)						
SC: 0 (0.00%)						
OBC: 106 (43.98%)						
Other: 0 (0.00%)						

• 206(85.48%) households have electricity.

•	Drinking		Well	Handpump	Тар	Reservoir/other
	Water Source:	Households (multiple correct)	84	2	170	1
		%	34.85	0.83	70.54	0.41

- Families who use mosquito net (%): 75(31.12). ٠
- Total mosquito nets in the village: 150
- In village total 691 Khat/Baaj are available and per family average is 3. ٠
- Households who own Gotha/Cattle shed ٠

Total	Inside	Outside
93	8	85

Ration Card ho	olders
Yellow 121	
Orange 90	
White 0	

132(54.77%) families have Ayushyaman Bharat and

0(0.00%) families have Mahatma Phule scheme card.

Cooking Fuel •

(multiple correct)

Fuel type	Challah/Coal	LPG/Electric
Families	239	158
%	99.17	65.56

Livestock

There are total of 304 livestock in Village. (Cow, Buffalo, Chicken, dog, etc)

In Village 94 (39.00%) families don't have single livestock.

Number of families who	As per wealth index in village there are
own following assets	34 (14.11%) (Low/Poorest)
Two-wheeler 116	39 (16.18%) (Second/Poor)
Television 103	56 (23.24%) (Middle/Medium)
Mobile 216	70 (29.05%) (Fourth/Richer)
Fridge 23	42 (17.43%) (Highest/Richest)
	Families.



AROGYA SWARAJ

People's Health in

People's Hand

Village Name: Jangda (186) Total Families: 102

• Census 2024

Village Population				Under F	ive Child
Total	Male	Female	Sex-ratio	Total	Sex-ratio
477	241	236	979	34	700

Age group	0 to 5	5 to 14	15 to 45	45 to 60	Above 60
No. of individuals	34	78	234	86	45

•	Population	above	14(%):	365(76.52)	Married	(%)	251(68.77)	
		Unmar	ried(%)	86(23.56)				ĺ

- Family Planning Operations 72 (25.81%)
- <u>Literacy rate (%):</u> 79.86
 Literacy in Male (%): 89.14
 Literacy in Females (%): 70.59
- In Village 97(95.10%) family's main occupation is farming and 5(4.90%) families having no land or zero agricultural land.

Religion	Hindu	Muslim	Baudh	Other
Families	102	0	0	0
%	100.00	0.00	0.00	0.00

Total families own toilet: 72(70.59%)

Families who use toilet: 67(65.69%)

<u>Caste</u>
ST-NT: 98 (96.08%)
SC: 0 (0.00%)
OBC: 3 (2.94%)
Other: 1 (0.98%)
Other: 1 (0.98%)

• 99(97.06%) households have electricity.

Drinking		Well	Handpump	Тар	Reservoir/other
Water Source:	Households (multiple correct)	27	2	91	0
	%	26.47	1.96	89.22	0.00

Households with mobile phone: 87

Education Male Female 1 to 4 51 23 5 to 7 22 34 8 to 10 55 63 11 to 12 37 39 Above 12 18 11 Illiterate 24 65 Total 221 221

- Families who use mosquito net (%): 41(40.20).
- Total mosquito nets in the village: 83
- In village total 349 Khat/Baaj are available and per family average is 3.
- Households who own Gotha/Cattle shed

Total	Inside	Outside
66	1	65

Ration Card	holders
Yellow 61	
Orange 32	
White 0	

87(85.29%) families have Ayushyaman Bharat and

0(0.00%) families have Mahatma Phule scheme card.

• Cooking Fuel

(multiple correct)

Fuel type Challah/Coal		LPG/Electric
Families	81	54
%	79.41	52.94

Livestock

There are total of 240 livestock in Village. (Cow, Buffalo, Chicken, dog, etc)

In Village 24 (23.53%) families don't have single livestock.

Number of families who	As per wealth index in village there are
own following assets	4 (3.92%) (Low/Poorest)
Two-wheeler 59	10 (9.80%) (Second/Poor)
Television 55	16 (15.69%) (Middle/Medium)
Mobile 91	29 (28.43%) (Fourth/Richer)
Fridge 19	43 (42.16%) (Highest/Richest)
	Families.



AROGYA SWARAJ

People's Health in

Households with mobile phone: 51

People's Hand

Village Name: Modebhatti (187) Total Families: 59

• Census 2024

	Village	Under F	ive Child		
Total	Male	Female	Sex-ratio	Total	Sex-ratio
290	137	153	1117	21	909

Age group	0 to 5	5 to 14	15 to 45	45 to 60	Above 60
No. of individuals	21	44	159	43	23

•	Population	above	14(%):	225(77.59)	Married	(%)	137(60.	89)
		Unmar	ried(%)	64(28.44)			_ .	

- Family Planning Operations 44 (27.33%)
- Literacy rate (%): 75.37
 Literacy in Male (%): 83.33
 Literacy in Females (%): 68.31
- In Village 59(100.00%) family's main occupation is farming and 0(0.00%) families having no land or zero agricultural land.

Religion	Religion Hindu		Baudh	Other	
Families	59	0	0	0	
%	100.00	0.00	0.00	0.00	

Total families own toilet: 34(57.63%)

Families who use toilet: 23(38.98%)

<u>Caste</u>					
ST-NT: 59 (100.00	%)				
SC: 0 (0.00%)					
OBC: 0 (0.00%)					
)				
	ST-NT: 59 (100.009 SC: 0 (0.00%) OBC: 0 (0.00%)				

• 57(96.61%) households have electricity.

Drinking		Well	Handpump	Тар	Reservoir/other
Water Source:	Households (multiple correct)	24	20	21	0
	%	40.68	33.90	35.59	0.00

43 23 .89)

Education	Male	Female
1 to 4	27	14
5 to 7	19	15
8 to 10	32	35
11 to 12	21	26
Above 12	6	7
Illiterate	21	45
Total	126	142

- Families who use mosquito net (%): 47(79.66).
- Total mosquito nets in the village: 128
- In village total 224 Khat/Baaj are available and per family average is 4.
- Households who own Gotha/Cattle shed

Total	Inside	Outside
47	40	7

Ration Card	holders
Yellow 35	
Orange 19	
White 0	

36(61.02%) families have Ayushyaman Bharat and

0(0.00%) families have Mahatma Phule scheme card.

• Cooking Fuel

Fuel type	Challah/Coal	LPG/Electric
Families	58	14
%	98.31	23.73

(multiple correct)

Livestock

There are total of 158 livestock in Village. (Cow, Buffalo, Chicken, dog, etc)

In Village 8 (13.56%) families don't have single livestock.

Number of families who	As per wealth index in village there are
own following assets	6 (10.17%) (Low/Poorest)
Two-wheeler 36	11 (18.64%) (Second/Poor)
Television 28	17 (28.81%) (Middle/Medium)
Mobile 54	15 (25.42%) (Fourth/Richer)
Fridge 6	10 (16.95%) (Highest/Richest)
	Families.



AROGYA SWARAJ

People's Health in

People's Hand

Households with mobile phone: 64

Village Name: Sode (188) Total Families: 88

• Census 2024

Village Population			Under F	ive Child	
Total	Male	Female	Sex-ratio	Total	Sex-ratio
375	194	181	933	17	1125

Age group	0 to 5	5 to 14	15 to 45	45 to 60	Above 60
No. of individuals	17	42	189	73	54

•	Population	above	14(%):	316(84.27)	Married	(%)	189(59.81	I)
		Unmar	ried(%)	93(29.43)				

- Family Planning Operations 48 (21.52%)
- Literacy rate (%): 80.17
 Literacy in Male (%): 89.78
 Literacy in Females (%): 69.77
- In Village 69(78.41%) family's main occupation is farming and 16(18.18%) families having no land or zero agricultural land.

Religion	Hindu	Muslim	Baudh	Other
Families	87	0	1	0
%	98.86	0.00	1.14	0.00

Total	familias	own	tailat	58(65.91%)	
TOLAT	lannies	OWII	lonel.	30(03.91%)	

Families who use toilet: 56(63.64%)

Education	Male	Female
1 to 4	24	11
5 to 7	18	17
8 to 10	55	43
11 to 12	45	29
Above 12	25	20
Illiterate	19	52
Total	186	172

I	
	<u>Caste</u>
	ST-NT: 84 (95.45%)
	SC: 1 (1.14%)
	OBC: 1 (1.14%)
	Other: 2 (2.27%)

• 83(94.32%) households have electricity.

		Handpump	Тар	Reservoir/other
Water Source: Household (multiple corre	88	0	0	0
%	100.00	0.00	0.00	0.00

- Families who use mosquito net (%): 25(28.41).
- Total mosquito nets in the village: 57
- In village total 289 Khat/Baaj are available and per family average is 3.
- Households who own Gotha/Cattle shed

Total	Inside	Outside
50	0	50

Ration Card	holders
Yellow 37	
Orange 49	
White 2	

65(73.86%) families have Ayushyaman Bharat and

0(0.00%) families have Mahatma Phule scheme card.

• Cooking Fuel

Fuel type Challah/Coal		LPG/Electric
Families	70	52
%	79.55	59.09

(multiple correct)

Livestock

There are total of 223 livestock in Village. (Cow, Buffalo, Chicken, dog, etc)

In Village 11 (12.50%) families don't have single livestock.

Number of families who	As per wealth index in village there are			
own following assets	9 (10.23%) (Low/Poorest)			
Two-wheeler 35	11 (12.50%) (Second/Poor)			
Television 44	24 (27.27%) (Middle/Medium)			
Mobile 82	18 (20.45%) (Fourth/Richer)			
Fridge 10	26 (29.55%) (Highest/Richest)			
	Families.			



AROGYA SWARAJ

People's Health in

People's Hand

Households with mobile phone: 61

Village Name: Talegaon (189) Total Families: 88

• Census 2024

	Village	e Populatio	Under F	ive Child	
Total	Male	Female	Sex-ratio	Total	Sex-ratio
411	197	214	1086	28	1545

Age group	0 to 5	5 to 14	15 to 45	45 to 60	Above 60
No. of individuals	28	70	194	70	49

•	Population	above	14(%):	313(76.16)	Married	(%)	205(65.5	50)
		Unmar	ried(%)	80(25.56)			_ .	

- Family Planning Operations 63 (27.04%)
- Literacy rate (%): 77.04
 Literacy in Male (%): 81.42
 Literacy in Females (%): 72.96
- In Village 76(86.36%) family's main occupation is farming and 10(11.36%) families having no land or zero agricultural land.

Religion	Hindu	Muslim	Baudh	Other
Families	88	0	0	0
%	100.00	0.00	0.00	0.00

Total families	own	toilet:	47(53.41%)
Total families	own	tonet:	47(33.41%)

Families who use toilet: 47(53.41%)

Education	Male	Female
1 to 4	29	29
5 to 7	20	24
8 to 10	49	59
11 to 12	35	27
Above 12	16	4
Illiterate	34	53
Total	183	196

<u>Caste</u>			
ST-NT: 45 (51.14%)			
SC: 0 (0.00%)			
OBC: 43 (48.86%)			
Other: 0 (0.00%)			

• 75(85.23%) households have electricity.

Water Source: Households 10 46 50 0	other
(multiple correct)	
% 11.36 52.27 56.82 0.00	

- Families who use mosquito net (%): 0(0.00).
- Total mosquito nets in the village: 0
- In village total 284 Khat/Baaj are available and per family average is 3.
- Households who own Gotha/Cattle shed

Total	Inside	Outside
50	0	50

Ration Card	holders
Yellow 49	
Orange 30	
White 2	

45(51.14%) families have Ayushyaman Bharat and

0(0.00%) families have Mahatma Phule scheme card.

• Cooking Fuel

Fuel type	Challah/Coal	LPG/Electric
Families	88	66
%	100.00	75.00

(multiple correct)

Livestock

There are total of 182 livestock in Village. (Cow, Buffalo, Chicken, dog, etc)

In Village 12 (13.64%) families don't have single livestock.

Number of families who	As per wealth index in village there are		
own following assets	10 (11.36%) (Low/Poorest)		
Two-wheeler 51	14 (15.91%) (Second/Poor)		
Television 38	17 (19.32%) (Middle/Medium)		
Mobile 77	19 (21.59%) (Fourth/Richer)		
Fridge 12	28 (31.82%) (Highest/Richest)		
	Families.		



AROGYA SWARAJ

People's Health in

People's Hand

Households with mobile phone: 2

Village Name: Dongarhud (190) Total Families: 8

• Census 2024

Village Population				Under Five Child		
Total Male Female		Sex-ratio	Total	Sex-ratio		
43	24	19	792	3	500	

Age group	0 to 5	5 to 14	15 to 45	45 to 60	Above 60
No. of individuals	3	11	22	3	4

- Population above 14(%): 29(67.44) Married (%) 19(65.52)
 Unmarried(%) 10(34.48)
- Family Planning Operations 3 (15.79%)
- Literacy rate (%): 77.50
 Literacy in Male (%): 77.27
 Literacy in Females (%): 77.78
- In Village 5(62.50%) family's main occupation is farming and 3(37.50%) families having no land or zero agricultural land.

Religion	Hindu	Muslim	Baudh	Other
Families	8	0	0	0
%	100.00	0.00	0.00	0.00

Total families own toilet: 3(37.50%)

Families who use toilet: 3(37.50%)

Education	Male	Female
1 to 4	5	4
5 to 7	3	4
8 to 10	8	6
11 to 12	1	0
Above 12	0	0
Illiterate	5	4
Total	22	18

Caste
ST-NT: 8 (100.00%)
SC: 0 (0.00%) OBC: 0 (0.00%)
OBC: 0 (0.00%)
Other: 0 (0.00%)

• 6(75.00%) households have electricity.

• Drinking		Well	Handpump	Тар	Reservoir/other
Water Source:	Households (multiple correct)	0	0	8	0
	%	0.00	0.00	100.00	0.00

- Families who use mosquito net (%): 0(0.00).
- Total mosquito nets in the village: 0
- In village total 28 Khat/Baaj are available and per family average is 4.
- Households who own Gotha/Cattle shed

Total	Inside	Outside
8	0	8

Ration Card	holders
Yellow 5	
Orange 0	
White 0	

3(37.50%) families have Ayushyaman Bharat and

0(0.00%) families have Mahatma Phule scheme card.

• Cooking Fuel

(multiple correct)

Fuel type	Challah/Coal	LPG/Electric
Families	8	3
%	100.00	37.50

• Livestock

There are total of 32 livestock in Village. (Cow, Buffalo, Chicken, dog, etc)

In Village 0 (0.00%) families don't have single livestock.

Number of families who	As per wealth index in village there are
own following assets	3 (37.50%) (Low/Poorest)
Two-wheeler 5	0 (0.00%) (Second/Poor)
Television 0	5 (62.50%) (Middle/Medium)
Mobile 5	0 (0.00%) (Fourth/Richer)
Fridge 0	0 (0.00%) (Highest/Richest)
	Families.



AROGYA SWARAJ

People's Health in

People's Hand

Village Name: Arjuni (191) Total Families: 24

• Census 2024

Village Population			Under Fi	ive Child	
Total	Male	Female	Sex-ratio	Total	Sex-ratio
105	50	55	1100	11	833

Age group	0 to 5	5 to 14	15 to 45	45 to 60	Above 60
No. of individuals	11	20	44	15	15

- Population above 14(%): 74(70.48) Married (%) 50(67.57)
 Unmarried(%) 14(18.92)
- Family Planning Operations 11 (18.33%)
- <u>Literacy rate (%):</u> 62.77
 Literacy in Male (%): 72.73
 Literacy in Females (%): 54.00
- In Village 22(91.67%) family's main occupation is farming and 1(4.17%) families having no land or zero agricultural land.

Religion	Hindu	Muslim	Baudh	Other
Families	23	0	0	1
%	95.83	0.00	0.00	4.17

Total families own toilet: 10(41.67%)

Families who use toilet: 5(20.83%)

ST-NT: 24 (100.00%)	
SC: 0 (0.00%) OBC: 0 (0.00%)	
OBC: 0 (0.00%)	
Other: 0 (0.00%)	

• 6(25.00%) households have electricity.

• Drinking		Well	Handpump	Тар	Reservoir/other
Water Source:	Households (multiple correct)	0	0	24	0
	%	0.00	0.00	100.00	0.00

Households with mobile phone: 16

mobile phone. 1

Education	Male	Female
1 to 4	6	9
5 to 7	6	6
8 to 10	13	12
11 to 12	6	0
Above 12	1	0
Illiterate	12	23
Total	44	50
Above 12 Illiterate	1 12	0 23

Caste

- Families who use mosquito net (%): 19(79.17).
- Total mosquito nets in the village: 49
- In village total 67 Khat/Baaj are available and per family average is 3.
- Households who own Gotha/Cattle shed

Total	Inside	Outside
18	0	18

Ration C	Card	holders
Yellow	19	
Orange	0	
White 0)	

15(62.50%) families have Ayushyaman Bharat and

0(0.00%) families have Mahatma Phule scheme card.

• Cooking Fuel

Fuel type	Challah/Coal	LPG/Electric	
Families	24	0	
%	100.00	0.00	

(multiple correct)

Livestock

There are total of 74 livestock in Village. (Cow, Buffalo, Chicken, dog, etc)

In Village 3 (12.50%) families don't have single livestock.

Number of families who	As per wealth index in village there are
own following assets	10 (41.67%) (Low/Poorest)
Two-wheeler 9	9 (37.50%) (Second/Poor)
Television 2	3 (12.50%) (Middle/Medium)
Mobile 18	1 (4.17%) (Fourth/Richer)
Fridge 1	1 (4.17%) (Highest/Richest)
	Families.



AROGYA SWARAJ

People's Health in

People's Hand

Village Name: Jewalwahi (192) Total Families: 95

• Census 2024

Village Population				Under F	ive Child
Total	Male	Female	Sex-ratio	Total	Sex-ratio
381	190	191	1005	20	1000

Age group	0 to 5	5 to 14	15 to 45	45 to 60	Above 60
No. of individuals	20	39	208	75	39

•	Population	above	14(%):	322(84.51)	Married	(%)	188(58	.39)
		Unmar	ried(%)	101(31.37)			— • •	.

- Family Planning Operations 68 (30.77%) ٠
- Literacy rate (%): 75.35 Literacy in Male (%): 86.11 Literacy in Females (%): 64.64
- In Village 73(76.84%) family's main occupation is farming and 23(24.21%) families having no land or zero agricultural land.

Religion	Hindu	Muslim	Baudh	Other
Families	95	0	0	0
%	100.00	0.00	0.00	0.00

Total	families	own	toilet [.]	49(5	1 58%)
Total	lannies	0111	ionei.	T J(J	1.00/0	,

Families who use toilet: 36(37.89%)

Education	Male	Female
1 to 4	31	21
5 to 7	20	17
8 to 10	62	45
11 to 12	24	23
Above 12	18	11
Illiterate	25	64
Total	180	181

i.	
	<u>Caste</u>
	ST-NT: 93 (97.89%)
	SC: 0 (0.00%)
	OBC: 2 (2.11%)
	Other: 0 (0.00%)

• 72(75.79%) households have electricity.

• Drinking		Well	Handpump	Тар	Reservoir/other
Water Source:	Households (multiple correct)	58	38	30	0
	%	61.05	40.00	31.58	0.00
	%	61.05	40.00	31.58	0.00

Households with mobile phone: 39

- Families who use mosquito net (%): 64(67.37).
- Total mosquito nets in the village: 148
- In village total 273 Khat/Baaj are available and per family average is 3.
- Households who own Gotha/Cattle shed

Total	Inside	Outside
60	10	50

Ration Card	holders
Yellow 53	
Orange 24	
White 0	

27(28.42%) families have Ayushyaman Bharat and

0(0.00%) families have Mahatma Phule scheme card.

• Cooking Fuel

Fuel type	Challah/Coal	LPG/Electric
Families	95	3
%	100.00	3.16

(multiple correct)

Livestock

There are total of 287 livestock in Village. (Cow, Buffalo, Chicken, dog, etc)

In Village 6 (6.32%) families don't have single livestock.

Number of families who	As per wealth index in village there are
own following assets	20 (21.05%) (Low/Poorest)
Two-wheeler 40	29 (30.53%) (Second/Poor)
Television 21	28 (29.47%) (Middle/Medium)
Mobile 77	15 (15.79%) (Fourth/Richer)
Fridge 2	3 (3.16%) (Highest/Richest)
	Families.



AROGYA SWARAJ

People's Health in

People's Hand

Households with mobile phone: 15

Village Name: Lahan (Zheliya) (193) Total Families: 26

• Census 2024

Village Population		Under F	ive Child		
Total	Male	Female	Sex-ratio	Total	Sex-ratio
140	72	68	944	20	818

Age group	0 to 5	5 to 14	15 to 45	45 to 60	Above 60
No. of individuals	20	30	67	13	10

- Population above 14(%): 90(64.29) Married (%) 66(73.33)
 Unmarried(%) 17(18.89)
- Family Planning Operations 10 (13.70%)
- <u>Literacy rate (%):</u> 68.07
 Literacy in Male (%): 73.33
 Literacy in Females (%): 62.71
- In Village 17(65.38%) family's main occupation is farming and 9(34.62%) families having no land or zero agricultural land.

Religion	Hindu	Muslim	Baudh	Other
Families	26	0	0	0
%	100.00	0.00	0.00	0.00

Total families own toilet: 0(0.00%)

Families who use toilet: 0(0.00%)

Education	Male	Female
1 to 4	13	18
5 to 7	8	6
8 to 10	16	9
11 to 12	5	2
Above 12	1	0
Illiterate	16	22
Total	60	59

Caste
ST-NT: 26 (100.00%)
SC: 0 (0.00%)
OBC: 0 (0.00%)
Other: 0 (0.00%)

• 10(38.46%) households have electricity.

•	Drinking		Well	Handpump	Тар	Reservoir/other
	Water Source:	Households (multiple correct)	11	7	23	0
		%	42.31	26.92	88.46	0.00

- Families who use mosquito net (%): 7(26.92).
- Total mosquito nets in the village: 8
- In village total 73 Khat/Baaj are available and per family average is 3.
- Households who own Gotha/Cattle shed

Total	Inside	Outside
24	1	23

Ration Card	l holders
Yellow 18	
Orange 0	
White 0	

8(30.77%) families have Ayushyaman Bharat and

0(0.00%) families have Mahatma Phule scheme card.

• Cooking Fuel

Fuel type	Challah/Coal	LPG/Electric
Families	26	0
%	100.00	0.00

(multiple correct)

Livestock

There are total of 122 livestock in Village. (Cow, Buffalo, Chicken, dog, etc)

In Village 0 (0.00%) families don't have single livestock.

Number of families who	As per wealth index in village there are
own following assets	22 (84.62%) (Low/Poorest)
Two-wheeler 12	4 (15.38%) (Second/Poor)
Television 0	0 (0.00%) (Middle/Medium)
Mobile 19	0 (0.00%) (Fourth/Richer)
Fridge 0	0 (0.00%) (Highest/Richest)
	Families.



AROGYA SWARAJ

People's Health in

People's Hand

Households with mobile phone: 3

Village Name: Kondekhal (194) Total Families: 6

• Census 2024

Village Population			Under F	ive Child	
Total	Male	Female	Sex-ratio	Total	Sex-ratio
45	24	21	875	2	0

Age group	0 to 5	5 to 14	15 to 45	45 to 60	Above 60
No. of individuals	2	11	25	3	4

- Population above 14(%): 32(71.11) Married (%) 22(68.75)
 Unmarried(%) 7(21.88)
- Family Planning Operations 2 (8.00%)
- Literacy rate (%): 67.44
 Literacy in Male (%): 77.27
 Literacy in Females (%): 57.14
- In Village 6(100.00%) family's main occupation is farming and 0(0.00%) families having no land or zero agricultural land.

Religion	Hindu	Muslim	Baudh	Other
Families	6	0	0	0
%	100.00	0.00	0.00	0.00

Total	families	own	toilet [.]	1(16.67%)	
iutai	lannies		ionei.	1(10.07 /0)	

Families who use toilet: 1(16.67%)

Education	Male	Female
1 to 4	8	4
5 to 7	3	2
8 to 10	5	5
11 to 12	1	1
Above 12	0	0
Illiterate	5	9
Total	22	21

	<u>Caste</u>
S	ST-NT: 5 (83.33%)
S	6C: 0 (0.00%)
С	DBC: 0 (0.00%)
С	Other: 1 (16.67%)

• 6(100.00%) households have electricity.

•	Drinking		Well	Handpump	Тар	Reservoir/other
	Water Source:	Households (multiple correct)	1	3	6	0
		%	16.67	50.00	100.00	0.00

- Families who use mosquito net (%): 2(33.33).
- Total mosquito nets in the village: 3
- In village total 21 Khat/Baaj are available and per family average is 4.
- Households who own Gotha/Cattle shed

Total	Inside	Outside
5	0	5

Ration Card	holders
Yellow 1	
Orange 2	
White 0	

1(16.67%) families have Ayushyaman Bharat and

0(0.00%) families have Mahatma Phule scheme card.

• Cooking Fuel

	-		
(multiple	correct)	

Fuel type Challah/Coal		LPG/Electric
Families	6	0
%	100.00	0.00

Livestock

There are total of 16 livestock in Village. (Cow, Buffalo, Chicken, dog, etc)

In Village 0 (0.00%) families don't have single livestock.

Number of families who	As per wealth index in village there are
own following assets	2 (33.33%) (Low/Poorest)
Two-wheeler 4	3 (50.00%) (Second/Poor)
Television 1	1 (16.67%) (Middle/Medium)
Mobile 6	0 (0.00%) (Fourth/Richer)
Fridge 0	0 (0.00%) (Highest/Richest)
	Families.



AROGYA SWARAJ

People's Health in

People's Hand

Village Name: Dhorgatta (195) Total Families: 89

• Census 2024

Village Population				Under Fi	ive Child
Total	Total Male Female Sex-ratio			Total	Sex-ratio
455	216	239	1106	28	1800

Age group	0 to 5	5 to 14	15 to 45	45 to 60	Above 60
No. of individuals	28	78	244	60	45

•	Population	above	14(%):	349(76.70)	Married	(%)	187(53.58	8)
		Unmar	ried(%)	121(34.67)				

- Family Planning Operations 44 (19.30%)
- <u>Literacy rate (%):</u> 76.94
 Literacy in Male (%): 85.85
 Literacy in Females (%): 68.64
- In Village 81(91.01%) family's main occupation is farming and 8(8.99%) families having no land or zero agricultural land.

Religion	Hindu	Muslim	Baudh	Other
Families	89	0	0	0
%	100.00	0.00	0.00	0.00

Total families own toilet: 30(33.71%)

Families who use toilet: 18(20.22%)

ST-NT: 81 (91.01%)	
SC: 6 (6.74%)	
OBC: 0 (0.00%)	
Other: 2 (2.25%)	

• 74(83.15%) households have electricity.

• Drink	ing		Well	Handpump	Тар	Reservoir/other
Wate	r Source:	Households (multiple correct)	52	7	70	0
		%	58.43	7.87	78.65	0.00

Households with mobile phone: 70

Education Male Female 1 to 4 42 42 5 to 7 41 24 8 to 10 47 51 11 to 12 32 25 Above 12 14 9 29 69 220

Illiterate 29 Total 205

- Families who use mosquito net (%): 84(94.38).
- Total mosquito nets in the village: 214
- In village total 218 Khat/Baaj are available and per family average is 2.
- Households who own Gotha/Cattle shed

Total	Inside	Outside
32	5	27

Ration Card	holders
Yellow 44	
Orange 24	
White 0	

19(21.35%) families have Ayushyaman Bharat and

0(0.00%) families have Mahatma Phule scheme card.

• Cooking Fuel

Fuel type	Challah/Coal	LPG/Electric	
Families	83	16	
%	93.26	17.98	

(multiple correct)

Livestock

There are total of 162 livestock in Village. (Cow, Buffalo, Chicken, dog, etc)

In Village 8 (8.99%) families don't have single livestock.

Number of families who	As per wealth index in village there are
own following assets	22 (24.72%) (Low/Poorest)
Two-wheeler 39	33 (37.08%) (Second/Poor)
Television 30	16 (17.98%) (Middle/Medium)
Mobile 85	10 (11.24%) (Fourth/Richer)
Fridge 6	8 (8.99%) (Highest/Richest)
	Families.



AROGYA SWARAJ

People's Health in

People's Hand

Households with mobile phone: 1

Village Name: Erpundi (196) Total Families: 1

• Census 2024

Village Population				Under F	ive Child
Total	otal Male Female Sex-ratio		Total	Sex-ratio	
9	6	3	500	2	0

Age group	0 to 5	5 to 14	15 to 45	45 to 60	Above 60
No. of individuals	2	0	6	1	0

- Population above 14(%): 7(77.78) Married (%) 4(57.14)
 Unmarried(%) 1(14.29)
- Family Planning Operations 0 (0.00%)
- <u>Literacy rate (%):</u> 71.43
 Literacy in Male (%): 75.00
 Literacy in Females (%): 66.67
- In Village 1(100.00%) family's main occupation is farming and 0(0.00%) families having no land or zero agricultural land.

Religion	Hindu	Muslim	Baudh	Other
Families	1	0	0	0
%	100.00	0.00	0.00	0.00

Total families own toilet: 0(0.00%)

Families who use toilet: 0(0.00%)

Education	Male	Female
1 to 4	0	0
5 to 7	0	1
8 to 10	1	1
11 to 12	2	0
Above 12	0	0
Illiterate	1	1
Total	4	3

<u>Caste</u>
ST-NT: 1 (100.00%)
SC: 0 (0.00%)
OBC: 0 (0.00%)
Other: 0 (0.00%)

• 1(100.00%) households have electricity.

• Drinking		Well	Handpump	Тар	Reservoir/other
Water Source:	Households (multiple correct)	0	0	1	0
	%	0.00	0.00	100.00	0.00

- Families who use mosquito net (%): 0(0.00).
- Total mosquito nets in the village: 0
- In village total 8 Khat/Baaj are available and per family average is 8.
- Households who own Gotha/Cattle shed

Total	Inside	Outside
1	0	1

Ration Card	holders
Yellow 1	
Orange 0	
White 0	

0(0.00%) families have Ayushyaman Bharat and

0(0.00%) families have Mahatma Phule scheme card.

• Cooking Fuel

Fuel type	Challah/Coal	LPG/Electric
Families	1	1
% 100.00		100.00

(multiple correct)

Livestock

There are total of 5 livestock in Village. (Cow, Buffalo, Chicken, dog, etc)

In Village 0 (0.00%) families don't have single livestock.

Number of families who	As per wealth index in village there are			
own following assets	0 (0.00%) (Low/Poorest)			
Two-wheeler 1	0 (0.00%) (Second/Poor)			
Television 1	0 (0.00%) (Middle/Medium)			
Mobile 1	1 (100.00%) (Fourth/Richer)			
Fridge 0	0 (0.00%) (Highest/Richest)			
	Families.			



AROGYA SWARAJ

People's Health in

Households with mobile phone: 22

People's Hand

Village Name: Godlawahi (197) Total Families: 136

• Census 2024

	Village	Under F	ive Child		
Total	Male	Female	Sex-ratio	Total	Sex-ratio
641	343	298	869	45	875

Age group	0 to 5	5 to 14	15 to 45	45 to 60	Above 60
No. of individuals	45	117	294	104	81

		Unmar	ried(%)	140(29.23)			Educat	ion
			• 1/0/)	4 40/00 00)				
•	Population	above	14(%):	479(74.73)	Married	(%)	294(61	.38)

- Family Planning Operations 84 (24.78%)
- <u>Literacy rate (%):</u> 75.67
 Literacy in Male (%): 82.13
 Literacy in Females (%): 68.23
- In Village 112(82.35%) family's main occupation is farming and 23(16.91%) families having no land or zero agricultural land.

1 to 4	70	54
5 to 7	40	42
8 to 10	90	49
11 to 12	34	34
Above 12	28	10
Illiterate	57	88
Total	319	277

Caste

Male

Female

Religion	Hindu	Muslim	Baudh	Other
Families	132	0	4	0
%	97.06	0.00	2.94	0.00

Total families own toilet: 53(38.97%)

Families who use toilet: 43(31.62%)

ST-NT: 123 (90.44%)
SC: 5 (3.68%)
OBC: 3 (2.21%)
Other: 5 (3.68%)

• 119(87.50%) households have electricity.

• [Drinking		Well	Handpump	Тар	Reservoir/other
V	Vater Source:	Households (multiple correct)	125	19	80	0
		%	91.91	13.97	58.82	0.00

- Families who use mosquito net (%): 32(23.53).
- Total mosquito nets in the village: 70
- In village total 500 Khat/Baaj are available and per family average is 4.
- Households who own Gotha/Cattle shed

Total	Inside	Outside
86	1	85

Ration Card holders
Yellow 77
Orange 26
White 0

116(85.29%) families have Ayushyaman Bharat and

0(0.00%) families have Mahatma Phule scheme card.

• Cooking Fuel

Fuel type	Challah/Coal	LPG/Electric
Families	124	40
%	91.18	29.41

(multiple correct)

Livestock

There are total of 381 livestock in Village. (Cow, Buffalo, Chicken, dog, etc)

In Village 30 (22.06%) families don't have single livestock.

Number of families who	As per wealth index in village there are
own following assets	51 (37.50%) (Low/Poorest)
Two-wheeler 55	23 (16.91%) (Second/Poor)
Television 34	25 (18.38%) (Middle/Medium)
Mobile 71	21 (15.44%) (Fourth/Richer)
Fridge 8	16 (11.76%) (Highest/Richest)
	Families.



AROGYA SWARAJ

People's Health in

People's Hand

Village Name: Parsavihir (198) Total Families: 2

• Census 2024

Village Population			Under F	ive Child	
Total	Male	Female	Sex-ratio	Total	Sex-ratio
12	7	5	714	2	0

Age group	0 to 5	5 to 14	15 to 45	45 to 60	Above 60
No. of individuals	2	1	8	1	0

- Population above 14(%): 9(75.00) Married (%) 3(33.33)
 Unmarried(%) 6(66.67)
- Family Planning Operations 2 (66.67%)
- <u>Literacy rate (%):</u> 70.00
 Literacy in Male (%): 80.00
 Literacy in Females (%): 60.00
- In Village 2(100.00%) family's main occupation is farming and 0(0.00%) families having no land or zero agricultural land.

Religion	Hindu	Muslim	Baudh	Other
Families	2	0	0	0
%	100.00	0.00	0.00	0.00

Total families own toilet: 0(0.00%)

Families who use toilet: 0(0.00%)

Education	Male	Female
1 to 4	3	0
5 to 7	0	1
8 to 10	0	2
11 to 12	0	0
Above 12	1	0
Illiterate	1	2
Total	5	5

<u>Caste</u>
ST-NT: 2 (100.00%)
SC: 0 (0.00%)
OBC: 0 (0.00%)
Other: 0 (0.00%)

• 1(50.00%) households have electricity.

Water Source: Households 2 0 0	voir/other
(multiple correct)	0
% 100.00 0.00 0.00 0	0.00

Households with mobile phone: 0

mobile phone:

- Families who use mosquito net (%): 2(100.00).
- Total mosquito nets in the village: 6
- In village total 6 Khat/Baaj are available and per family average is 3.
- Households who own Gotha/Cattle shed

Total	Inside	Outside
2	0	2

Ration Card	holders
Yellow 1	
Orange 0	
White 0	

0(0.00%) families have Ayushyaman Bharat and

0(0.00%) families have Mahatma Phule scheme card.

• Cooking Fuel

(multiple correct)

Fuel type	Challah/Coal	LPG/Electric
Families	2	0
%	100.00	0.00

• Livestock

There are total of 8 livestock in Village. (Cow, Buffalo, Chicken, dog, etc)

In Village 0 (0.00%) families don't have single livestock.

Number of families who	As per wealth index in village there are
own following assets	1 (50.00%) (Low/Poorest)
Two-wheeler 1	0 (0.00%) (Second/Poor)
Television 1	1 (50.00%) (Middle/Medium)
Mobile 1	0 (0.00%) (Fourth/Richer)
Fridge 0	0 (0.00%) (Highest/Richest)
5	Families.



AROGYA SWARAJ

People's Health in

People's Hand

Households with mobile phone: 399

154

118

202

Village Name: Murumgaon (199) Total Families: 476

• Census 2024

	Village	Under F	ive Child		
Total	Male	Female	Sex-ratio	Total	Sex-ratio
2042	1026	1016	990	126	1100

Age group	0 to 5	5 to 14	15 to 45	45 to 60	Above 60
No. of individuals	126	315	1041	362	198

•	Population	above	14(%):	1601(78.40)	Married	(%)	1039	(64.9	0)
		Unmai	rried(%)	420(26.23)		Γ		_	

- Family Planning Operations 282 (23.88%) ٠
- Literacy rate (%): 85.76 Literacy in Male (%): 92.74 Literacy in Females (%): 78.65
- In Village 311(65.34%) family's main occupation is farming and 161(33.82%) families having no land or zero agricultural land.

Religion	Hindu	Muslim	Baudh	Other
Families	395	27	52	2
%	82.98	5.67	10.92	0.42

	00010	
	: 318 (66.81%)	
	69 (14.50%)	
OBC:	43 (9.03%)	
Other:	46 (9.66%)	

• 459(96.43%) households have electricity.

Drinking		Well	Handpump	Тар	Reservoir/other
Water Source:	Households (multiple correct)	25	18	448	0
	%	5.25	3.78	94.12	0.00

d (%) 1039(64.9	0)	
	Education	Male	Female
	1 to 4	158	123
	5 to 7	111	127
	8 to 10	237	222

11 to 12

Above 12

Illiterate

Total		964	946
		<u>Caste</u>	
	ST-NT: 3	18 (66.81)	%)
	SC: 69	(14.50%)	
	OBC: 4	43 (9.03%)	
	A .1		

221

167

70

Total fan	nilies	own	toilet:	386(81.09%)
Families	who	use	toilet:	382(80.25%)

- Families who use mosquito net (%): 436(91.60).
- Total mosquito nets in the village: 1226
- In village total 1403 Khat/Baaj are available and per family average is 3.
- Households who own Gotha/Cattle shed

Total	Inside	Outside
126	0	126

Ration Card holders		
Yellow 275		
Orange 106		
White 26		

335(70.38%) families have Ayushyaman Bharat and

0(0.00%) families have Mahatma Phule scheme card.

• Cooking Fuel

Fuel type	Challah/Coal	LPG/Electric
Families	286	192
%	60.08	40.34

Livestock

There are total of 470 livestock in Village. (Cow, Buffalo, Chicken, dog, etc)

In Village 183 (38.45%) families don't have single livestock.

Number of families who	As per wealth index in village there are
own following assets	25 (5.25%) (Low/Poorest)
Two-wheeler 231	92 (19.33%) (Second/Poor)
Television 259	150 (31.51%) (Middle/Medium)
Mobile 421	100 (21.01%) (Fourth/Richer)
Fridge 58	109 (22.90%) (Highest/Richest)
	Families.



AROGYA SWARAJ

People's Health in

People's Hand

Village Name: Gajamendhi (201) Total Families: 128

• Census 2024

	Village	Under F	ive Child		
Total Male Female Sex-ra		Sex-ratio	Total	Sex-ratio	
684	345	339	983	59	1565

Age group	0 to 5	5 to 14	15 to 45	45 to 60	Above 60
No. of individuals	59	146	313	75	91

•	Population	above	14(%):	479(70.03)	Married	(%)	277(57	.83)
		Unmar	ried(%)	147(30.69)				

- Family Planning Operations 103 (31.02%)
- <u>Literacy rate (%):</u> 66.50
 Literacy in Male (%): 75.39
 Literacy in Females (%): 57.05
- In Village 123(96.09%) family's main occupation is farming and 5(3.91%) families having no land or zero agricultural land.

Religion	Hindu	Muslim	Baudh	Other
Families	121	0	0	7
%	94.53	0.00	0.00	5.47

Total families own toilet: 48(37.50%)

Families who use toilet: 43(33.59%)

ST-NT: 102 (79.69%)SC:0 (0.00%)OBC:26 (20.31%)Other:0 (0.00%)

• 121(94.53%) households have electricity.

•	Drinking		Well	Handpump	Тар	Reservoir/other
	Water Source:	Households (multiple correct)	40	89	80	0
		%	31.25	69.53	62.50	0.00

Households with mobile phone: 83

Education	Male	Female
1 to 4	57	41
5 to 7	39	33
8 to 10	100	66
11 to 12	38	28
Above 12	5	2
Illiterate	78	128
Total	317	298

Caste

- Families who use mosquito net (%): 64(50.00).
- Total mosquito nets in the village: 142
- In village total 332 Khat/Baaj are available and per family average is 3.
- Households who own Gotha/Cattle shed

Total	Inside	Outside
94	3	91

Ration Card	holders
Yellow 88	
Orange 23	
White 0	

70(54.69%) families have Ayushyaman Bharat and

0(0.00%) families have Mahatma Phule scheme card.

• Cooking Fuel

Fuel type	Challah/Coal	LPG/Electric
Families	129	22
%	100.78	17.19

(multiple correct)

Livestock

There are total of 385 livestock in Village. (Cow, Buffalo, Chicken, dog, etc)

In Village 10 (7.81%) families don't have single livestock.

Number of families who	As per wealth index in village there are
own following assets	61 (47.66%) (Low/Poorest)
Two-wheeler 47	32 (25.00%) (Second/Poor)
Television 24	11 (8.59%) (Middle/Medium)
Mobile 86	22 (17.19%) (Fourth/Richer)
Fridge 0	2 (1.56%) (Highest/Richest)
	Families.



AROGYA SWARAJ

People's Health in

People's Hand

Village Name: Morchul (202) Total Families: 52

• Census 2024

	Village	Under Fi	ive Child		
Total Male Female Sex-ratio		Total	Sex-ratio		
310	153	157	1026	30	1308

Age group	0 to 5	5 to 14	15 to 45	45 to 60	Above 60
No. of individuals	30	57	159	40	24

•	Population	above	14(%):	223(71.94)	Married	(%)	135(60	.54)
		Unmar	ried(%)	57(25.56)			— •	

- Family Planning Operations 49 (29.52%) ٠
- Literacy rate (%): 70.00 Literacy in Male (%): 77.14 Literacy in Females (%): 62.86
- In Village 48(92.31%) family's main occupation is farming and 1(1.92%) families having no land or zero agricultural land.

Religion	Hindu	Muslim	Baudh	Other
Families	52	0	0	0
%	100.00	0.00	0.00	0.00

Families	52	0	0	0		SC:	0 (0.00%)
%	100.00	0.00	0.00	0.00		OBC:	0 (0.00%
Total fai	milies ow	n toilet:	20(38 46%)		1	Other:	0 (0.00
	Total families own toilet: 20(38.46%)						

• 52(1 Families who use toilet: 12(23.08%) electricity.

•	Drinking		Well	Handpump	Тар	Reservoir/other
Water	Water Source:	Households (multiple correct)	6	51	1	0
		%	11.54	98.08	1.92	0.00

Households wit	h
mobile phone:	28

Education	Male	Female
1 to 4	33	27
5 to 7	33	18
8 to 10	32	25
11 to 12	9	14
Above 12	1	4
Illiterate	32	52
Total	140	140

Caste

00	.00%) h	ouseholds have
	Other:	0 (0.00%)
	OBC:	0 (0.00%)
		(0.0070)

ST-NT: 52 (100.00%)

- Families who use mosquito net (%): 40(76.92).
- Total mosquito nets in the village: 112
- In village total 164 Khat/Baaj are available and per family average is 3.
- Households who own Gotha/Cattle shed

Total	Inside	Outside
42	3	39

Ration Card	holders
Yellow 39	
Orange 6	
White 0	

10(19.23%) families have Ayushyaman Bharat and

0(0.00%) families have Mahatma Phule scheme card.

• Cooking Fuel

Fuel type	Challah/Coal	LPG/Electric
Families	52	12
%	100.00	23.08

(multiple correct)

Livestock

There are total of 185 livestock in Village. (Cow, Buffalo, Chicken, dog, etc)

In Village 2 (3.85%) families don't have single livestock.

Number of families who	As per wealth index in village there are
own following assets	20 (38.46%) (Low/Poorest)
Two-wheeler 21	18 (34.62%) (Second/Poor)
Television 5	7 (13.46%) (Middle/Medium)
Mobile 42	5 (9.62%) (Fourth/Richer)
Fridge 1	2 (3.85%) (Highest/Richest)
	Families.



AROGYA SWARAJ

People's Health in

People's Hand

Households with mobile phone: 40

Village Name: Kanagadi (203) Total Families: 60

• Census 2024

	Village	Under Fi	ive Child		
Total Male Female Sex-ratio		Total	Sex-ratio		
368	169	199	1178	39	2250

Age group	0 to 5	5 to 14	15 to 45	45 to 60	Above 60
No. of individuals	39	71	181	53	24

•	Population	above	14(%):	258(70.11)	Married	(%)	154(59.69)
		Unmar	ried(%)	81(31.40)			

- Family Planning Operations 28 (15.82%)
- <u>Literacy rate (%):</u> 77.09
 Literacy in Male (%): 84.31
 Literacy in Females (%): 70.59
- In Village 24(40.00%) family's main occupation is farming and 34(56.67%) families having no land or zero agricultural land.

	Ũ			
Religion	Hindu	Muslim	Baudh	Other
Families	59	0	0	1
%	98.33	0.00	0.00	1.67

Total families own toilet: 31(51.67%)

Families who use toilet: 10(16.67%)

Education	Male	Female
1 to 4	35	28
5 to 7	26	31
8 to 10	51	40
11 to 12	17	16
Above 12	0	5
Illiterate	24	50
Total	153	170

Caste
ST-NT: 60 (100.00%)
SC: 0 (0.00%)
OBC: 0 (0.00%)
Other: 0 (0.00%)

• 51(85.00%) households have electricity.

Water Source: Households (multiple correct) 60 0 0 0	•	Drinking		Well	Handpump	Тар	Reservoir/other
		Water Source:		60	0	0	0
% 100.00 0.00 0.00 0.00			%	100.00	0.00	0.00	0.00

- Families who use mosquito net (%): 43(71.67).
- Total mosquito nets in the village: 116
- In village total 166 Khat/Baaj are available and per family average is 3.
- Households who own Gotha/Cattle shed

Total	Inside	Outside
42	3	39

Ration Card holders
Yellow 24
Orange 22
White 0

17(28.33%) families have Ayushyaman Bharat and

0(0.00%) families have Mahatma Phule scheme card.

• Cooking Fuel

Fuel type	Challah/Coal	LPG/Electric
Families	58	3
%	96.67	5.00

(multiple correct)

Livestock

There are total of 192 livestock in Village. (Cow, Buffalo, Chicken, dog, etc)

In Village 3 (5.00%) families don't have single livestock.

Number of families who	As per wealth index in village there are
own following assets	26 (43.33%) (Low/Poorest)
Two-wheeler 20	23 (38.33%) (Second/Poor)
Television 1	7 (11.67%) (Middle/Medium)
Mobile 51	3 (5.00%) (Fourth/Richer)
Fridge 3	1 (1.67%) (Highest/Richest)
	Families.



AROGYA SWARAJ

People's Health in

People's Hand

Households with mobile phone: 4

Village Name: Makdand (204) Total Families: 5

• Census 2024

	Village	e Populatio	n	Under F	ive Child
Total	Male	Female	Sex-ratio	Total	Sex-ratio
40	20	20	1000	3	500

Age group	0 to 5	5 to 14	15 to 45	45 to 60	Above 60
No. of individuals	3	5	25	6	1

- Population above 14(%): 32(80.00) Married (%) 18(56.25)
 Unmarried(%) 14(43.75)
- Family Planning Operations 5 (27.78%)
- Literacy rate (%): 83.33
 Literacy in Male (%): 82.35
 Literacy in Females (%): 84.21
- In Village 3(60.00%) family's main occupation is farming and 2(40.00%) families having no land or zero agricultural land.

Religion	Hindu	Muslim	Baudh	Other
Families	5	0	0	0
%	100.00	0.00	0.00	0.00

Total families own toilet: 3(60.00%)

Families who use toilet: 0(0.00%)

Education	Male	Female
1 to 4	4	2
5 to 7	1	4
8 to 10	5	5
11 to 12	3	3
Above 12	1	2
Illiterate	3	3
Total	17	19

Caste	
ST-NT: 5 (100.00%)	
SC: 0 (0.00%)	
OBC: 0 (0.00%)	
Other: 0 (0.00%)	

• 4(80.00%) households have electricity.

•	Drinking		Well	Handpump	Тар	Reservoir/other
Water Source:	Households (multiple correct)	5	0	0	0	
		%	100.00	0.00	0.00	0.00

- Families who use mosquito net (%): 2(40.00).
- Total mosquito nets in the village: 4
- In village total 19 Khat/Baaj are available and per family average is 4.
- Households who own Gotha/Cattle shed

Total	Inside	Outside
4	0	4

Ration Card	holders
Yellow 1	
Orange 4	
White 0	

0(0.00%) families have Ayushyaman Bharat and

0(0.00%) families have Mahatma Phule scheme card.

• Cooking Fuel

Fuel type Challah/Coal		LPG/Electric
Families	5	2
%	100.00	40.00

(multiple correct)

Livestock

There are total of 28 livestock in Village. (Cow, Buffalo, Chicken, dog, etc)

In Village 0 (0.00%) families don't have single livestock.

Number of families who	As per wealth index in village there are
own following assets	0 (0.00%) (Low/Poorest)
Two-wheeler 5	1 (20.00%) (Second/Poor)
Television 2	1 (20.00%) (Middle/Medium)
Mobile 5	2 (40.00%) (Fourth/Richer)
Fridge 1	1 (20.00%) (Highest/Richest)
	Families.



Village Name: Markegaon (Murum) (205) Total Families: 80

AROGYA SWARAJ

People's Health in

People's Hand

Households with mobile phone: 53

• Census 2024

Village Population			Under Fi	ive Child	
Total	Male	Female	Sex-ratio	Total	Sex-ratio
432	211	221	1047	48	920

Age group	0 to 5	5 to 14	15 to 45	45 to 60	Above 60
No. of individuals	48	86	217	52	29

•	Population	above	14(%):	298(68.98)	Married	(%)	168(56	.38)
		Unmar	ried(%)	94(31.54)				

- Family Planning Operations 16 (7.84%)
- Literacy rate (%): 76.32
 Literacy in Male (%): 85.87
 Literacy in Females (%): 67.35
- In Village 36(45.00%) family's main occupation is farming and 44(55.00%) families having no land or zero agricultural land.

Religion	Hindu	Muslim	Baudh	Other
Families	76	0	3	1
%	95.00	0.00	3.75	1.25

Total	families	own	toilet:	27((33.75%)	
-------	----------	-----	---------	-----	----------	--

Families who use toilet: 11(13.75%)

Education	Male	Female
1 to 4	42	39
5 to 7	37	33
8 to 10	57	43
11 to 12	19	17
Above 12	3	0
Illiterate	26	64
Total	184	196

Caste
ST-NT: 74 (92.50%)
SC: 3 (3.75%)
OBC: 3 (3.75%)
Other: 0 (0.00%)

• 25(31.25%) households have electricity.

• [Drinking		Well	Handpump	Тар	Reservoir/other
V	Vater Source:	Households (multiple correct)	3	30	57	0
		%	3.75	37.50	71.25	0.00

- Families who use mosquito net (%): 30(37.50).
- Total mosquito nets in the village: 63
- In village total 217 Khat/Baaj are available and per family average is 3.
- Households who own Gotha/Cattle shed

Total	Inside	Outside
49	9	40

Ration Card	holders
Yellow 41	
Orange 22	
White 0	

13(16.25%) families have Ayushyaman Bharat and

0(0.00%) families have Mahatma Phule scheme card.

• Cooking Fuel

Fuel type	Challah/Coal	LPG/Electric
Families	80	0
%	100.00	0.00

(multiple correct)

Livestock

There are total of 248 livestock in Village. (Cow, Buffalo, Chicken, dog, etc)

In Village 10 (12.50%) families don't have single livestock.

Number of families who	As per wealth index in village there are			
own following assets	60 (75.00%) (Low/Poorest)			
Two-wheeler 24	13 (16.25%) (Second/Poor)			
Television 4	5 (6.25%) (Middle/Medium)			
Mobile 50	2 (2.50%) (Fourth/Richer)			
Fridge 0	0 (0.00%) (Highest/Richest)			
	Families.			



AROGYA SWARAJ

People's Health in

People's Hand

Households with mobile phone: 19

Village Name: Charwahi (206) Total Families: 29

• Census 2024

Village Population			Under F	ive Child	
Total	Male	Female	Sex-ratio	Total	Sex-ratio
221	118	103	873	23	917

Age group	0 to 5	5 to 14	15 to 45	45 to 60	Above 60
No. of individuals	23	50	109	26	13

- Population above 14(%): 148(66.97) Married (%) 84(56.76)
 Unmarried(%) 50(33.78)
- Family Planning Operations 2 (2.04%)
- Literacy rate (%): 73.74
 Literacy in Male (%): 81.13
 Literacy in Females (%): 65.22
- In Village 29(100.00%) family's main occupation is farming and 0(0.00%) families having no land or zero agricultural land.

Religion	Hindu	Muslim	Baudh	Other
Families	29	0	0	0
%	100.00	0.00	0.00	0.00

Total families own toilet: 6(20.69%)

Families who use toilet: 2(6.90%)

Education	Male	Female
1 to 4	22	24
5 to 7	18	12
8 to 10	38	21
11 to 12	5	1
Above 12	1	0
Illiterate	20	32
Total	106	92

	<u>Caste</u>
	ST-NT: 29 (100.00%)
S	SC: 0 (0.00%)
C	DBC: 0 (0.00%)
C	Other: 0 (0.00%)

• 18(62.07%) households have electricity.

Water Source:Households (multiple correct)100270	other	Reservoir/oth	Тар	Handpump	Well		Drinking	•
		0	27	0	10	Households (multiple correct)	Water Source:	Water Sou
% 34.48 0.00 93.10 0.00		0.00	93.10	0.00	34.48	%		

- Families who use mosquito net (%): 7(24.14).
- Total mosquito nets in the village: 21
- In village total 119 Khat/Baaj are available and per family average is 4.
- Households who own Gotha/Cattle shed

Total	Inside	Outside
10	0	10

Ration Card	holders
Yellow 26	
Orange 0	
White 0	

12(41.38%) families have Ayushyaman Bharat and

0(0.00%) families have Mahatma Phule scheme card.

• Cooking Fuel

(multiple correct)

Fuel type	Challah/Coal	LPG/Electric	
Families	29	1	
%	100.00	3.45	

Livestock

There are total of 123 livestock in Village. (Cow, Buffalo, Chicken, dog, etc)

In Village 1 (3.45%) families don't have single livestock.

Number of families who	As per wealth index in village there are				
own following assets	17 (58.62%) (Low/Poorest)				
Two-wheeler 14	8 (27.59%) (Second/Poor)				
Television 0	4 (13.79%) (Middle/Medium)				
Mobile 25	0 (0.00%) (Fourth/Richer)				
Fridge 0	0 (0.00%) (Highest/Richest)				
	Families.				



AROGYA SWARAJ

People's Health in

Households with mobile phone: 5

People's Hand

Village Name: Murzhar (207) Total Families: 7

• Census 2024

Village Population				Under F	ive Child
Total	Male	Female	Sex-ratio	Total	Sex-ratio
47	22	25	1136	4	3000

Age group	0 to 5	5 to 14	15 to 45	45 to 60	Above 60
No. of individuals	4	7	24	7	5

- Population above 14(%): 36(76.60) Married (%) 15(41.67)
 Unmarried(%) 16(44.44)
- Family Planning Operations 0 (0.00%)
- <u>Literacy rate (%):</u> 65.12
 Literacy in Male (%): 76.19
 Literacy in Females (%): 54.55
- In Village 7(100.00%) family's main occupation is farming and 0(0.00%) families having no land or zero agricultural land.

Religion	Hindu	Muslim	Baudh	Other
Families	7	0	0	0
% 100.00		0.00	0.00	0.00

Total families own toilet: 0(0.00%)

Families who use toilet: 0(0.00%)

Education	Male	Female
1 to 4	3	2
5 to 7	2	3
8 to 10	6	5
11 to 12	5	2
Above 12	0	0
Illiterate	5	10
Total	21	22

Caste	
ST-NT: 7 (100.00%)	
SC: 0 (0.00%)	
OBC: 0 (0.00%)	
Other: 0 (0.00%)	

• 7(100.00%) households have electricity.

• Drinking		Well	Handpump	Тар	Reservoir/other
Water Source:	Households (multiple correct)	0	0	7	0
	%	0.00	0.00	100.00	0.00
			1		

- Families who use mosquito net (%): 7(100.00).
- Total mosquito nets in the village: 26
- In village total 26 Khat/Baaj are available and per family average is 4.
- Households who own Gotha/Cattle shed

Total	Inside	Outside
5	0	5

Ration Card	holders
Yellow 7	
Orange 0	
White 0	

2(28.57%) families have Ayushyaman Bharat and

0(0.00%) families have Mahatma Phule scheme card.

• Cooking Fuel

(multiple correct)

Fuel type	Challah/Coal	LPG/Electric
Families	7	0
%	100.00	0.00

Livestock

There are total of 35 livestock in Village. (Cow, Buffalo, Chicken, dog, etc)

In Village 0 (0.00%) families don't have single livestock.

Number of families who	As per wealth index in village there are
own following assets	2 (28.57%) (Low/Poorest)
Two-wheeler 6	3 (42.86%) (Second/Poor)
Television 0	2 (28.57%) (Middle/Medium)
Mobile 6	0 (0.00%) (Fourth/Richer)
Fridge 0	0 (0.00%) (Highest/Richest)
	Families.



AROGYA SWARAJ

People's Health in

People's Hand

Village Name: Erupatola (208) Total Families: 127

• Census 2024

	Village	Under Five Child			
Total	Male	Female	Sex-ratio	Total	Sex-ratio
504	250	254	1016	32	882

Age group	0 to 5	5 to 14	15 to 45	45 to 60	Above 60
No. of individuals	32	72	227	104	69

•	Population	above	14(%):	400(79.37)	Married	(%)	296(74.00)
		Unmar	ried(%)	78(19.50)			

- Family Planning Operations 129 (40.06%) ٠
- Literacy rate (%): 77.78 Literacy in Male (%): 83.48 Literacy in Females (%): 72.27
- In Village 103(81.10%) family's main occupation is farming and 24(18.90%) families having no land or zero agricultural land.

Religion	Hindu	Muslim	Baudh	Other
Families	110	0	17	0
%	86.61	0.00	13.39	0.00

Total families own toilet: 113(88.98%)

Families who use toilet: 111(87.40%)

1	Fotal	230	23
		<u>Caste</u>	
	ST-NT: 3	2 (25.20	%)
	SC: 17	′ (13.39%)
	OBC:	77 (60.63	%)

1 (0.79%)

• 127(100.00%) households have electricity.

Other:

Water Source: Households 0 112 15	
(multiple correct)	0
% 0.00 88.19 11.81	0.00

Households with mobile phone: 82

Education	Male	Female
1 to 4	40	27
5 to 7	17	21
8 to 10	34	47
11 to 12	77	60
Above 12	24	17
Illiterate	38	66
Total	230	238

- Families who use mosquito net (%): 21(16.54).
- Total mosquito nets in the village: 138
- In village total 397 Khat/Baaj are available and per family average is 3.
- Households who own Gotha/Cattle shed

Total	Inside	Outside
49	0	49

Ration Card	holders
Yellow 68	
Orange 48	
White 2	

71(55.91%) families have Ayushyaman Bharat and

0(0.00%) families have Mahatma Phule scheme card.

• Cooking Fuel

Fue	el type	Challah/Coal	LPG/Electric
Fa	milies	123	4
	%	96.85	3.15

(multiple correct)

Livestock

There are total of 145 livestock in Village. (Cow, Buffalo, Chicken, dog, etc)

In Village 51 (40.16%) families don't have single livestock.

Number of families who	As per wealth index in village there are
own following assets	1 (0.79%) (Low/Poorest)
Two-wheeler 69	19 (14.96%) (Second/Poor)
Television 42	36 (28.35%) (Middle/Medium)
Mobile 107	51 (40.16%) (Fourth/Richer)
Fridge 7	20 (15.75%) (Highest/Richest)
	Families.



Village Name: Muska (Murumgaon) (209) Total Families: 341

AROGYA SWARAJ

People's Health in

People's Hand

Households with mobile phone: 284

• Census 2024

	Village	Under Fi	ive Child		
Total	Male	Female	Sex-ratio	Total	Sex-ratio
1277	652	625	959	100	1041

Age group	0 to 5	5 to 14	15 to 45	45 to 60	Above 60
No. of individuals	100	152	652	207	166

		Unmar	ried(%)	267(26.05)		Γ	Education	
•	Population	above	14(%):	1025(80.27)	Married	(%)	656(64.00))

- Family Planning Operations 216 (28.50%) ٠
- Literacy rate (%): 83.93 Literacy in Male (%): 92.99 Literacy in Females (%): 74.43
- In Village 238(69.79%) family's main occupation is farming and 101(29.62%) families having no land or zero agricultural land.

Religion	Hindu	Muslim	Baudh	Other
Families	316	1	24	0
%	92.67	0.29	7.04	0.00

Total families own toilet: 164(48.09%)

Families who use toilet: 158(46.33%)

1 to 4	117	73
5 to 7	71	55
8 to 10	108	136
11 to 12	184	120
Above 12	76	41
Illiterate	42	146
Total	599	571

Male

Female

Caste
ST-NT: 230 (67.45%)
SC: 32 (9.38%)
OBC: 79 (23.17%)
Other: 0 (0.00%)

• 331(97.07%) households have electricity.

• Drinking		Well	Handpump	Тар	Reservoir/other
Water Source:	Households (multiple correct)	288	1	52	0
	%	84.46	0.29	15.25	0.00

- Families who use mosquito net (%): 182(53.37).
- Total mosquito nets in the village: 292
- In village total 952 Khat/Baaj are available and per family average is 3.
- Households who own Gotha/Cattle shed

Total	Inside	Outside
174	0	174

Ration Card holders
Yellow 139
Orange 167
White 0

148(43.40%) families have Ayushyaman Bharat and

4(1.17%) families have Mahatma Phule scheme card.

• Cooking Fuel

(multiple	correct)	

Fuel type	Challah/Coal	LPG/Electric
Families	339	210
%	99.41	61.58

Livestock

There are total of 614 livestock in Village. (Cow, Buffalo, Chicken, dog, etc)

In Village 88 (25.81%) families don't have single livestock.

Number of families who	As per wealth index in village there are
own following assets	33 (9.68%) (Low/Poorest)
Two-wheeler 136	67 (19.65%) (Second/Poor)
Television 140	73 (21.41%) (Middle/Medium)
Mobile 312	92 (26.98%) (Fourth/Richer)
Fridge 23	76 (22.29%) (Highest/Richest)
	Families.



AROGYA SWARAJ

People's Health in

People's Hand

Households with mobile phone: 26

Village Name: Saygaon (210) Total Families: 32

• Census 2024

Village Population			Under Fi	ive Child	
Total	Male	Female	Sex-ratio	Total	Sex-ratio
172	71	101	1423	14	3667

Age group	0 to 5	5 to 14	15 to 45	45 to 60	Above 60
No. of individuals	14	33	90	22	13

- Population above 14(%): 125(72.67) Married (%) 74(59.20)
 Unmarried(%) 38(30.40)
- Family Planning Operations 22 (25.29%)
- Literacy rate (%): 84.18
 Literacy in Male (%): 89.71
 Literacy in Females (%): 80.00
- In Village 30(93.75%) family's main occupation is farming and 2(6.25%) families having no land or zero agricultural land.

Religion	Hindu	Muslim	Baudh	Other
Families	32	0	0	0
%	100.00	0.00	0.00	0.00

Total famili		10:101	10/07 500/)
Total familie	es own	tollet:	12(37.50%)

Families who use toilet: 12(37.50%)

Education	Male	Female
1 to 4	9	17
5 to 7	12	19
8 to 10	24	22
11 to 12	14	13
Above 12	2	1
Illiterate	7	18
Total	68	90

Caste
ST-NT: 30 (93.75%)
SC: 0 (0.00%)
OBC: 1 (3.13%)
Other: 1 (3.13%)

• 21(65.63%) households have electricity.

Water Source:Households (multiple correct)11300	• Drinking		Well	Handpump	Тар	Reservoir/other
	Water Source:		1	1	30	0
% 3.13 3.13 93.75 0.00		%	3.13	3.13	93.75	0.00

- Families who use mosquito net (%): 0(0.00).
- Total mosquito nets in the village: 0
- In village total 107 Khat/Baaj are available and per family average is 3.
- Households who own Gotha/Cattle shed

Total	Inside	Outside
26	3	23

Ration Card	holders
Yellow 20	
Orange 9	
White 0	

19(59.38%) families have Ayushyaman Bharat and

0(0.00%) families have Mahatma Phule scheme card.

• Cooking Fuel

Fuel type	Challah/Coal	LPG/Electric
Families	32	7
%	100.00	21.88

(multiple correct)

Livestock

There are total of 110 livestock in Village. (Cow, Buffalo, Chicken, dog, etc)

In Village 1 (3.13%) families don't have single livestock.

Number of families who	As per wealth index in village there are	
own following assets	5 (15.63%) (Low/Poorest)	
Two-wheeler 13	12 (37.50%) (Second/Poor)	
Television 6	7 (21.88%) (Middle/Medium)	
Mobile 28	8 (25.00%) (Fourth/Richer)	
Fridge 0	0 (0.00%) (Highest/Richest)	
	Families.	



AROGYA SWARAJ

People's Health in

Households with mobile phone: 17

People's Hand

Village Name: Bhatmaryan (211) Total Families: 25

• Census 2024

	Village	Under F	ive Child		
Total	Male	Female	Sex-ratio	Total	Sex-ratio
140	78	62	795	14	400

Age group	0 to 5	5 to 14	15 to 45	45 to 60	Above 60
No. of individuals	14	25	74	20	7

•	Population	above	14(%):	101(72.14)	Married	(%)	65(64.	36)
		Unmai	ried(%)	32(31.68)				

- Family Planning Operations 10 (14.49%)
- Literacy rate (%): 80.16
 Literacy in Male (%): 85.29
 Literacy in Females (%): 74.14
- In Village 25(100.00%) family's main occupation is farming and 0(0.00%) families having no land or zero agricultural land.

Religion	Hindu	Muslim	Baudh	Other
Families	25	0	0	0
%	100.00	0.00	0.00	0.00

Total families own toilet: 3(12.00%)

Families who use toilet: 0(0.00%)

Education	Male	Female
1 to 4	13	6
5 to 7	11	10
8 to 10	19	17
11 to 12	13	10
Above 12	2	0
Illiterate	10	15
Total	68	58

	<u>Caste</u>
	NT: 25 (100.00%)
SC:	0 (0.00%)
OBC	: 0 (0.00%)
Othe	er: 0 (0.00%)

• 21(84.00%) households have electricity.

Water Source: Households		
(multiple correct)	25	0
% 16.00 0.0	00 100.00	0.00

- Families who use mosquito net (%): 6(24.00).
- Total mosquito nets in the village: 12
- In village total 75 Khat/Baaj are available and per family average is 3.
- Households who own Gotha/Cattle shed

Total	Inside	Outside
9	0	9

Ration Card	holders
Yellow 17	
Orange 0	
White 0	

1(4.00%) families have Ayushyaman Bharat and

0(0.00%) families have Mahatma Phule scheme card.

• Cooking Fuel

Fuel type	Challah/Coal	LPG/Electric
Families	25	1
%	100.00	4.00

(multiple correct)

Livestock

There are total of 92 livestock in Village. (Cow, Buffalo, Chicken, dog, etc)

In Village 1 (4.00%) families don't have single livestock.

Number of families who	As per wealth index in village there are		
own following assets	13 (52.00%) (Low/Poorest)		
Two-wheeler 13	5 (20.00%) (Second/Poor)		
Television 4	5 (20.00%) (Middle/Medium)		
Mobile 20	2 (8.00%) (Fourth/Richer)		
Fridge 0	0 (0.00%) (Highest/Richest)		
	Families.		



AROGYA SWARAJ

People's Health in

People's Hand

Households with mobile phone: 360

Village Name: Rangi (212) Total Families: 490

• Census 2024

	Village Population			Under Fi	ive Child
Total	Male	Female	Sex-ratio	Total	Sex-ratio
1874	952	922	968	129	870

Age group	0 to 5	5 to 14	15 to 45	45 to 60	Above 60
No. of individuals	129	238	870	382	255

•	Population	above	14(%):	1507(80.42)	Married	(%)	1002	(66.4	9)
		Unmai	rried(%)	343(22.76)		Γ		_	

- Family Planning Operations 439 (37.71%)
- <u>Literacy rate (%):</u> 82.57
 Literacy in Male (%): 89.99
 Literacy in Females (%): 74.97
- In Village 281(57.35%) family's main occupation is farming and 177(36.12%) families having no land or zero agricultural land.

Religion	Hindu	Muslim	Baudh	Other
Families	428	19	43	0
%	87.35	3.88	8.78	0.00

Total families own toilet: 467(95.31%)

Families who use toilet: 458(93.47%)

Caste		
ST-NT: 233 (47.55%)		
SC: 47 (9.59%)		
OBC: 150 (30.61%)		
Other: 60 (12.24%)		

• 486(99.18%) households have electricity.

•	Drinking		Well	Handpump	Тар	Reservoir/other
	Water Source:	Households (multiple correct)	27	75	428	0
		%	5.51	15.31	87.35	0.00

Education	Male	Female
1 to 4	131	97
5 to 7	65	68
8 to 10	223	222
11 to 12	260	164
Above 12	112	93
Illiterate	88	215
Total	879	859

- Families who use mosquito net (%): 357(72.86).
- Total mosquito nets in the village: 709
- In village total 1812 Khat/Baaj are available and per family average is 4.
- Households who own Gotha/Cattle shed

Total	Inside	Outside
101	1	100

Ration Card holders
Yellow 232
Orange 192
White 25

345(70.41%) families have Ayushyaman Bharat and

0(0.00%) families have Mahatma Phule scheme card.

• Cooking Fuel

Fuel type		Challah/Coal	LPG/Electric
	Families	31	464
	%	6.33	94.69

(multiple correct)

Livestock

There are total of 487 livestock in Village. (Cow, Buffalo, Chicken, dog, etc)

In Village 189 (38.57%) families don't have single livestock.

Number of families who	As per wealth index in village there are		
own following assets	4 (0.82%) (Low/Poorest)		
Two-wheeler 247	8 (1.63%) (Second/Poor)		
Television 299	23 (4.69%) (Middle/Medium)		
Mobile 416	98 (20.00%) (Fourth/Richer)		
Fridge 85	357 (72.86%) (Highest/Richest)		
	Families.		



AROGYA SWARAJ

People's Health in

People's Hand

Village Name: Deulgaon (213) Total Families: 51

• Census 2024

	Village	Under F	ive Child		
Total	Total Male Female Sex-ratio		Total	Sex-ratio	
191	95	96	1011	8	143

Age group	0 to 5	5 to 14	15 to 45	45 to 60	Above 60
No. of individuals	8	23	102	28	30

•	Population	above	14(%):	160(83.77)	Married	(%)	110(68.7	75)
		Unmar	ried(%)	35(21.88)			_	

- Family Planning Operations 40 (32.00%)
- <u>Literacy rate (%):</u> 81.97
 Literacy in Male (%): 89.77
 Literacy in Females (%): 74.74
- In Village 42(82.35%) family's main occupation is farming and 9(17.65%) families having no land or zero agricultural land.

Religion	Hindu	Muslim	Baudh	Other
Families	51	0	0	0
%	100.00	0.00	0.00	0.00

Total families own toilet: 29(56.86%)

Families who use toilet: 27(52.94%)

			(76.47%)
	SC:	0 (0.	00%)
	OBC:	12	(23.53%)
I	Other:	0	(0.00%)

• 45(88.24%) households have electricity.

•	Drinking		Well	Handpump	Тар	Reservoir/other
Water Source:	Water Source:	Households (multiple correct)	51	0	3	0
		%	100.00	0.00	5.88	0.00

Households with mobile phone: 35

Education Male Female 1 to 4 13 12 5 to 7 9 7 8 to 10 24 31 11 to 12 26 15 Above 12 7 6 Illiterate 9 24 Total 95 88

Caste

- Families who use mosquito net (%): 18(35.29). ٠
- Total mosquito nets in the village: 29
- In village total 139 Khat/Baaj are available and per family average is 3. ٠
- Households who own Gotha/Cattle shed ٠

Total	Inside	Outside
27	3	24

Government schemes beneficiaries: •

Ration Card holders
Yellow 34
Orange 15
White 0

48(94.12%) families have Ayushyaman Bharat and

0(0.00%) families have Mahatma Phule scheme card.

Cooking Fuel •

(multiple correct)

Fuel type	Challah/Coal	LPG/Electric	
Families	45	34	
%	88.24	66.67	

Livestock

There are total of 100 livestock in Village. (Cow, Buffalo, Chicken, dog, etc)

In Village 13 (25.49%) families don't have single livestock.

Number of families who	As per wealth index in village there are
own following assets	7 (13.73%) (Low/Poorest)
Two-wheeler 23	8 (15.69%) (Second/Poor)
Television 27	11 (21.57%) (Middle/Medium)
Mobile 38	8 (15.69%) (Fourth/Richer)
Fridge 4	17 (33.33%) (Highest/Richest)
	Families.



AROGYA SWARAJ

People's Health in

People's Hand

Households with mobile phone: 4

Village Name: Shivagatha (214) Total Families: 7

• Census 2024

Village Population				Under F	ive Child
Total	Total Male Female Sex-ratio		Total	Sex-ratio	
27	15	12	800	4	1000

Age group	0 to 5	5 to 14	15 to 45	45 to 60	Above 60
No. of individuals	4	4	14	2	3

- Population above 14(%): 19(70.37) Married (%) 16(84.21)
 Unmarried(%) 2(10.53)
- Family Planning Operations 1 (5.88%)
- Literacy rate (%): 66.67
 Literacy in Male (%): 63.64
 Literacy in Females (%): 70.00
- In Village 4(57.14%) family's main occupation is farming and 3(42.86%) families having no land or zero agricultural land.

Religion	Hindu	Muslim Baudh		Other	
Families	7	0	0	0	
%	100.00	0.00	0.00	0.00	

Total families own toilet: 3(42.86%)

Families who use toilet: 2(28.57%)

Education	Male	Female
1 to 4	2	3
5 to 7	0	3
8 to 10	4	1
11 to 12	1	0
Above 12	0	0
Illiterate	4	3
Total	11	10

Caste
ST-NT: 7 (100.00%)
SC: 0 (0.00%)
OBC: 0 (0.00%)
Other: 0 (0.00%)

• 6(85.71%) households have electricity.

•	Drinking		Well	Handpump	Тар	Reservoir/other
	Water Source:	Households (multiple correct)	0	0	7	0
		%	0.00	0.00	100.00	0.00
						•

- Families who use mosquito net (%): 5(71.43).
- Total mosquito nets in the village: 12
- In village total 14 Khat/Baaj are available and per family average is 2.
- Households who own Gotha/Cattle shed

Total	Inside	Outside
0	0	0

Ration Card	holders
Yellow 4	
Orange 0	
White 0	

1(14.29%) families have Ayushyaman Bharat and

0(0.00%) families have Mahatma Phule scheme card.

• Cooking Fuel

Fuel type	Challah/Coal	LPG/Electric
Families	7	1
%	100.00	14.29

(multiple correct)

Livestock

There are total of 7 livestock in Village. (Cow, Buffalo, Chicken, dog, etc)

In Village 3 (42.86%) families don't have single livestock.

Number of families who	As per wealth index in village there are
own following assets	6 (85.71%) (Low/Poorest)
Two-wheeler 4	1 (14.29%) (Second/Poor)
Television 0	0 (0.00%) (Middle/Medium)
Mobile 4	0 (0.00%) (Fourth/Richer)
Fridge 0	0 (0.00%) (Highest/Richest)
	Families.



AROGYA SWARAJ

People's Health in

People's Hand

Village Name: Karwafa (215) Total Families: 404

• Census 2024

Village Population			Under Fi	ive Child	
Total Male Female Sex-ratio		Total	Sex-ratio		
1597	808	789	976	81	723

Age group	0 to 5	5 to 14	15 to 45	45 to 60	Above 60
No. of individuals	81	208	786	312	210

•	Population	above	14(%):	1308(81.90)	Married	(%)	875(66.90))
		Unmar	rried(%)	301(23.01)		Γ			

- Family Planning Operations 316 (31.38%)
- <u>Literacy rate (%):</u> 80.69
 Literacy in Male (%): 90.92
 Literacy in Females (%): 70.35
- In Village 254(62.87%) family's main occupation is farming and 136(33.66%) families having no land or zero agricultural land.

Religion	Hindu	Muslim	Muslim Baudh	
Families	331	31	41	1
%	81.93	7.67	10.15	0.25

Total families own toilet: 311(76.98%)

Families who use toilet: 285(70.54%)

<u>Caste</u>		
ST-NT: 74 (18.32%) SC: 52 (12.87%) OBC: 236 (58.42%)		
SC: 52 (12.87%)		
OBC: 236 (58.42%)		
Other: 42 (10.40%)		

• 400(99.01%) households have electricity.

Г

•	Drinking		Well	Handpump	Тар	Reservoir/other
	Water Source:	Households (multiple correct)	50	88	335	0
		%	12.38	21.78	82.92	0.00

mobile phone: 305

Households with

Education	Male	Female
1 to 4	151	94
5 to 7	95	90
8 to 10	172	163
11 to 12	190	126
Above 12	83	56
Illiterate	69	223
Total	760	752

- Families who use mosquito net (%): 83(20.54).
- Total mosquito nets in the village: 371
- In village total 1301 Khat/Baaj are available and per family average is 3.
- Households who own Gotha/Cattle shed

Total	Inside	Outside
143	38	105

Ration Card holders
Yellow 247
Orange 101
White 1

156(38.61%) families have Ayushyaman Bharat and

2(0.50%) families have Mahatma Phule scheme card.

• Cooking Fuel

Fuel type	Challah/Coal	LPG/Electric
Families	338	322
%	83.66	79.70

Livestock

There are total of 457 livestock in Village. (Cow, Buffalo, Chicken, dog, etc)

In Village 144 (35.64%) families don't have single livestock.

Number of families who	As per wealth index in village there are
own following assets	9 (2.23%) (Low/Poorest)
Two-wheeler 226	20 (4.95%) (Second/Poor)
Television 283	42 (10.40%) (Middle/Medium)
Mobile 359	149 (36.88%) (Fourth/Richer)
Fridge 77	184 (45.54%) (Highest/Richest)
	Families.



AROGYA SWARAJ

People's Health in

Households with mobile phone: 21

People's Hand

Village Name: Navegaon (216) Total Families: 29

• Census 2024

	Village	e Populatio	Under F	ive Child	
Total	Male	Female	Sex-ratio	Total	Sex-ratio
150	75	75	1000	8	1000

Age group	0 to 5	5 to 14	15 to 45	45 to 60	Above 60
No. of individuals	8	24	82	21	15

- Population above 14(%): 118(78.67) Married (%) 73(61.86)
 Unmarried(%) 35(29.66)
- Family Planning Operations 15 (18.07%)
- <u>Literacy rate (%):</u> 71.13
 Literacy in Male (%): 76.06
 Literacy in Females (%): 66.20
- In Village 25(86.21%) family's main occupation is farming and 4(13.79%) families having no land or zero agricultural land.

Religion	Hindu	Muslim	Baudh	Other
Families	29	0	0	0
%	100.00	0.00	0.00	0.00

Total families own toilet: 3(10.34%)

Families who use toilet: 0(0.00%)

Education	Male	Female
1 to 4	13	7
5 to 7	3	10
8 to 10	19	18
11 to 12	14	10
Above 12	5	2
Illiterate	17	24
Total	71	71

<u>Caste</u>
ST-NT: 28 (96.55%)
SC: 1 (3.45%)
OBC: 0 (0.00%)
Other: 0 (0.00%)

• 23(79.31%) households have electricity.

• Drink	king		Well	Handpump	Тар	Reservoir/other
Water Source:	Households (multiple correct)	5	1	23	0	
		%	17.24	3.45	79.31	0.00

- Families who use mosquito net (%): 24(82.76).
- Total mosquito nets in the village: 88
- In village total 105 Khat/Baaj are available and per family average is 4.
- Households who own Gotha/Cattle shed

Total	Inside	Outside
18	2	16

Ration C	ard	holders
Yellow 1	3	
Orange	8	
White 1		

8(27.59%) families have Ayushyaman Bharat and

0(0.00%) families have Mahatma Phule scheme card.

• Cooking Fuel

Fuel type	Challah/Coal	LPG/Electric
Families	25 5	
%	86.21	17.24

(multiple correct)

Livestock

There are total of 83 livestock in Village. (Cow, Buffalo, Chicken, dog, etc)

In Village 1 (3.45%) families don't have single livestock.

Number of families who	As per wealth index in village there are
own following assets	10 (34.48%) (Low/Poorest)
Two-wheeler 18	7 (24.14%) (Second/Poor)
Television 8	6 (20.69%) (Middle/Medium)
Mobile 23	5 (17.24%) (Fourth/Richer)
Fridge 0	1 (3.45%) (Highest/Richest)
	Families.



AROGYA SWARAJ

People's Health in

People's Hand

Households with mobile phone: 8

Village Name: Gaydongri (217) Total Families: 15

• Census 2024

Village Population				Under Fi	ive Child
Total Male Female		Sex-ratio	Total Sex-ra		
86	43	43	1000	10	667

Age group	0 to 5	5 to 14	15 to 45	45 to 60	Above 60
No. of individuals	10	17	35	20	4

- Population above 14(%): 59(68.60) Married (%) 40(67.80)
 Unmarried(%) 15(25.42)
- Family Planning Operations 14 (31.82%)
- <u>Literacy rate (%):</u> 59.21
 Literacy in Male (%): 62.16
 Literacy in Females (%): 56.41
- In Village 15(100.00%) family's main occupation is farming and 0(0.00%) families having no land or zero agricultural land.

Religion	Hindu	Muslim	Baudh	Other	
Families 15		0	0	0	
%	100.00	0.00	0.00	0.00	

Total families own toilet: 1(6.67%)

Families who use toilet: 0(0.00%)

Education	Male	Female
1 to 4	8	10
5 to 7	6	4
8 to 10	9	7
11 to 12	0	1
Above 12	0	0
Illiterate	14	17
Total	37	39

Caste	
ST-NT: 15 (100.00%)	
SC: 0 (0.00%)	
OBC: 0 (0.00%)	
Other: 0 (0.00%)	

• 10(66.67%) households have electricity.

•	Drinking		Well	Handpump	Тар	Reservoir/other
	Water Source:	Households (multiple correct)	4	2	9	0
		%	26.67	13.33	60.00	0.00
		70	20.07	10.00	00.00	0.00

- Families who use mosquito net (%): 4(26.67).
- Total mosquito nets in the village: 10
- In village total 59 Khat/Baaj are available and per family average is 4.
- Households who own Gotha/Cattle shed

Total	Inside	Outside
12	1	11

Ration Card	holders
Yellow 7	
Orange 4	
White 3	

9(60.00%) families have Ayushyaman Bharat and

0(0.00%) families have Mahatma Phule scheme card.

• Cooking Fuel

Fuel type	Challah/Coal	LPG/Electric
Families	15	0
%	100.00	0.00

(multiple correct)

Livestock

There are total of 56 livestock in Village. (Cow, Buffalo, Chicken, dog, etc)

In Village 1 (6.67%) families don't have single livestock.

Number of families who	As per wealth index in village there are
own following assets	6 (40.00%) (Low/Poorest)
Two-wheeler 9	2 (13.33%) (Second/Poor)
Television 3	4 (26.67%) (Middle/Medium)
Mobile 12	2 (13.33%) (Fourth/Richer)
Fridge 0	1 (6.67%) (Highest/Richest)
	Families.



AROGYA SWARAJ

People's Health in

Households with mobile phone: 161

Male

63

44

100

80

Female

46

42

93

65

29

121

396

People's Hand

Village Name: Jambhali (218) Total Families: 198

• Census 2024

Village Population				Under Fi	ive Child
Total	Male	Female	Sex-ratio	Total	Sex-ratio
815	396	419	1058	53	767

Age group	0 to 5	5 to 14	15 to 45	45 to 60	Above 60
No. of individuals	53	96	413	167	86

	Unmar	ried(%)	177(26.58)			Education	
		• 1/0/)	477/00 50)				
Population	above	14(%):	666(81.72)	Married	(%)	420(63.06)
F	Population	•			Population above 14(%): 666(81.72) Married Unmarried(%) 177(26.58)		Population above 14(%): 666(81.72) Married (%) 420(63.06 Unmarried(%) 177(26.58)

- Family Planning Operations 153 (31.29%)
- <u>Literacy rate (%):</u> 78.35
 Literacy in Male (%): 87.98
 Literacy in Females (%): 69.44
- In Village 164(82.83%) family's main occupation is farming and 33(16.67%) families having no land or zero agricultural land.

	Above 12	35	
	Illiterate	44	
families	Total	366	
d.		<u> </u>	
0.1		<u>Caste</u>	
Other			

1 to 4

5 to 7

8 to 10

11 to 12

Religion	Hindu	Muslim	Baudh	Other
Families	186	0	12	0
%	93.94	0.00	6.06	0.00

04310				
ST-NT:	131 (66.16%)			
SC:	12 (6.06%)			
OBC:	53 (26.77%)			
Other:	2 (1.01%)			

Total families own toilet: 120(60.61%) Families who use toilet: 119(60.10%)

• 185(93.43%) households have electricity.

• Drinking		Well	Handpump	Тар	Reservoir/other
Water Source:	Households (multiple correct)	198	2	193	0
	%	100.00	1.01	97.47	0.00
			1		1

- Families who use mosquito net (%): 55(27.78).
- Total mosquito nets in the village: 109
- In village total 565 Khat/Baaj are available and per family average is 3.
- Households who own Gotha/Cattle shed

Total	Inside	Outside
115	50	65

Ration Card holders
Yellow 143
Orange 37
White 0

155(78.28%) families have Ayushyaman Bharat and

0(0.00%) families have Mahatma Phule scheme card.

• Cooking Fuel

Fuel type	Challah/Coal	LPG/Electric
Families	197	184
%	99.49	92.93

(multiple correct)

Livestock

There are total of 396 livestock in Village. (Cow, Buffalo, Chicken, dog, etc)

In Village 19 (9.60%) families don't have single livestock.

Number of families who	As per wealth index in village there are	
own following assets	11 (5.56%) (Low/Poorest)	
Two-wheeler 105	21 (10.61%) (Second/Poor)	
Television 134	39 (19.70%) (Middle/Medium)	
Mobile 174	92 (46.46%) (Fourth/Richer)	
Fridge 29	35 (17.68%) (Highest/Richest)	
	Families.	



AROGYA SWARAJ

People's Health in

People's Hand

Households with mobile phone: 53

Village Name: Jambhali Tola (219) Total Families: 67

• Census 2024

Village Population			Under F	ive Child	
Total Male Female Sex-ratio		Total	Sex-ratio		
259	128	131	1023	8	600

Age group	0 to 5	5 to 14	15 to 45	45 to 60	Above 60
No. of individuals	8	49	135	37	30

- Population above 14(%): 202(77.99) Married (%) 118(58.42)
 Unmarried(%) 57(28.22)
- Family Planning Operations 41 (28.28%)
- <u>Literacy rate (%):</u> 76.40
 Literacy in Male (%): 80.49
 Literacy in Females (%): 72.44
- In Village 52(77.61%) family's main occupation is farming and 15(22.39%) families having no land or zero agricultural land.

Religion	Hindu	Muslim	Baudh	Other
Families	38	0	29	0
%	56.72	0.00	43.28	0.00

Total families own toilet: 25(37.31%)

Families who use toilet: 25(37.31%)

Education	Male	Female
1 to 4	18	21
5 to 7	13	14
8 to 10	25	32
11 to 12	28	15
Above 12	15	10
Illiterate	24	35
Total	123	127

Caste
ST-NT: 34 (50.75%)
SC: 29 (43.28%)
OBC: 4 (5.97%)
Other: 0 (0.00%)

• 61(91.04%) households have electricity.

• Drinking			Well	Handpump	Тар	Reservoir/other
Water So	urce:	Households (multiple correct)	11	56	64	0
		%	16.42	83.58	95.52	0.00

- Families who use mosquito net (%): 40(59.70).
- Total mosquito nets in the village: 78
- In village total 183 Khat/Baaj are available and per family average is 3.
- Households who own Gotha/Cattle shed

Total	Inside	Outside
18	2	16

Ration Card ho	lders
Yellow 35	
Orange 20	
White 1	

30(44.78%) families have Ayushyaman Bharat and

1(1.49%) families have Mahatma Phule scheme card.

• Cooking Fuel

(multiple	correct)	

Fuel type	Challah/Coal	LPG/Electric	
Families	68	51	
%	101.49	76.12	

Livestock

There are total of 101 livestock in Village. (Cow, Buffalo, Chicken, dog, etc)

In Village 9 (13.43%) families don't have single livestock.

Number of families who	As per wealth index in village there are
own following assets	9 (13.43%) (Low/Poorest)
Two-wheeler 41	11 (16.42%) (Second/Poor)
Television 39	13 (19.40%) (Middle/Medium)
Mobile 58	24 (35.82%) (Fourth/Richer)
Fridge 8	10 (14.93%) (Highest/Richest)
	Families.



AROGYA SWARAJ

People's Health in

Households with mobile phone: 12

People's Hand

Village Name: Sitatola (220) Total Families: 20

• Census 2024

Village Population			Under F	ive Child	
Total Male Female Sex-ratio		Total	Sex-ratio		
79	35	44	1257	4	333

Age group	0 to 5	5 to 14	15 to 45	45 to 60	Above 60
No. of individuals	4	8	49	14	4

- Population above 14(%): 67(84.81) Married (%) 34(50.75)
 Unmarried(%) 24(35.82)
- Family Planning Operations 7 (16.28%)
- Literacy rate (%): 79.73
 Literacy in Male (%): 84.38
 Literacy in Females (%): 76.19
- In Village 16(80.00%) family's main occupation is farming and 3(15.00%) families having no land or zero agricultural land.

Religion	Hindu	Muslim	Baudh	Other
Families	20	0	0	0
%	100.00	0.00	0.00	0.00

Total families own toilet: 8(40.00%)

Families who use toilet: 7(35.00%)

Education	Male	Female
1 to 4	3	4
5 to 7	5	4
8 to 10	8	17
11 to 12	8	5
Above 12	3	2
Illiterate	5	10
Total	32	42

Caste	
ST-NT: 20 (100.00%)	
SC: 0 (0.00%)	
OBC: 0 (0.00%)	
Other: 0 (0.00%)	

• 18(90.00%) households have electricity.

• Drinking		Well	Handpump	Тар	Reservoir/other
Water Source:	Households (multiple correct)	20	0	20	0
	%	100.00	0.00	100.00	0.00

- Families who use mosquito net (%): 4(20.00).
- Total mosquito nets in the village: 6
- In village total 54 Khat/Baaj are available and per family average is 3.
- Households who own Gotha/Cattle shed

Total	Inside	Outside
11	2	9

Ration Card	holders
Yellow 13	
Orange 4	
White 0	

12(60.00%) families have Ayushyaman Bharat and

0(0.00%) families have Mahatma Phule scheme card.

• Cooking Fuel

Fuel type	Challah/Coal	LPG/Electric	
Families	19	13	
%	95.00	65.00	

(multiple correct)

Livestock

There are total of 48 livestock in Village. (Cow, Buffalo, Chicken, dog, etc)

In Village 0 (0.00%) families don't have single livestock.

Number of families who	As per wealth index in village there are
own following assets	2 (10.00%) (Low/Poorest)
Two-wheeler 13	5 (25.00%) (Second/Poor)
Television 10	3 (15.00%) (Middle/Medium)
Mobile 19	7 (35.00%) (Fourth/Richer)
Fridge 2	3 (15.00%) (Highest/Richest)
	Families.



AROGYA SWARAJ

People's Health in

Households with mobile phone: 15

People's Hand

Village Name: Ghotevihir (221) Total Families: 20

• Census 2024

Village Population			Under Fi	ive Child	
Total Male Female Sex-ratio		Total	Sex-ratio		
84	36	48	1333	9	2000

Age group	0 to 5	5 to 14	15 to 45	45 to 60	Above 60
No. of individuals	9	13	41	16	5

- Population above 14(%): 62(73.81) Married (%) 36(58.06)
 Unmarried(%) 19(30.65)
- Family Planning Operations 12 (27.91%)
- <u>Literacy rate (%):</u> 81.08
 Literacy in Male (%): 84.85
 Literacy in Females (%): 78.05
- In Village 19(95.00%) family's main occupation is farming and 1(5.00%) families having no land or zero agricultural land.

Religion	Hindu	Muslim	Baudh	Other
Families	20	0	0	0
%	100.00	0.00	0.00	0.00

Total families own toilet: 3(15.00%)

Families who use toilet: 2(10.00%)

Education	Male	Female
1 to 4	9	8
5 to 7	6	4
8 to 10	6	9
11 to 12	5	10
Above 12	2	1
Illiterate	5	9
Total	33	41

Caste
ST-NT: 20 (100.00%)
SC: 0 (0.00%) OBC: 0 (0.00%)
OBC: 0 (0.00%)
Other: 0 (0.00%)

^{• 16(80.00%)} households have electricity.

Water Source:Households (multiple correct)200200%100.000.00100.000.00	• Drinking		Well	Handpump	Тар	Reservoir/other
	Water Source:		20	0	20	0
76 100.00 0.00 100.00 0.00		%	100.00	0.00	100.00	0.00

- Families who use mosquito net (%): 0(0.00).
- Total mosquito nets in the village: 0
- In village total 55 Khat/Baaj are available and per family average is 3.
- Households who own Gotha/Cattle shed

Total	Inside	Outside
13	3	10

Ration Card	holders
Yellow 4	
Orange 12	
White 0	

17(85.00%) families have Ayushyaman Bharat and

0(0.00%) families have Mahatma Phule scheme card.

• Cooking Fuel

Fuel type	Challah/Coal	LPG/Electric
Families	20	9
%	100.00	45.00

(multiple correct)

Livestock

There are total of 65 livestock in Village. (Cow, Buffalo, Chicken, dog, etc)

In Village 0 (0.00%) families don't have single livestock.

Number of families who	As per wealth index in village there are
own following assets	5 (25.00%) (Low/Poorest)
Two-wheeler 11	2 (10.00%) (Second/Poor)
Television 11	4 (20.00%) (Middle/Medium)
Mobile 17	7 (35.00%) (Fourth/Richer)
Fridge 1	2 (10.00%) (Highest/Richest)
	Families.



AROGYA SWARAJ

People's Health in

Village Name: Makkeypayli (222) Total Families: 16

People's Hand

Households with mobile phone: 16

• Census 2024

	Village	e Populatio	n	Under F	ive Child
Total	Male	Female	Sex-ratio	Total	Sex-ratio
97	46	51	1109	9	1250

Age group	0 to 5	5 to 14	15 to 45	45 to 60	Above 60
No. of individuals	9	18	52	11	7

- Population above 14(%): 70(72.16) Married (%) 43(61.43)
 Unmarried(%) 20(28.57)
- Family Planning Operations 6 (12.00%)
- Literacy rate (%): 85.23
 Literacy in Male (%): 90.48
 Literacy in Females (%): 80.43
- In Village 14(87.50%) family's main occupation is farming and 1(6.25%) families having no land or zero agricultural land.

Religion	Hindu	Muslim	Baudh	Other
Families	16	0	0	0
%	100.00	0.00	0.00	0.00

Total families own toilet: 0(0.00%)

Families who use toilet: 0(0.00%)

Education	Male	Female
1 to 4	9	9
5 to 7	6	5
8 to 10	15	13
11 to 12	3	6
Above 12	3	1
Illiterate	4	9
Total	42	46

Caste	
ST-NT: 16 (100.00%)	
SC: 0 (0.00%)	
OBC: 0 (0.00%)	
Other: 0 (0.00%)	

• 15(93.75%) households have electricity.

• Drinking		Well	Handpump	Тар	Reservoir/other
Water Source:	Households (multiple correct)	1	15	1	0
	%	6.25	93.75	6.25	0.00

- Families who use mosquito net (%): 15(93.75).
- Total mosquito nets in the village: 54
- In village total 68 Khat/Baaj are available and per family average is 4.
- Households who own Gotha/Cattle shed

Total	Inside	Outside
13	0	13

Ration Card	holders
Yellow 14	
Orange 2	
White 0	

2(12.50%) families have Ayushyaman Bharat and

0(0.00%) families have Mahatma Phule scheme card.

• Cooking Fuel

Fuel type	Challah/Coal	LPG/Electric
Families	16	6
%	100.00	37.50

(multiple correct)

Livestock

There are total of 61 livestock in Village. (Cow, Buffalo, Chicken, dog, etc)

In Village 0 (0.00%) families don't have single livestock.

Number of families who	As per wealth index in village there are
own following assets	2 (12.50%) (Low/Poorest)
Two-wheeler 11	5 (31.25%) (Second/Poor)
Television 5	3 (18.75%) (Middle/Medium)
Mobile 16	4 (25.00%) (Fourth/Richer)
Fridge 1	2 (12.50%) (Highest/Richest)
	Families.



AROGYA SWARAJ

People's Health in

People's Hand

Village Name: Chatgaon (223) Total Families: 218

• Census 2024

	Village	Under Fi	ive Child		
Total Male Female Sex-ratio		Total	Sex-ratio		
799	401	398	993	49	485

Age group	0 to 5	5 to 14	15 to 45	45 to 60	Above 60
No. of individuals	49	115	400	143	92

•	Population	above	14(%):	635(79.47)	Married	(%)	433(68.7	19)
		Unmar	ried(%)	135(21.26)			_	

- Family Planning Operations 169 (33.80%)
- <u>Literacy rate (%):</u> 87.58
 Literacy in Male (%): 92.92
 Literacy in Females (%): 82.46
- In Village 95(43.58%) family's main occupation is farming and 112(51.38%) families having no land or zero agricultural land.

Religion	Hindu	Muslim	Baudh	Other
Families	201	1	15	1
%	92.20	0.46	6.88	0.46

Total families own toilet: 173(79.36%)

Families who use toilet: 173(79.36%)

<u>Caste</u>				
ST-NT: 137 (62.84%)				
SC: 13 (5.96%)				
OBC: 42 (19.27%)				
Other: 26 (11.93%)				

• 215(98.62%) households have electricity.

•	Drinking		Well	Handpump	Тар	Reservoir/other
	Water Source:	Households (multiple correct)	23	18	188	0
		%	10.55	8.26	86.24	0.00

Households with mobile phone: 200

Education	Male	Female
1 to 4	46	49
5 to 7	41	43
8 to 10	80	86
11 to 12	96	86
Above 12	75	49
Illiterate	26	67
Total	367	382

- Families who use mosquito net (%): 148(67.89).
- Total mosquito nets in the village: 311
- In village total 620 Khat/Baaj are available and per family average is 3.
- Households who own Gotha/Cattle shed

Total	Inside	Outside
33	1	32

Ration Card	holders
Yellow 94	
Orange 84	
White 25	

129(59.17%) families have Ayushyaman Bharat and

0(0.00%) families have Mahatma Phule scheme card.

• Cooking Fuel

(multiple correct)

Fuel type	Challah/Coal	LPG/Electric
Families	65	196
%	29.82	89.91

Livestock

There are total of 204 livestock in Village. (Cow, Buffalo, Chicken, dog, etc)

In Village 102 (46.79%) families don't have single livestock.

Number of families who	As per wealth index in village there are
own following assets	3 (1.38%) (Low/Poorest)
Two-wheeler 121	17 (7.80%) (Second/Poor)
Television 153	15 (6.88%) (Middle/Medium)
Mobile 202	43 (19.72%) (Fourth/Richer)
Fridge 84	140 (64.22%) (Highest/Richest)
	Families.



Village Name: Bhali Tola (Chatgaon) (224) Total Families: 67

AROGYA SWARAJ

People's Health in

People's Hand

Households with mobile phone: 46

• Census 2024

Village Population			Under F	ive Child	
Total	Male	Female	Sex-ratio	Total	Sex-ratio
279	134	145	1082	21	2000

Age group	0 to 5	5 to 14	15 to 45	45 to 60	Above 60
No. of individuals	21	45	138	41	34

- Population above 14(%): 213(76.34) Married (%) 145(68.08)
 Unmarried(%) 43(20.19)
- Family Planning Operations 40 (23.53%)
- Literacy rate (%): 83.46
 Literacy in Male (%): 92.74
 Literacy in Females (%): 74.62
- In Village 40(59.70%) family's main occupation is farming and 27(40.30%) families having no land or zero agricultural land.

Religion	Hindu	Muslim	Baudh	Other
Families	67	0	0	0
%	100.00	0.00	0.00	0.00

Total families own toilet: 14(20.90%)

Families who use toilet: 14(20.90%)

0%)
23.88%)
(2.99%)

Total

• 66(98.51%) households have electricity.

•	Drinking		Well	Handpump	Тар	Reservoir/other
	Water Source:	Households (multiple correct)	31	0	43	0
		%	46.27	0.00	64.18	0.00

Education	Male	Female
1 to 4	22	17
5 to 7	13	10
8 to 10	39	31
11 to 12	30	32
Above 12	11	7
Illiterate	9	33

124

Caste

ST-NT: 49 (73.13%)

130

- Families who use mosquito net (%): 19(28.36).
- Total mosquito nets in the village: 41
- In village total 211 Khat/Baaj are available and per family average is 3.
- Households who own Gotha/Cattle shed

Total	Inside	Outside
24	13	11

Ration Card	holders
Yellow 40	
Orange 17	
White 1	

48(71.64%) families have Ayushyaman Bharat and

0(0.00%) families have Mahatma Phule scheme card.

• Cooking Fuel

(multiple correct)

Fuel type	Challah/Coal	LPG/Electric	
Families	56	27	
%	83.58	40.30	

Livestock

There are total of 95 livestock in Village. (Cow, Buffalo, Chicken, dog, etc)

In Village 13 (19.40%) families don't have single livestock.

Number of families who	As per wealth index in village there are		
own following assets	5 (7.46%) (Low/Poorest)		
Two-wheeler 28	17 (25.37%) (Second/Poor)		
Television 39	25 (37.31%) (Middle/Medium)		
Mobile 63	14 (20.90%) (Fourth/Richer)		
Fridge 5	6 (8.96%) (Highest/Richest)		
Ŭ	Families.		



AROGYA SWARAJ

People's Health in

People's Hand

Village Name: Katezhari (225) Total Families: 138

• Census 2024

	Village	e Populatio	Under F	ive Child	
Total	Male	Female	Sex-ratio	Total	Sex-ratio
542	278	264	950	33	737

Age group	0 to 5	5 to 14	15 to 45	45 to 60	Above 60
No. of individuals	33	74	262	99	74

•	Population	above	14(%):	435(80.26)	Married	(%)	303(69.66)
		Unmar	ried(%)	81(18.62)			

- Family Planning Operations 111 (31.36%) ٠
- Literacy rate (%): 82.05 Literacy in Male (%): 94.16 Literacy in Females (%): 69.60
- In Village 101(73.19%) family's main occupation is farming and 37(26.81%) families having no land or zero agricultural land.

Religion	Hindu	Muslim	Baudh	Other
Families	136	0	2	0
%	98.55	0.00	1.45	0.00

Total families own toilet: 80(57.97%)

Families who use toilet: 77(55.80%)

Caste			
ST-NT: 36 (26.09%)			
SC: 2 (1.45%)			
OBC: 67 (48.55%)			
Other: 33 (23.91%)			

• 129(93.48%) households have electricity.

Total

• Drinking		Well	Handpump	Тар	Reservoir/other
Water Source:	Households (multiple correct)	91	18	46	0
	%	65.94	13.04	33.33	0.00

Education	Male	Female
1 to 4	46	32
5 to 7	33	26
8 to 10	75	64
11 to 12	69	44
Above 12	19	8
Illiterate	15	76

257

250

ST-NT: 36 (26.09%)
SC: 2 (1.45%)
OBC: 67 (48.55%)
Other: 33 (23.91%)

mobile phone: 99

Households with

- Families who use mosquito net (%): 69(50.00).
- Total mosquito nets in the village: 145
- In village total 410 Khat/Baaj are available and per family average is 3.
- Households who own Gotha/Cattle shed

Total	Inside	Outside
47	41	6

Ration Card	holders
Yellow 84	
Orange 46	
White 2	

97(70.29%) families have Ayushyaman Bharat and

0(0.00%) families have Mahatma Phule scheme card.

• Cooking Fuel

Fuel type	Challah/Coal	LPG/Electric	
Families	134	109	
%	97.10	78.99	

(multiple correct)

Livestock

There are total of 187 livestock in Village. (Cow, Buffalo, Chicken, dog, etc)

In Village 41 (29.71%) families don't have single livestock.

Number of families who	As per wealth index in village there are
own following assets	10 (7.25%) (Low/Poorest)
Two-wheeler 60	10 (7.25%) (Second/Poor)
Television 85	22 (15.94%) (Middle/Medium)
Mobile 113	37 (26.81%) (Fourth/Richer)
Fridge 25	59 (42.75%) (Highest/Richest)
Ŭ	Families.



AROGYA SWARAJ

People's Health in

People's Hand

Village Name: Kudkawahi (226) Total Families: 69

• Census 2024

	Village	e Populatio	Under Fi	ive Child	
Total	Male	Female	Sex-ratio	Total	Sex-ratio
294	141	153	1085	23	1556

Age group	0 to 5	5 to 14	15 to 45	45 to 60	Above 60
No. of individuals	23	50	131	49	41

•	Population	above	14(%):	221(75.17)	Married	(%)	164(74.21))
		Unmar	ried(%)	38(17.19)				

- Family Planning Operations 52 (28.42%)
- <u>Literacy rate (%):</u> 74.81
 Literacy in Male (%): 83.97
 Literacy in Females (%): 66.19
- In Village 37(53.62%) family's main occupation is farming and 33(47.83%) families having no land or zero agricultural land.

Religion	Hindu	Muslim	Baudh	Other
Families	69	0	0	0
%	100.00	0.00	0.00	0.00

Total families own toilet: 7(10.14%)

Families who use toilet: 7(10.14%)

Education	Male	Female
1 to 4	19	19
5 to 7	22	9
8 to 10	38	33
11 to 12	24	23
Above 12	7	7
Illiterate	21	47
Total	131	139

Caste
ST-NT: 60 (86.96%)
SC: 0 (0.00%)
OBC: 6 (8.70%)
Other: 3 (4.35%)

• 66(95.65%) households have electricity.

•	Drinking		Well	Handpump	Тар	Reservoir/other
	Water Source:	Households (multiple correct)	14	0	55	0
		%	20.29	0.00	79.71	0.00
				1		

Households with mobile phone: 51

- Families who use mosquito net (%): 45(65.22).
- Total mosquito nets in the village: 103
- In village total 192 Khat/Baaj are available and per family average is 3.
- Households who own Gotha/Cattle shed

Total	Inside	Outside
23	12	11

Ration Card	holders
Yellow 43	
Orange 21	
White 0	

57(82.61%) families have Ayushyaman Bharat and

0(0.00%) families have Mahatma Phule scheme card.

• Cooking Fuel

Fuel type	Challah/Coal	LPG/Electric	
Families	55	28	
% 79.71		40.58	

(multiple correct)

Livestock

There are total of 81 livestock in Village. (Cow, Buffalo, Chicken, dog, etc)

In Village 23 (33.33%) families don't have single livestock.

Number of families who	As per wealth index in village there are
own following assets	17 (24.64%) (Low/Poorest)
Two-wheeler 33	13 (18.84%) (Second/Poor)
Television 37	18 (26.09%) (Middle/Medium)
Mobile 59	12 (17.39%) (Fourth/Richer)
Fridge 6	9 (13.04%) (Highest/Richest)
	Families.



AROGYA SWARAJ

People's Health in

People's Hand

Households with mobile phone: 6

Village Name: Kopaguda (227) Total Families: 9

• Census 2024

	Village	e Populatio	n	Under F	ive Child
Total	Male	Female	Sex-ratio	Total	Sex-ratio
39	22	17	773	1	0

Age group	0 to 5	5 to 14	15 to 45	45 to 60	Above 60
No. of individuals	1	12	18	4	4

- Population above 14(%): 26(66.67) Married (%) 14(53.85)
 Unmarried(%) 8(30.77)
- Family Planning Operations 4 (22.22%)
- <u>Literacy rate (%):</u> 73.68
 Literacy in Male (%): 76.19
 Literacy in Females (%): 70.59
- In Village 8(88.89%) family's main occupation is farming and 1(11.11%) families having no land or zero agricultural land.

Religion	Hindu	Muslim	Baudh	Other
Families	9	0	0	0
%	100.00	0.00	0.00	0.00

Total families own toilet: 3(33.33%)

Families who use toilet: 0(0.00%)

Education	Male	Female	
1 to 4	6	3	
5 to 7	4	2	
8 to 10	5	5	
11 to 12	1	1	
Above 12	0	1	
Illiterate	5	5	
Total	21	17	


Caste
ST-NT: 9 (100.00%)
SC: 0 (0.00%) OBC: 0 (0.00%)
OBC: 0 (0.00%)
Other: 0 (0.00%)

• 7(77.78%) households have electricity.

Water Source: Households (multiple correct) 5 1 9 0	• Drinking		Well	Handpump	Тар	Reservoir/other
	Water Source:		5	1	9	0
% 55.56 11.11 100.00 0.00		%	55.56	11.11	100.00	0.00

- Families who use mosquito net (%): 1(11.11).
- Total mosquito nets in the village: 2
- In village total 28 Khat/Baaj are available and per family average is 3.
- Households who own Gotha/Cattle shed

Total	Inside	Outside
5	0	5



5(55.56%) families have Ayushyaman Bharat and

1(11.11%) families have Mahatma Phule scheme card.

• Cooking Fuel

Fuel type	Challah/Coal	LPG/Electric	
Families	9	2	
%	100.00	22.22	

Livestock

There are total of 26 livestock in Village. (Cow, Buffalo, Chicken, dog, etc)

In Village 2 (22.22%) families don't have single livestock.

Number of families who	As per wealth index in village there are
own following assets	3 (33.33%) (Low/Poorest)
Two-wheeler 6	2 (22.22%) (Second/Poor)
Television 0	2 (22.22%) (Middle/Medium)
Mobile 6	2 (22.22%) (Fourth/Richer)
Fridge 0	0 (0.00%) (Highest/Richest)
	Families.



AROGYA SWARAJ

People's Health in

People's Hand

Village Name: Pendhri (228) Total Families: 243

• Census 2024

	Village	e Populatio	n	Under F	ive Child
Total	Male	Female	Sex-ratio	Total	Sex-ratio
950	487	463	951	66	1276

Age group	0 to 5	5 to 14	15 to 45	45 to 60	Above 60
No. of individuals	66	104	491	173	116

•	Population	above	14(%):	780(82.11)	Married	(%)	506(64.87	7)
		Unmar	ried(%)	200(25.64)				

- Family Planning Operations 177 (30.52%)
- Literacy rate (%): 83.94
 Literacy in Male (%): 91.27
 Literacy in Females (%): 76.06
- In Village 131(53.91%) family's main occupation is farming and 110(45.27%) families having no land or zero agricultural land.

Religion	Hindu	Muslim	Baudh	Other
Families	230	0	6	7
%	94.65	0.00	2.47	2.88

Total families own toilet: 155(63.79%)

Families who use toilet: 150(61.73%)

Caste						
ST-NT: 94 (38.68%)						
SC:	20 (8.23%)					
OBC:	109 (44.86%)					
Other:	20 (8.23%)					
	ST-NT: SC: 2 OBC: Other:					

• 232(95.47%) households have electricity.

•	Drinking		Well	Handpump	Тар	Reservoir/other
	Water Source:	Households (multiple correct)	205	34	7	0
		%	84.36	13.99	2.88	0.00

Households with mobile phone: 171

Education	Male	Female
1 to 4	68	46
5 to 7	59	56
8 to 10	105	105
11 to 12	115	70
Above 12	71	47
Illiterate	40	102
Total	458	426

- Families who use mosquito net (%): 166(68.31).
- Total mosquito nets in the village: 373
- In village total 606 Khat/Baaj are available and per family average is 3.
- Households who own Gotha/Cattle shed

Total	Inside	Outside
29	1	28

Ration Card	holders
Yellow 70	
Orange 80	
White 0	

145(59.67%) families have Ayushyaman Bharat and

0(0.00%) families have Mahatma Phule scheme card.

• Cooking Fuel

Fuel type Challah/Coal		LPG/Electric
Families	166	139
%	68.31	57.20

(multiple correct)

Livestock

There are total of 105 livestock in Village. (Cow, Buffalo, Chicken, dog, etc)

In Village 174 (71.60%) families don't have single livestock.

Number of families who	As per wealth index in village there are
own following assets	35 (14.40%) (Low/Poorest)
Two-wheeler 120	25 (10.29%) (Second/Poor)
Television 146	53 (21.81%) (Middle/Medium)
Mobile 206	56 (23.05%) (Fourth/Richer)
Fridge 45	74 (30.45%) (Highest/Richest)
	Families.



AROGYA SWARAJ

People's Health in

People's Hand

Households with mobile phone: 9

Village Name: Jambhalizhora (229) Total Families: 10

• Census 2024

Village Population				Under F	ive Child
Total	Total Male Female Sex-ratio		Total	Sex-ratio	
45	23	22	957	1	0

Age group	0 to 5	5 to 14	15 to 45	45 to 60	Above 60
No. of individuals	1	6	26	6	6

- Population above 14(%): 38(84.44) Married (%) 20(52.63)
 Unmarried(%) 15(39.47)
- Family Planning Operations 5 (21.74%)
- <u>Literacy rate (%):</u> 70.45
 Literacy in Male (%): 78.26
 Literacy in Females (%): 61.90
- In Village 9(90.00%) family's main occupation is farming and 2(20.00%) families having no land or zero agricultural land.

Religion	Hindu	Muslim	Baudh	Other
Families	9	0	0	1
%	90.00	0.00	0.00	10.00

Total families own toilet: 1(10.00%)

Families who use toilet: 1(10.00%)

Education	Male	Female
1 to 4	2	2
5 to 7	3	2
8 to 10	8	7
11 to 12	4	2
Above 12	1	0
Illiterate	5	8
Total	23	21

Caste
ST-NT: 5 (50.00%)
SC: 0 (0.00%)
OBC: 5 (50.00%)
Other: 0 (0.00%)

• 9(90.00%) households have electricity.

•	Drinking		Well	Handpump	Тар	Reservoir/other
	Water Source:	Households (multiple correct)	0	0	10	0
		%	0.00	0.00	100.00	0.00

- Families who use mosquito net (%): 5(50.00).
- Total mosquito nets in the village: 10
- In village total 27 Khat/Baaj are available and per family average is 3.
- Households who own Gotha/Cattle shed

Total	Inside	Outside
8	3	5

Ration Card	holders
Yellow 7	
Orange 2	
White 0	

2(20.00%) families have Ayushyaman Bharat and

0(0.00%) families have Mahatma Phule scheme card.

• Cooking Fuel

Fuel type Challah/Coal		LPG/Electric
Families	10	0
%	100.00	0.00

(multiple correct)

Livestock

There are total of 35 livestock in Village. (Cow, Buffalo, Chicken, dog, etc)

In Village 0 (0.00%) families don't have single livestock.

Number of families who	As per wealth index in village there are
own following assets	3 (30.00%) (Low/Poorest)
Two-wheeler 8	1 (10.00%) (Second/Poor)
Television 4	3 (30.00%) (Middle/Medium)
Mobile 10	2 (20.00%) (Fourth/Richer)
Fridge 0	1 (10.00%) (Highest/Richest)
	Families.



AROGYA SWARAJ

People's Health in

People's Hand

Households with mobile phone: 28

Village Name: Yengaon (230) Total Families: 38

• Census 2024

Village Population			Under F	ive Child	
Total	Male	Female	Sex-ratio	Total	Sex-ratio
165	81	84	1037	15	500

Age group	0 to 5	5 to 14	15 to 45	45 to 60	Above 60
No. of individuals	15	38	74	20	18

- Population above 14(%): 113(67.88) Married (%) 73(65.18)
 Unmarried(%) 23(20.54)
- Family Planning Operations 25 (28.09%)
- <u>Literacy rate (%):</u> 74.83
 Literacy in Male (%): 78.57
 Literacy in Females (%): 71.43
- In Village 37(97.37%) family's main occupation is farming and 1(2.63%) families having no land or zero agricultural land.

Religion	Hindu	Muslim	Baudh	Other
Families	38	0	0	0
%	100.00	0.00	0.00	0.00

Total families own toilet: 3(7.89%)

Families who use toilet: 1(2.63%)

Education	Male	Female
1 to 4	16	17
5 to 7	10	15
8 to 10	19	17
11 to 12	8	5
Above 12	2	1
Illiterate	15	22
Total	70	77

Caste	
ST-NT: 38 (100.00%)	
SC: 0 (0.00%)	
OBC: 0 (0.00%)	
Other: 0 (0.00%)	

• 30(78.95%) households have electricity.

Water Source:Households (multiple correct)38000%100.000.000.000.00	• Drinking		Well	Handpump	Тар	Reservoir/other
% 100.00 0.00 0.00 0.00	Water Source:		38	0	0	0
		%	100.00	0.00	0.00	0.00

- Families who use mosquito net (%): 5(13.16).
- Total mosquito nets in the village: 15
- In village total 93 Khat/Baaj are available and per family average is 2.
- Households who own Gotha/Cattle shed

Total	Inside	Outside
12	4	8

Ration Card	holders
Yellow 13	
Orange 16	
White 0	

26(68.42%) families have Ayushyaman Bharat and

0(0.00%) families have Mahatma Phule scheme card.

• Cooking Fuel

(multiple	correct)

Fuel type	Challah/Coal	LPG/Electric	
Families	38	0	
%	100.00	0.00	

Livestock

There are total of 81 livestock in Village. (Cow, Buffalo, Chicken, dog, etc)

In Village 7 (18.42%) families don't have single livestock.

Number of families who	As per wealth index in village there are
own following assets	17 (44.74%) (Low/Poorest)
Two-wheeler 19	16 (42.11%) (Second/Poor)
Television 1	4 (10.53%) (Middle/Medium)
Mobile 28	1 (2.63%) (Fourth/Richer)
Fridge 0	0 (0.00%) (Highest/Richest)
	Families.



AROGYA SWARAJ

People's Health in

People's Hand

Village Name: Chimrikal (231) Total Families: 36

• Census 2024

	Village	Under F	ive Child		
Total	Male	Female	Sex-ratio	Total	Sex-ratio
190	98	92	939	20	818

Age group	0 to 5	5 to 14	15 to 45	45 to 60	Above 60
No. of individuals	20	43	89	27	11

•	Population	above	14(%):	127(66.84)	Married	(%)	79(62.	20)
		Unmai	ried(%)	34(26.77)				

- Family Planning Operations 7 (7.53%)
- Literacy rate (%): 75.60
 Literacy in Male (%): 87.06
 Literacy in Females (%): 63.86
- In Village 34(94.44%) family's main occupation is farming and 2(5.56%) families having no land or zero agricultural land.

Religion	Hindu	Muslim	Baudh	Other
Families	35	0	0	1
%	97.22	0.00	0.00	2.78

Total families own toilet: 16(44.44%)

Families who use toilet: 8(22.22%)

<u>Caste</u>
ST-NT: 35 (97.22%)
SC: 0 (0.00%)
OBC: 1 (2.78%)
Other: 0 (0.00%)

• 30(83.33%) households have electricity.

•	Drinking		Well	Handpump	Тар	Reservoir/other
	Water Source:	Households (multiple correct)	1	29	30	0
		%	2.78	80.56	83.33	0.00

Households with mobile phone: 28

Education	Male	Female
1 to 4	20	14
5 to 7	21	16
8 to 10	19	16
11 to 12	10	6
Above 12	1	1
Illiterate	11	30
Total	85	83

- Families who use mosquito net (%): 33(91.67).
- Total mosquito nets in the village: 101
- In village total 111 Khat/Baaj are available and per family average is 3.
- Households who own Gotha/Cattle shed

Total	Inside	Outside
25	0	25

Ration Card	holders
Yellow 17	
Orange 18	
White 0	

29(80.56%) families have Ayushyaman Bharat and

0(0.00%) families have Mahatma Phule scheme card.

• Cooking Fuel

Fuel type	Challah/Coal	LPG/Electric
Families	36	1
%	100.00	2.78

(multiple correct)

Livestock

There are total of 126 livestock in Village. (Cow, Buffalo, Chicken, dog, etc)

In Village 2 (5.56%) families don't have single livestock.

Number of families who	As per wealth index in village there are
own following assets	17 (47.22%) (Low/Poorest)
Two-wheeler 17	7 (19.44%) (Second/Poor)
Television 5	5 (13.89%) (Middle/Medium)
Mobile 30	4 (11.11%) (Fourth/Richer)
Fridge 0	3 (8.33%) (Highest/Richest)
	Families.



AROGYA SWARAJ

People's Health in

People's Hand

Village Name: Rengagaon (232) Total Families: 23

• Census 2024

	Village	e Populatio	n	Under F	ive Child
Total	Male	Female	Sex-ratio	Total	Sex-ratio
104	55	49	891	7	1333

Age group	0 to 5	5 to 14	15 to 45	45 to 60	Above 60
No. of individuals	7	21	51	17	8

- Population above 14(%): 76(73.08) Married (%) 46(60.53) ٠ Unmarried(%) 22(28.95)
- Family Planning Operations 10 (18.52%) ٠
- Literacy rate (%): 77.08 Literacy in Male (%): 82.69 Literacy in Females (%): 70.45
- In Village 10(43.48%) family's main occupation is farming and 14(60.87%) families having no land or zero agricultural land.

Religion	Hindu	Muslim	Baudh	Other
Families	23	0	0	0
%	100.00	0.00	0.00	0.00

Total families own toilet: 14(60.87%)

Families who use toilet: 14(60.87%)

<u>Caste</u>					
ST-NT: 8 (34.78%)					
SC: 0 (0.00%)					
OBC: 15 (65.22%)					
Other: 0 (0.00%)					

• 16(69.57%) households have electricity.

Water Source:Households (multiple correct)21230	Well Handpump Tap Re			Drinking	Well
(Water Source:	2
% 8.70 4.35 100.00 0.00	8.70 4.35 100.00	0	%		8.70

Households with mobile phone: 20

Education	Male	Female
1 to 4	11	8
5 to 7	6	4
8 to 10	16	13
11 to 12	8	5
Above 12	2	1
Illiterate	9	13
Total	52	44

- Families who use mosquito net (%): 21(91.30).
- Total mosquito nets in the village: 57
- In village total 61 Khat/Baaj are available and per family average is 3.
- Households who own Gotha/Cattle shed

Total	Inside	Outside
7	0	7

Ration Card	holders
Yellow 18	
Orange 2	
White 0	

10(43.48%) families have Ayushyaman Bharat and

0(0.00%) families have Mahatma Phule scheme card.

• Cooking Fuel

Fuel type	Challah/Coal	LPG/Electric	
Families	22	5	
%	95.65	21.74	

(multiple correct)

Livestock

There are total of 47 livestock in Village. (Cow, Buffalo, Chicken, dog, etc)

In Village 5 (21.74%) families don't have single livestock.

Number of families who	As per wealth index in village there are
own following assets	7 (30.43%) (Low/Poorest)
Two-wheeler 12	6 (26.09%) (Second/Poor)
Television 8	3 (13.04%) (Middle/Medium)
Mobile 17	6 (26.09%) (Fourth/Richer)
Fridge 2	1 (4.35%) (Highest/Richest)
	Families.



AROGYA SWARAJ

People's Health in

People's Hand

Households with mobile phone:

12166

Village Name: Total () Total Families: 17112

• Census 2024

Village Population			Under Fi	ive Child	
Total	Male	Female	Sex-ratio	Total	Sex-ratio
78307	39392	38915	988	5743	

Age group	0 to 5	5 to 14	15 to 45	45 to 60	Above 60
No. of individuals	5743	12197	39503	12134	

Population above 14(%): 60367(77.09) Married (%) 37646(62.36) Unmarried(%) 16938(28.06)

- Family Planning Operations 10764 (24.79%)
- Literacy rate (%): 77.18
 Literacy in Male (%): 85.18
 Literacy in Females (%): 69.09
- In Village 13644(79.73%) family's main occupation is farming and 3484(20.36%) families having no land or zero agricultural land.

Education	Male	Female
1 to 4	6756	5179
5 to 7	4888	4373
8 to 10	9796	8090
11 to 12	6631	4999
Above 12	2846	2151
Illiterate	5389	11105
Total	36362	35930

Religion	Hindu	Muslim	Baudh	Other
Families	16239	90	684	99
%	94.90	0.53	4.00	0.58

Total families own toilet: 8982(52.49%)

Families who use toilet: 7521(43.95%)

<u>Caste</u>				
ST-NT: 13180 (77.02%)				
SC: 792 (4.63%)				
OBC: 2725 (15.92%)				
Other: 415 (2.43%)				

• 14382(84.05%) households have electricity.

			\ A / - 11			T	D	
 Drinking 			Well	H	andpump	Тар	Reservoi	r/other
Water Source:	Househ (multiple c		6950		3523	9525	56	
	%		40.61		20.59	55.66	0.3	3
 Families who 		L				1		
use mosquito n	use mosquito net (%) : 9443(55.18).							
• Total mosquito	nets in th	ie villa	ge: 225	86				
]	• In v	village to	otal S	52850 Kha	at/Baaj are	available	and
Ration Card he Yellow 10172	olders	per fa	amily av	erage	ə is 3.			
Orange 4795 White 150		• Hou	useholds	5	Total	Inside	Outside	who
Wille 150		own			9276	1362	7914	
Gotha/Cattle sh	ed							
 Government schemes beneficiaries: 10187(59.53%) families have Ayushyaman Bharat and 39(0.23%) families have Mahatma Phule scheme card. 								
 Cooking Fuel 		Fuel	type	Chall	ah/Coal	LPG/Ele	ectric	
(multiple correct)		Fan	nilies	1	5258	6827		
(%	8	9.17	39.90		
• Livestock								
There are tota	l of 39860) livest	ock in V	/illage	e. (Cow, Buf	falo, Chicken,	dog, etc)	
In Village 3019	9 (17.64%)) famili	ies don'i	: hav	e single li	vestock.		
]

Number of families who	As per wealth index in village there are
own following assets	3672 (21.46%) (Low/Poorest)
Two-wheeler 8016	3345 (19.55%) (Second/Poor)
Television 6324	3352 (19.59%) (Middle/Medium)
Mobile 14278	3412 (19.94%) (Fourth/Richer)
Fridge 1380	3331 (19.47%) (Highest/Richest)
	Families.